# ENVIRONMENTAL & SOCIAL POLICY & PROCEDURES FRAMEWORK (ESPPF)





Department of Power, Nagaland (DPN)

DPN/Final ESPPF/2015 June, 2015

# **Table of Contents**

Execut	ive Summary	i-xxxix
1. Proje	ect Context	1
1.1	State Specific Details – Nagaland	2
2. Envi	ironment and Social Context – Nagaland	4
2.1	Approach/ Methodology	6
2.2	Consultation/ Participation	6
2.3	Structure of the Report	6
3. Naga	aland- An overview	8
3.1	History	8
3.2	Governance and Administration	9
3.3	Demographic Profile	9
3.4	Land, Agriculture and Forests	11
3.5	Protected Areas & Wetlands	14
3.6	Economy	15
3.7	Power Scenario	15
3.8	Road Ahead	16
4. Stak	eholder Analysis	18
5. Issue	es, Impacts & Management Measures - Social	21
5.1	Impacts - Social	21
5.2	Management Framework - Social	22
5.3	Principles	22
5.4	Definitions	22
5.5	Legal and Regulatory Framework	29
5.6	Mitigation Measures	31
6. Issue	es, Impacts and Management Measures - Environment	44
6.1	Environmental issues	44
6.2	Principles	46
6.3	Definitions	46
6.4	Legal and Regulatory Framework	48
6.5	Assessment of Environment Impact	
6.6	Management Framework	

7. Integ	gration of Environment and Social Management Measures into Overall Project Cycle	55
7.1	Project Cycle	55
7.2	Project Conceptualization	62
7.3	Project Planning	63
7.4	Project Approval	65
7.5	Detailed Design & Tendering	70
7.6	Project Implementation	70
7.7	Operation and Maintenance (O&M)	72
7.8	Review	72
7.9	Risk Management Framework	77
8. Imp	lementation Arrangements	79
8.1	Administrative Arrangement for Project Implementation	79
8.2	Review of Project Implementation Progress:	79
8.3	Implementation Arrangement for Environment & Social Management by DPN	80
9. Trai	ning & Capacity Building	87
10. Gr	ievance Redressal Mechanism (GRM)	91
11. Mo	onitoring & Evaluation	93
12. Bu	ıdget	96
13. St	akeholder Consultation	96
	List of Tables	
Table 2	2: Summary of subprojects in Tranche- I under NERPSIP	vi
Table :	3: Compensation and R&R Entitlement Framework for Land Acquisition	xii
Table 4	4: Social Management Measures	xv
Table	6: DPN's Risk Responsibility Framework	xxii
Table-	1.1: Summary of subprojects in Tranche- I under NERPSIP	3
Table :	3.1: Administrative Setup in Nagaland	9
Table :	3.2: Demographic Profile	10
Table :	3-3: District Wise Forest Covers	12
Table :	3.4: PROTECTED areas in Nagaland	14
Table :	3.5: Important Bird Area in Nagaland	14
Table 4	4.1: Key Stakeholders and their expectations/issues	18

Table 5.1: Management Measures to address potential Social issues	27
Table 5-2: Legal and Regulatory Provisions - Social	29
Table 6-1: RoW Clearance between Conductors and Trees	45
Table 6-2: Legal and Regulatory Provisions – Environment	48
Table 6-3: Potential Environmental Issues and its Management Measures	52
7. Integration of Environment and Social Management Measures into Overall Project Cycle	55
Table 7-1: Environmental and Social Assessment & Management Process of a Typical T & D Project	t74
Table 7-2: DPN's Risk Responsibility Framework	78
Table 8-1: Responsibility Allocation Framework for the E & S Assessment & Management Process	s84
Table 9-1: DPN's Skill Requirement	88
Table 9-2: Staff Development Programme	90
Table 11.1: Monitoring Indicator	93
List of Figures	
Figure 1-1: Power Map of Nagaland	4
Figure 3-1: Forest Cover of Nagaland	13
Figure 5-1: Activity Chart RFCTLARRA, 2013.	40
Figure 6-1: Approval Process of Forest Clearance	51
Figure 7-1: Project Cycle Of A Typical Transmission/Distribution Project	56
Figure 7-2: Environmental and Social Management Procedure	61
Figure 8-1: Implementation Arrangement for Environment and Social Management by DPN	83
Figure 10.1: Flow Chart showing Grievance Redressal Mechanism	93

# **List of Annexures**

Annexure No.	Title
1	Comprehensive Details of Nagaland
2	Nagaland Investment Plan under NERPSIP (GoI & World Bank Funding)
3	Social Management Framework (SMF)
4	Salient Features of the Right to fair compensation and Transparency in Land Acquisition, Resettlement and Rehabilitation Act, 2013 (RFCTLARRA, 2013)
5	Salient Features of the Electricity Act, 2003
6	Tree/Crop/Tower Footing Compensation Process (other than Forest Land Compensation)
6a	Typical Plan of Transmission Line Tower Footings
7	Health and Safety Checklists
8	Regulations for measures relating to Safety and Electric Supply
9	Right of Way/Width (RoW) in Forest: 132 kV S/C Line during construction
10	Forest Clearance Process
10a	Online Submission and Monitoring of Forests Clearances Proposals (OSMFCP)
11	Environment Impact Assessment Notification, 2006
12	Form –8 for Disposal of Batteries
13	Hazardous Waste(Management, Handling & Trans-boundary Movement) Rule, 2008 notification dated 24th Sept.' 2008
14	Form-2 for Maintaining Records of E-Waste Handled / Generated
15	Pro-forma for Environment and Social details for Transmission Line and Sub-Stations
16	Format for details of Sites identified for Substations
17	Sample ToR for Bio-diversity Assessment
18	Safety Plan
19	Checklist for Inspection of Transmission Lines and Substation
20	Contents of Initial Environment Assessment Report (IEAR)
21	Contents of Compensation Plan for Temporary Damages (CPTD)
22	Contents of Final Environment Assessment Report (FEAR)
23	DPN's Public Consultation Process

# **Lists of Abbreviation**

ADB	:	Asian Development Bank
BoD	:	Board of Directors
CA	:	Compensatory Afforestation
CBD	:	Convention on Biological Diversity
CEA	:	Central Electricity Authority
CF	:	Conservator of Forests
CKM	:	Circuit Kilometers
СРСВ	:	Central Pollution Control Board
CPTD	:	Compensation Plan for Temporary Damages
CSGS	:	Central Sector Generation Scheme
DFO	:	Divisional Forest Officer
DL	:	Distribution Line
DPN	:	Department of Power, Nagaland
DPR	:	Detail Project Report
EA	:	Environmental Assessment
EAMP	:	Environment Assessment Management Plan
E & F	:	Environment & Forests
E&S	:	Environmental and Social
EMF	:	Electro Magnetic Fields
EPA	:	Environment Protection Act
ESMP	:	Environmental and Social Management Plan
ESMU	:	Environmental and Social Management Unit
ESPPF	:	Environmental and Social Policy Procedures Framework
FEAR	:	Final Environmental Assessment Report
GDP	:	Gross Domestic Product
GHG	:	Green House Gas
GoN	:	Government of Nagaland
GRC	:	Grievance Redressal Committee
НТ	:	High Tension
IEAR	:	Initial Environmental Assessment Report
kV	:	Kilo-volt

kWh	:	Kilo-watt hour	
LT	:	Low Tension	
MDONER	:	Ministry of Development of North Eastern Region	
MoEF	:	Ministry of Environment & Forests	
MU	:	Million Units	
MVA	:	Million Volt Amperes	
MW	:	Mega Watts	
NBWL	:	National Board for Wildlife	
NE	:	North East	
NEC	:	North Eastern Council	
NO	:	Nodal Officer	
NOC	:	No Objection Certificate	
NPV	:	Net Present Value	
NSDP	:	Net State Domestic Product	
OP	:	Operational Policy	
O & M	:	Operation & Maintenance	
PCB	:	Polychlorinated Biphenyl	
PGCIL	:	Power Grid Corporation of India Limited	
PCCF	:	Principal Chief Conservator of Forests	
PMU	:	Project Management Unit	
RFCTLARRA	:	The Right to Fair Compensation and Transparency in Land Acquisition Rehabilitation and Resettlement Act, 2013	
R & R	:	Rehabilitation & Resettlement	
RoW	:	Right of Way	
SIA	:	Social Impact Assessment	
SF <sub>6</sub>	:	Sulfur Hexafluoride	
SIMP	:	Social Impact Assessment and Management Plan	
SMF	:	Social Management Framework	
SPCB	:	State Pollution Control Board	
T&D	:	Transmission and Distribution	
TL	:	Transmission Line	
WB	:	World Bank	

## **Executive Summary**

- India's North East Region (NER) stretches across the eastern foothills of the Himalayan mountain range and is comprised of seven states including Assam, Manipur, Meghalaya, Mizoram, Nagaland, and Tripura. Geographically the region is connected to the other parts of the country through a small "chicken neck" corridor in the State of West Bengal. With a total population of 45.6 million (2011 census), the sparsely populated NER accounts for about 3.7 percent of India's total population and covers 7.9 percent of India's total geographical area. The vast majority of the region's population lives in rural areas, accounting for 82 percent of the total population as against compared to the national average of 69 percent (2011). A large part of the NER is hilly and, recognized as one of the globe's biodiversity hotspots. Forests cover over 2/3rd of the area, twice exceeding the policy target of 33%. This sparsely populated region is characterized by extraordinary ethnic, cultural, religious and linguistic diversity, with more than 160 Scheduled Tribes (out of 630 in the country) comprising over 400 distinct sub tribal groups, and a large and diverse non-tribal population as well.
- 2 Regional Power Transmission and Distribution. The North Eastern Region (NER) in India is endowed with rich energy resources but faces significant bottlenecks in electricity access and availability levels. The per capita power consumption in NER is one-third of the national average. The region has a shortfall of about 500 MW installed capacity against peak demand of about 1950 MW. No significant generation capacity has been added in the recent past. Therefore, inadequate power supply continues a critical constraint to sustainable growth and economic development in the NER. Some states are generally not able to draw even their allocated share of power from the Central Generating Stations (CGS) through the grid due to poor/ inadequate intra/ interstate transmission and distribution network and no capacity addition towards transmission/distribution power system not done due to fund constraints. The transmission and distribution (T&D) losses are also drastically high (up to 50%) across most of the States as a large number of remote hilly areas are connected through long low tension lines, resulting in low voltages and poor quality of power at consumer end. While generation capacity addition of about 4000 MW program over present installed capacity is already underway, adequate transmission and distribution infrastructure to transmit and distribute this power to consumers within the North-Eastern States is the need of the day.

#### **Project Context**

In order to create/ augment proper infrastructure of T&D in NER. Government of India (GoI) has formulated a "Composite scheme for transmission and distribution (T&D) in NER" capable of

delivering adequate power to most consumers with reliability, aiming to improve the inter-state and intra-state transmission and sub-transmission infrastructure and reduce system losses in all the NER states. The Govt. of India (GoI) has approached the World Bank to provide US\$ 1500 million of IBRD funding support to portion of the scheme "NER Power System Improvement Project (NERPSIP)" in three investment tranches each being US\$ 500 million for strengthening, augmentation of the intra-state and interstate transmission and distribution schemes (33kV & above) and undertake capacity building initiatives across six NER States of Assam, Manipur, Mizoram, Meghalaya, Tripura and Nagaland for World Bank & GoI funding. Ministry of Power (MoP), GoI has appointed POWERGRID, as the Implementing Agency (IA) to the six North East States for the Project. However, the ownership of the assets shall be with the respective State Governments/ State Utilities, which upon progressive commissioning shall be handed over to them for taking care of Operation and Maintenance of Assets at their own cost.

- The project's first investment tranche would be implemented over a seven year period (2014-2021) and has two major components, namely:
  - a) Priority investments for strengthening of intra-state transmission and distribution systems;
  - b) Technical Assistance for Institutional Strengthening and Capacity Building of power utilities and departments.
- 5 Nagaland: In the above background, Nagaland state, one of the states in NER, is contemplating major expansion and augmentation of its transmission & distribution network in near future by implementing projects with the help/grant from GoI and other Multilateral Funding Agencies like the World Bank. Given the unique socio-economic, cultural and environmental resources, Department of Power (DPN), Nagaland, is committed to manage them highly sustainably. The main aim and objective of the Department is to supply quality power to all categories of consumers both in Urban and rural areas by constructing Transmission and distribution lines, substations etc. Other function includes maintenance of Transmission and Distribution lines to minimize power supply interruptions and finally the revenue collection. To meet these objectives in a sustainable manner, plans have been made by Department of Power (DPN) to prepare an Environment and Social Policy and Procedures Framework (ESPPF) to serve as a guiding instrument. DPN assimilates environmental and social management procedures into its corporate functioning and also layout management procedures and protocol to address them. It outlines DPN's commitment to deal with environmental and social issues relating to its transmission & distribution projects with a framework for identification, assessment and management of environmental and

social concerns at both organizational as well as project levels. For this, POWERGRID, with proven credentials in management of environmental and social issues of large number of power transmission projects both within and outside the country has been mandated to prepare an ESPPF for DPN. Thus, it enables DPN:

- To establish clear procedures and methodologies for the environmental and social screening, planning, review, approval and implementation of subprojects to be financed under the Project;
- To specify appropriate roles and responsibilities, and outline the necessary reporting procedures, for managing and monitoring environmental and social concerns related to subprojects;
- To determine the training, capacity building and technical assistance needed to successfully implement the provisions of the ESPPF;
- To ensure adequate financial provisions to meet the management measures to be undertaken to mitigate the impacts.
- 6 DPN considers that the ESPPF is a dynamic and living document, which shall be further upgraded in light of the experiences gained from field implementation and other relevant factors while mainstreaming the environmental and social concerns in its corporate functioning.

#### DPN'S ENVIRONMENT & SOCIAL POLICY STATEMENT

DPN is fully aware of the rich natural resource and religious, social practice and customary laws and procedures of Nagaland and aspires to fulfill its commitments towards sustainable development through early identification, assessment and avoidance of the environmental and social and cultural issues at both planning and implementation and operational phases. It is also committed to comply with all statutes, customary laws, religious and social practice by following a principle of avoidance, minimization and mitigation of residual issues with complete transparency and due social responsibility.

- 7 The key principles of DPN's Environmental and Social Policy are:
  - Avoidance of environmentally and socially sensitive areas while planning project activities;
  - Minimization of impacts when project activities occur in environmentally and socially sensitive areas;
  - Mitigation of any unavoidable negative impacts arising out of its projects.

#### Methodology & Approach

8 The ESPPF has been prepared following a region/ state specific environmental and social assessments which involved generating information through both primary and secondary sources

including consultations and library research. The methodology adopted to identify the potential environment and social impacts is based on experience gained from implementation of similar projects and baseline assessments of work activities anticipated in this proposed project. The methodology takes in to account wide range of receptors:

- Physical & chemical environment (e.g. water, soil, etc.);
- Biological environment (forest, animals, birds, etc.); and
- Communities, social groups and individuals (loss of land, loss of agricultural production, tribal, vulnerable groups (women and backward classes), socio-economic condition, health and safety risks).
- 9 The basic approach broadly involved following:
  - Review of environment & social baseline information from secondary sources;
  - Review of existing national & state specific legislations and policy and guidelines of multilateral agencies;
  - Review of project related documents; and
  - Stakeholders' consultations.

#### **Consultation/ Participation**

Consultations with key stakeholders including local, state, regional, central government entities and key ministries at the state level and central level as well as with World Bank officials were undertaken to know views and concerns about environmental and social issues/ concerns of the project. This activity ensured appropriate participation and gathering views from the environment and social perspective of all the stakeholders' which is integrated in this ESPPF to be adopted during different stages of the project implementation.

#### Nagaland at a Glance

Geography and Governance: The State of Nagaland lies between latitudes of 25<sup>o</sup>6' N and 27<sup>o</sup>4' N and the longitudes of 93<sup>o</sup>20' E and 95<sup>o</sup>15' E and has geographic area of 16,579 sq. km. It is bounded by Assam in the West, Myanmar (Burma) on the east, Arunachal Pradesh and part of Assam on the North & West and Manipur in the South. The altitude ranges from 194 m to 3,048 m above sea level. The state is connected by both rail and road and also by air to Kolkata and Delhi. The broad gauge railway connection to Dimapur links the state to the railway network of India to the rest of the country.

- Geographically, the State largely has vast undulating terrain and hilly landscape and some low lying areas giving rise to a very conducive climate with presence of perennial water and moisture for truly rich variety of flora and fauna and also agriculture. About 70% of the population depends on agriculture. Since the topography is interlocked with mountains in Nagaland, cultivable land is the most valued form of property for its economic, political and symbolic significance.
- Demography: The population of Nagaland as per census 2011 was 19,78,502, with a density of 119 persons per square km. Total ST Population of the state as per the Census 2011 is about 89 %. As of 2012, the state of Nagaland officially recognized 17 Naga tribes. The Naga tribes constitute 98.2% of the population. In addition, some other Naga tribes occupy territory in the contiguous adjoining states of Manipur, Assam, and Arunachal Pradesh, India; and across the border in Burma.
- 14 Forests and Protected Areas: Forest cover constitutes 78.68 % of the total area of this State. The State is endowed with wide range of flora and fauna due to the favorable climate and topography. The recorded forest cover of Nagaland is 13,044 sq. km. Above 90% of the forest of Nagaland is governed by private (individual or communities). These forests are mainly individual forest, village forest, group of village forests, restricted forest, sacred forests etc. Village committee or village council manages and protects these forests. GoN vide Notification No. FOR-58/82 dated 03-07-1986 has limited the application of the Forest Conservation Act to these forest lands. The act, however, does not apply to other forest areas so the compensatory afforestation is not required in private, community or individual forest.
- Even though the state has 78.68 % of the area under forest cover, there are four protected areas in the State (for details refer **Table-1**). There are also nine Important Bird Area (IBA) sites and 421 wetlands in the state. The Doyang reservoir is one of the important wetlands in the state.

Table - 1: Protected Area Network in Nagaland

Sl. No.	National Park/ Wildlife Sanctuary	Area (sq. km.)	District	Important Habitats
1	Intanki National	202.02	Peren	White-winged Duck, Rufous-necked Hornbill,
	Park			Grey Sibia, common pheasant and black star
2	Fakim Wildlife	6.4	Kiphire	Blyth's Tragopan, Hume's Pheasant, Rufous-
	Sanctuary			necked Hornbill, Grey Sibia
3	Puliebadze	9.23	Kohima	Blyth's Tragopan, Chevron-breasted Babbler,
	Wildlife Sanctuary			Dark-rumped Swift, Striped Laughingthrush,

http://fsi.nic.in/cover 2013/sfr forest cover.pdf

Sl. No.	National Park/ Wildlife Sanctuary	Area (sq. km.)	District	Important Habitats
				Brown-capped Laughingthrush, Streak-throated
				Barwing, Grey Sibia, White-naped Yuhina
4	Rangapahar	4.7	Mon	Sambar Deer, Spotted Deer and Barking Deer.
	Wildlife Sanctuary			

16 Power Scenario: Department of Power (DPN), Nagaland, is responsible for generation, transmission, and distribution of power and maintenance of generation stations, transmission and distribution network in the State. DPN is under the administrative control of Principal Secretary/Commissioner & Secretary/Secretary, Power Department, Civil Secretariat, Govt. of Nagaland and the Chief Engineer is the head of department and is responsible for the efficient administration and direction of the overall establishment. As on March'13, DPN operates approximately 670 Circuit KMs (Ckm) of 132 kV & 66 kV AC transmission lines and 6 Nos. of 132/66 kV, 9 nos of 66/33 kV substations with transformation capacity of about 328.5 MVA. In distribution, it operates over 19,923.63Ckm of 33 kV, 11KV & 440 V distribution lines and 74 nos. of 33/11 KV Transformers and various capacities of other LT transformers (DTs) with transformation capacity of more than 470 MVA. DPN has generation capacity of 26.34 MW primarily from hydro and mini-hydro projects i.e. Likimro Hydro, Duilum Roi stage I & II, Lang and Telangsao. However, it is observed that total availability of power in the state is 26 MW (average). Peak demand of the state is projected about 140 MW. Efforts are underway not only to bridge the gap but also ensure that adequate power is made available to enable boosting of State economy. An abstract of subprojects for the tranche-1 under expansion/augmentation of power system network in the State of Nagaland is presented in **Table 2**.

TABLE 2: SUMMARY OF SUBPROJECTS IN TRANCHE- I UNDER NERPSIP

Sl. No.	Name of the subproject	Quantity (Nos.)	Capacity Addition (Km/MVA)	Estimated Cost (in Millions)
1.	220/132 kV Transmission lines	7	376 km.	
2.	220/132/33kV substations (New/Augmentation)	10	245 MVA	5811.20
3.	33 kV Distribution lines	11	76.5 km.	1483.00
4.	33/11kV substations (New)	10	190 MVA	

<sup>\*</sup>The estimated cost includes consultancy fees, contingencies and IDC

#### Stakeholder analysis

Stakeholder's analysis has been undertaken to identify the issues and the concerns of various stakeholders who are supposed to be either directly or indirectly impacted/benefited or assume a position wherein they can have a significant role to influence the project. The Stakeholder's analysis has been carried out to identify existing relationship and also to understand the roles, responsibilities and relations of these stakeholders in context of shaping the environment and social issues with respect to proposed project. Accordingly, key stakeholders at different levels starting from village/panchayat level up to national level have been mapped to know their issues & expectations with respect to proposed project. The process of consultation with stakeholders involves formal and informal discussion. A wide range of issues were discussed with various stakeholders that might have environmental / social concern. Some of the key issues are listed below:

#### A. Environment Issues

- Impact on forest and biodiversity area e.g. national parks, sanctuary, biosphere reserves, etc.
- Soil erosion and slope un-stability;
- Leakage of SF<sub>6</sub>, a the potent greenhouse gas; and
- Impact due to waste (Used Oil or E-waste), oil spills, sanitation;
- Occupational health and safety during implementation, operation and maintenance phase;

#### **B.** Social and Institutional Issues

- Securing land for substation;
- Health and Safety risk including HIV/AIDS
- Temporary damages to land, crops, trees or structures during construction;
- Community participation during project cycle i.e. planning, implementation and operation; Locals, Women and Inter agency participation/coordination;

#### Impacts - Social

Potential social impacts of the proposed projects are identified in terms of the nature, magnitude, extent and location, timing and duration of the anticipated impacts and discussed in this section. These social impacts are both positive or negative relating to the different stages of the project cycle viz. project design stage, construction stage or the project operation and decommissioning stage.

#### A. Positive Impacts

- Improved and reliable power supply;
- Improved economic activity;
- Employment generation;
- Improved road infrastructure;
- Gender Access to electricity would improve the quality of life and also reduce the time consumption of women for household activities which will entail availability of more time for other activities;
- Reduced consumption/ reliance of/ on fossil fuels like firewood, charcoal etc.; and
- Capacity Building.

#### **B.** Negative Impacts

- Loss of land;
- Restriction of land use;
- Temporary loss of access to Common Property Resources; and
- Health and Safety risk including HIV/AIDS.

#### **Impacts - Environment**

19 This section identifies the potential environmental impacts of the proposed projects. These impacts are both positive or negative relating to the project design stage, construction stage or the project operation and decommissioning stage.

#### A. Positive Impacts

 Availability of power reduces the demand of natural resources like kerosene, firewood, charcoal etc. resulting in conservation/protection of natural resources.

#### **B.** Negative Impacts

- Clearance of tree within RoW;
- Impacts on forest, wildlife habitats and migratory birds;
- Impacts on drainage, soil erosion & water resources;
- Impacts on traffic and road infrastructure;
- Impacts on Aviation and Communication
- Aesthetic appeal of area;

- Impacts from likely oil spillage;
- Effect of electromagnetic fields (EMF);
- Leakage SF6; and
- Health & Safety

The potential E & S issues identified shall be managed within the applicable regulatory framework and international best practices.

#### Policy, Legal and Regulatory Framework

- DPN undertakes its Transmission/ Distribution system (33 kV and above) activities within the purview of Constitutional provisions, Policy, Legal, and Regulatory Framework for environmental and social issues applicable to power transmission & distribution. In addition, the requirements of multilateral funding agencies are also considered in the management procedures for addressing environmental and social issues.
- The Constitution of India provides for protection of the environment and its improvement as a fundamental duty and the Directive Principles of State Policy under Article 51 A (g) and Article 48 A respectively. The Apex Court has widened the scope of Article 21 (Right to Life) bringing environmental impacts under its ambit. Similarly, the constitutional provisions in regard to social safeguards are enshrined in the Preamble to the Constitution, such as justice, social, economic and political; liberty of thought, expression, belief, faith and worship; equality of status and of opportunity; fraternity assuring the dignity of the individual and the unity and integrity of the Nation. Fundamental Rights and Directive Principles guarantee the right to life and liberty. Health, safety and livelihood been interpreted as part of this larger framework. The provisions on social safeguards are contained in Articles 14, 15, 17, 23, 24, 25, 46, 330, 332, etc.
- Apart from this, the Constitution of India grants special status to the State under **Article 371 A** which states "No Act of Parliament in respect of religious or social practices of the Nagas, Naga customary law procedure, administration of civil and criminal justice and ownership of land & its resources shall apply to the state of Nagaland unless approved by the state legislature. Thus laws enacted by the Parliament would only apply once it is approved by the State Legislature. In view of said constitutional provision of The Right to Fair Compensation and Transparency in Land Acquisition Rehabilitation and Resettlement Act, 2013 (RFCTLARRA, 2013) is not presently applicable in the State of Nagaland for purposes of private land acquisition. However, as per past

experience it has been noticed that the process of adoption of central act takes time due to involvement of elaborate consultation for arriving consensus. DPN taking note of that has taken a conscious decision that private land shall be secured through donations and/ or direct purchases on negotiated rate on willing buyer and willing seller basis till the new act is adopted by their State Assembly.

- Environment: Mandatory environmental requirements for DPN at state level include: sanction of GoN under section 68(1) of the Electricity Act, 2003; Forest clearance under the Forest (Conservation) Act, 1980; During the currency of operations, Regulations on Batteries (Management and handling) Rules, 2001 regarding disposal of used batteries, Nagaland Tree Felling Regulation, 2002 regarding felling of trees from non-forest areas including in respect of plantations on non-forest areas, Hazardous Wastes (Management, Handling and Trans-boundary Movement) Rules, 2008 regarding disposal of used transformer oil, Ozone Depleting Substances (Regulation and Control) Rules, 2000 putting restrictions on use of ozone depleting substances come into force and required voluntary enforcement and provisions under Biological Diversity Act, 2002 and E-waste (Management and Handling) Rules, 2011 regarding maintaining records & handling of electronic wastes
- The Forest (Conservation) Act, 1980 is the key legislation through which the environmental impacts of transmission projects are managed since the current regulation does not require an Environmental Impact Assessment for transmission lines. The legislation requires compensatory afforestation for any forest land diverted for non-forest use in twice the area diverted with afforestation undertaken by the respective state Forest Department. A national CAMPA fund has been created for this purpose. In case projects pass through or are located in designated protected areas, clearances from the Wildlife Board are also required. DPN has decided to undertake assessment of environmental impacts even for cases where not statutorily mandated in order to confirm compliance with its own policy highlighted in paragraph 6 above. However, Government of Nagaland (GoN) vide notification no. FOR-58/82 dated 03-07-1986 has extended the application of this Act to forest lands under the control of Forest Department only. Natural forest outside the jurisdiction of the forest department are thus not under the preview of this act.
- Social: Mandatory Social requirements for DPN at State level include provisions of section 67 & 68 (5 & 6) of the Electricity Act, 2003 for the calculation of compensation for any temporary damages. Involuntary land acquisitions, if any done, for securing private lands for construction of substations, fall under the realm of RFCTLARRA, 2013 (will be applicable in the State only after

the resolution passed in Legislative Assembly – **refer para 22 above**). The provisions of Indian Treasure Trove Act, 1878 as amended in 1949 covers chance finds of any treasure, archaeological artifacts. The Right to Information Act, 2005 (RTI) ensures citizens to access information under the control of public authorities.

- The World Bank (WB) Operational Policies OP 4.01, 4.04, 4.11 & 4.36/ADB's Safeguard Policy Statement 2009 (SPS 2009) for Environmental and Social Considerations outline funding agencies policy and procedures for Environmental Assessment (EA) of different developmental projects. Depending upon the issues and impacts, the projects are categorized as A, B, and C warranting larger and specialized focus for A and the least for C. This project, as per the WB guidelines, is categorized as A. Likewise, OP 4.10 and 4.12 outlines policy guidelines for managing issues related to tribal people and involuntary resettlement.
- Land Tenure: In Nagaland, the land is owned either by the village community as a whole or by a clan within the village or by individuals. There are no records for conferring upon such ownership rights but the individuals rights are exclusively determined by tradition which is also referred to as customary laws. These Customary Laws are un-codified, and yet very effectively applied and interpreted by the traditional Village Councils in the event of any dispute. Thus, the land holding pattern in the state of Nagaland is unique, most of the land (more than 88%) is owned by the community. To establish individual land holdings in the state is an arduous task. Clan or community lands are allocated to willing individuals for cultivation.
- RFCTLARRA, 2013 has replaced the Land Acquisition Act, 1894 and has come into force from 1st January 2014. The new act i.e. RFCTLARRA, 2013 authorizes State Govt. (i.e. GoN) or its authorized Government agency to complete the whole process of acquisition of private land including Social Impact Assessment (SIA), Action Plan for R&R (i.e. Rehabilitation and Resettlement) & its implementation and the DPN responsibility is limited to identification and selection of suitable land based on technical requirement and ensuring budget allocation. Conducting Social Impact Assessments (SIA) has been made mandatory under this new act and results of these assessments are shared with all the stakeholders and public hearing held which makes the process transparent and informed. Subsequently, an entitlement package that includes both compensation (for land/structure and assets to land and structure) and R&R as necessary is prepared. Further to this, individual awards are passed and all documents are disclosed in the public domain through local administration and internet. The flow chart of the land acquisition process with schedule prescribed for various activities is illustrated in Figure 1 below. The entitlements with regard to compensation

and assistances towards land acquisition or loss of any assets or livelihood for all categories of people being affected due to land acquisition is briefly outlined in **Table 3** below:

TABLE 3: COMPENSATION AND R&R ENTITLEMENT FRAMEWORK FOR LAND ACQUISITION

A Comprehensive Compensation Package			
Eligibility for Entitlement	Provisions		
The affected families	<b>Determination of Compensation :</b>		
The affected families  • Land Owners: includes any person- i) whose name is recorded as (he owner of the land or building or part thereof, in the records of the authority concerned;  or ii) any person who is granted forest rights under the Scheduled Tribes and Other Traditional Forest Dwellers (Recognition of Forest Rights) Act, 2006 or under any other law for the time being in force;  or iii) who is entitled to be granted Patta	<ul> <li>1. Market value of the land</li> <li>as specified in the Indian Stamp Act, 1899</li></ul>		
rights on the land under any law of the State including assigned lands:	Building/Trees/Wells/Crop etc. as valued by relevant govt. authority;		
or	Land compensation = 1+2		
iv) any person who has been declared	3. Solatium: 100% of total compensation		
as such by an order of the court or Authority;	Total Compensation : 1+2+3		
(*) Precise scale shall be determined by the State Govt.  The indicative values of multiplier factor based on distance from urban areas as provided in the act.			
Padial Distance from Urban area (Vi	-		

Radial Distance from Urban area (Km)	Multiplier Factor
0-10	1.00
10-20	1.20
20-30	1.40
30-40	1.80
40-50	2.00

### B. R&R Package

Elements of Rehabilitation and Resettlement Entitlements for all the affected families (both land owners and the families whose livelihood is primarily dependent on land acquired) in addition to compensation provided above

Sl. No.	Elements of R& R Entitlements	Provision
1.	Subsistence grant/allowance	Rs. 3000 per month per family for 12 months

	for displaced families	
2.	The affected families shall be entitled to:	<ul> <li>a. Where jobs are created through the project, mandatory employment for one member per affected family;</li> <li>or</li> <li>b. Rupees 5 lakhs per family;</li> <li>or</li> <li>c. Rupees 2000 per month per family as annuity for 20 years, with appropriate index for inflation;</li> <li>The option of availing (a) or (b) or (c) shall be that of the affected family</li> </ul>
3.	Housing units for displacement:  i) If a house is lost in rural areas:  ii)If a house is lost in urban areas	<ol> <li>i. A constructed house shall be provided as per the Indira Awas Yojana specifications.</li> <li>ii. A constructed house shall be provided, which will be not less than 50 sq. mts. in plinth area.</li> <li>In either case the equivalent cost of the house may also be provided in lieu of the house as per the preference of the project affected family.</li> <li>The stamp duty and other fees payable for registration of the house allotted to the affected families shall be borne by the Requiring Body.</li> </ol>
4.	Transportation cost for displaced families	Rs 50,000/- per affected family
5.	Resettlement Allowance (for displaced families)	Onetime Rs 50,000/- per affected family
6.	Cattle shed/ petty shop cost	Onetime financial assistance as appropriate for construction as decided by St. Govt. subject to minimum of Rs.25,000/-
7.	Artisan/small traders/others (in case of displacement)	Onetime financial assistance as appropriate as decided by State Govt. subject to minimum of Rs.25,000/-

#### **Special Provisions for SCs/STs**

In addition to the R&R package, SC/ST families will be entitled to the following additional benefits:

- 1. One time financial assistance of Rs. 50,000 per family;
- 2. Families settled outside the district shall be entitled to an additional 25% R&R benefits;
- 3. Payment of one third of the compensation amount at very outset;
- 4. Preference in relocation and resettlement in area in same compact block;
- 5. Free land for community and social gatherings;
- 6. In case of displacement, a Development Plan is to be prepared
- 7. Continuation of reservation and other Schedule V and Schedule VI area benefits from displaced area to resettlement area.

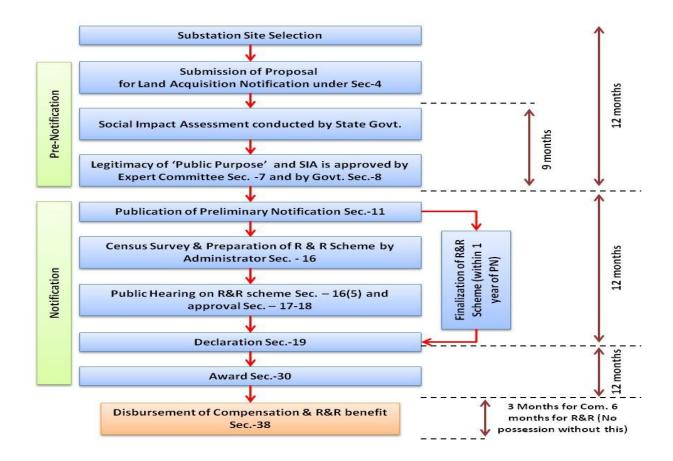


FIGURE 1: ACTIVITY CHART OF RFCTLARRA, 2013

The safeguards to be adopted by the DPN where land is acquired either by the voluntary donation or negotiation between the willing buyer and willing seller is described along with other social mitigation measures in **Table - 4**.

#### **Project Cycle -Integrating Environment & Social Issues/Concerns and Mitigation Measures**

- 30 Stakeholder analysis and impact assessments had enabled identifying issues. The same are now placed in the project cycle so as to draw management measures for addressing the same. Key milestones in DPN's transmission/distribution (33 kV and above) projects are;
  - Project Conceptualization
  - Project Planning
  - Approval & clearances
  - Detailed Design and Tendering
  - Project Implementation

- Operation & Maintenance
- Review and Monitoring and Evaluation.

#### **Environmental and Social Concerns**

#### 31 Environmental Concerns.

- Clearing/lopping of Trees within Right of Way (RoW);
- Clearing of Ground Vegetation for Movement of Machinery;
- Disposal of Used Transformer Oil;
- Disposal of Used Battery;
- Disposal of E-waste; and
- Leakage/use of SF<sub>6</sub> gas.

#### 32 Social Concerns

- Loss to Standing Crop;
- Change in Land Prices;
- Temporary Loss of Access to Common Property Resources;
- Restriction on Land Use;
- Loss of livelihood due to acquisition of private agricultural land; and
- Loss of homestead, if any.
- 33 Management measures to address the issues and concerns in respect of social and environment are presented in **Table 4 and 5** respectively.

**TABLE 4: SOCIAL MANAGEMENT MEASURES** 

S. N.	<b>Potential Issues</b>	Management Measures
1	Loss of land	For Tranche-1, this is an issue as land for only 5 transmission substations (out of 10) and 2 distribution substations (out of 10) is available with the Utility (for details refer <b>Table-5.4</b> in the main report). For balance 5 transmission and 8 distribution substations, lands will have to be secured a fresh by DPN through adopting any of the following three methods;  i. Purchase of land on willing buyer & willing seller basis on negotiated rate; ii. Voluntary Donation; and iii. Involuntary Acquisition

S. N.	<b>Potential Issues</b>	Management Measures
		In case of procurement of land through private purchase, DPN shall ensure that compensation/rate for land is not less than the rate provided in the new land acquisition act, 2013. In order to comply with this provision DPN may organize an awareness camp where provisions of new act in respect of basis/modalities of compensation calculation shall be explained to land owners with specific State provision if any.
		<ul> <li>In the case of voluntary donation of land, it is to ascertained that the land owner/user(s) are not subjected to undue pressure for parting of land. Apart from this following shall also be ensured:</li> <li>All out efforts shall be made to avoid any physical relocation/displacement due to loss of land;</li> <li>The DPN shall facilitate extending 'gratitude' to the land donor(s) in lieu of the 'contribution' if so agreed. The same shall be documented in the shape of MoU between donor and Utility.</li> <li>Subsequently title of land shall be transferred in the name of DPN.</li> </ul>
		All land donations (as well as purchases) will be subject to a review/approval from a committee comprising representatives of different sections including those from the IA and GoN.
		In case of land acquired through involuntary acquisition, provisions of RFCTLARRA, 2013 shall be followed. (for details refer <b>Part -A</b> of Social Management Framework placed as <b>Annexure – 3</b> ). However, the same will be applicable only when the new act is adopted by State Legislative Assembly ( <b>refer para 22</b> ).
2.	Change in land use and population	Due to inherent flexibility in locating substation and very small size of land, DPN avoids habituated area completely hence no relocation of population on account of setting up of substation is envisaged.
	relocation for substations	Although securing land for construction of substations proposed under tranche-1 is an issue, DPN shall make all out efforts to secure such land wherein possibility of physical relocation/displacement is not envisaged.
3	Change in land use and population relocation due to towers/ poles	As per existing law, land for tower/pole and right of way is not acquired and agricultural activities are allowed to continue after construction activity and DPN pays compensation for all damages including cost of land below tower to its owner without acquiring it. Hence change in land use and resultant relocation of people is not envisaged in T&D projects.
4	Right of Way	Land for tower and right of way is not acquired as agricultural activities can continue. However, the project shall pay full compensation to all the affected persons/ community for any damages sustained during the execution of work. Accordingly, DPN has formulated appropriate management plan in the form of Compensation Plan for Temporary Damage (CPTD) to minimize the damages and provide compensation plan for temporary damages in consultation with the state government and affected persons and/ or community (for details refer <b>Part</b> – <b>B</b> of Social Management Framework placed as <b>Annexure</b> – <b>3</b> ).

C N	Detential Issues	Managament Maagawaa
S. N.	Potential Issues	Management Measures
5	Impact on Tribal	The State of Nagaland is pre-dominantly a tribal state with > 89% population, inhabited by some major tribes under the umbrella term of the 'Naga', and along with a number of sub-tribes. Each tribe is distinct and unique in character from the others in terms of village administrations, customs, languages and attires. Traditionally, every Naga village had their own form of administrative system which differs from tribe to tribe and from village to village. However, they have a very effective self governance system of Village Council (VC) and a Village Development Board (VDB) - corresponding to a regulating and executive body. These institutions have evolved from indigenous practices of the Naga tribes and later regularized through legislation, facilitating their easy assimilation with existing village system. The council also has full powers to deal with the internal administration of the village, maintenance of law and order, enforce orders passed by competent authority, etc. Therefore, the intended benefits due to this project implementation (providing a basic amenity like power) would enhance the living standard and quality of life in general for the tribal population in the region. Any physical interventions (related to land acquisition and CPTD) in such areas can only be implemented with the prior consent of the VC/VDB. Thus, it is further substantiated that the process of implementation as provided in the project cycle indicates this approval process as an integrated activity of the social mitigation plan as necessary. Further, RFCTLARRA 2013 also stipulates additional provisions related to tribals and scheduled areas. All these are detailed in a TPDF (Anneuxre-3, Part-C) <sup>2</sup> .
6	Gender/ women participation	Women involvement will be planned through formal and informal group consultations so that their participation is ensured during preparation and implementation of the project.
7	Induced secondary development during construction	DPN operations are short-lived and do not induce secondary developments during construction.
8	Health and safety of worker/ employee/ community	During construction the health and safety aspects of workers and nearby community shall be implemented through contractors with due diligence and compliance of required regulation/guideline through a safety plan DPN uses best available technology for lines and do not cause any hazards to health and safety.
9	"Chance finds" or discovery of any archaeological artifacts, treasure etc. during excavation	Possibilities of such phenomenon in T&D project are quite remote due to limited and shallow excavations. However, in case of such findings, DPN will follow the laid down procedure in the Section-4 of Indian Treasure Trove Act, 1878 as amended in 1949.

.

<sup>&</sup>lt;sup>2</sup> All the provisions will become applicable only if tribal land is acquired involuntarily by invoking provisions of this act.

TABLE 5: ENVIRONMENT MANAGEMENT MEASURES

S.N.	Potential Issues	Management Measures
1.	Minimising adverse impact on forests	DPN endeavors to circumvent / lessen environmentally sensitive areas such as forest and other ecologically fragile/ sensitive areas through optimization of route including use of modern tools like GIS/GPS and other modern techniques.
		However, in case of felling of tress in non-designated forest areas (which are not covered under the Forest Conservation Act vide Notification No. FOR-58/82 dated 03-07-1986). DPN/IA shall provide fund for compensatory afforestation for planting 3 trees for every tree to be felled subject to availability of land. However, in legally designated forest areas, provisions of the Forest (Conservation) Act, 1980 shall prevail.
2.	Clearing/Lopping of trees	Use of extended/special tower to reduce RoW and impact on trees.
3.	<ul><li> Vegetation damage</li><li> Habited Loss</li></ul>	To minimise damage to vegetation and habitat fragmentation, DPN utilizes hand clearing and transportation of tower material by head loads into forestland and other land as well, wherever possible.
4.	<ul><li> Habitat fragmentation</li><li> Edge effect on flora &amp; fauna</li></ul>	DPN maintains only a 3m wide strip for O&M and allows for regeneration of vegetation in the other one or two strips and beneath the transmission lines to avoid habitat fragmentation and edge effect. In hilly area this can possibly be totally avoided.
5.	Chances of accident involving elephant in the specified corridor due to placing of poles	DPN shall try to avoid such area to the extent possible. However, in case avoidance is not possible, suitable design modification in the pole like provision of spike guards, barbed wire fencing or any other arrangement shall be incorporated in such location, if required
6.	Chemical contamination from chemical maintenance techniques	DPN does not use chemicals for forest clearance/ RoW maintenance.
7.	Poly-Chloro-Biphenyls (PCBs) in electrical equipment.	DPN use mineral oil in electrical equipments. Specification of oil containing PCB less 2 mg/kg (non -detectable level) stated in the tender document.
8.	Change in land use and population relocation due to towers/poles	DPN does not acquire land for its transmission towers. It pays compensation for any crop loss and damage caused during its activities. DPN allows regeneration and cultivation beneath the towers for Transmission Line (TL), around poles/ structures and lines.
9.	Induced secondary development during construction	DPN operations are short-lived and do not induce secondary developments during construction.

S.N.	Potential Issues	Management Measures			
10.	Erosion of soil and drainage along the cut and fill slopes in hilly areas	DPN would ensure that all cut and fill slopes in TL/ Distribution Line (DL) are adequately protected using standard engineering practices including bio-engineering techniques wherever feasible. All drainage channels along or inside substations shall be trained and connected to main or existing drainage to avoid any erosion due to uncontrolled flow of water.			
11.	Avian hazards from transmission/distribution lines and towers	Avian hazards mostly encountered in bird sanctuaries area and fly path of migratory bird predominantly related to nesting site. Although the incidence of avian hazards is rare due to the distance between the conductors. DPN shall take all possible precaution to avoid these areas by careful route selection. However, bird guards are provided to prevent any avian hazards.			
12.	Air craft hazards from transmission lines and towers	DPN as per the requirement of IS 5613 of July'94 provides aviation markers, night-lights for easy identification of towers in notified/selected areas.			
13.	Health and safety of worker/employee/comm unity	During construction the health and safety aspects of workers and nearby community shall be implemented through contractors with due diligence and compliance of required regulation/guideline through a safety. DPN uses best available technology for lines and do not cause any hazards to health and safety.			
14.	Fire Hazards	Fire hazards are mostly occurred in forest area. However, DPN uses state of art automatic tripping mechanism for its transmission/distribution and substations that disconnect the line in fraction of seconds to prevent fire hazards. The Forest Department also takes precaution like maintaining fire line in the cleared forest area to avoid spread of fire.			
		Firefighting instruments including fire extinguishers are kept in appropriate place for immediate action in case of any fire hazard.			
15.	Pollution	Although pollution is not an issue with transmission/ distribution projects still DPN will make efforts to further minimise it. Sites are cleared of all the leftover materials and debris to avoid any chance of pollution.			
16.	GHG (SF <sub>6</sub> Gas)	Although leakage of SF6 is not a major issue, DPN will make efforts to reduce the leakage through regular monitoring installing gas pressure monitor/ leak detectors in Circuit Breakers.			

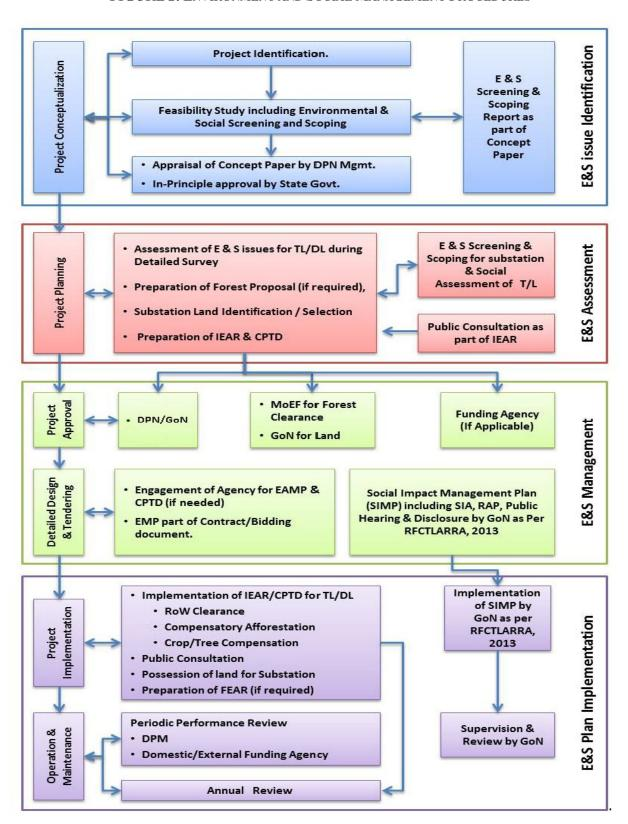
Other potential environmental and social issues/ concerns and their management measures are described in an EMP, a sample of which is in the Annex – A to the summary. It will be implemented during the execution of the project. Since many provisions of the EMP are to be

implemented by the Contractor, to ensure its proper implementation and monitoring, the EMP forms a part of the contract document.

#### **DPN's Environment and Social Management Procedures**

- DPN has developed comprehensive Environment and Social (E&S) management procedures and incorporated them to its project cycle, to ensure that its operation eliminates or minimizes adverse environmental and social impacts. The E&S management procedures identify the relevant issues at early stage of project cycle and follow the basic philosophy of sustainable development along with Principles of Avoidance, Minimization and Mitigation. These three guiding principles are employed in a project right from very beginning i.e. at the time of Project conceptualization & Planning Stage by studying different alternatives line routes for selection of most optimum route to avoid involvement of forests/ biodiversity/Eco-sensitive zone including animal/bird path, protected areas, human habitations etc. to the extent possible. If necessary/required, tall towers are also provided to avoid/minimize the impact. In case it becomes unavoidable due to terrain and line route passes through protected areas additional studies would be conducted by independent agencies to ascertain the impacts and to plan management measures to minimize/mitigate such impacts. A Terms of Reference (ToR), for such assessment, which can be customized for a particular situation/location/concern has been prepared and is placed at **Annexure-17** of the main report.
- Likewise for substation land, DPN identifies number of potential substation sites based on data collected as per the checklist (Annexure-16 of the main report) and a comprehensive analysis for each alternative site is carried out. The analysis considers various site specific parameters that includes infrastructure facilities such as access roads, railheads, type of land viz. Govt., revenue, private land, agricultural land; social impacts such as number of families getting affected; and cost of compensation and rehabilitation giving due weightage to each. Environmental & Social Management process dovetailed in project cycle for appropriate and timely action is outlined in Figure 2.

FIGURE 2: ENVIRONMENT AND SOCIAL MANAGEMENT PROCEDURES



#### **Environmental and Social Risk assessment**

Environmental and Social Risk Assessment is a vital part of DPN environmental and social management strategies. The risk assessment process identifies existing risks, and forecast future potential risks in its power transmission/distribution projects. It is a scientific process that includes cost benefit analysis. The environment and social management procedures developed by DPN evaluate these risks, both qualitatively and quantitatively, and prioritise them. Based on prioritisation, environment and social management options are selected. DPN's Risk Management process involves risk preparedness, risk mitigation and the sharing of liabilities (via internal arrangements and insurance). Responsibilities in the event of occurrence of a risk have been illustrated in **Table 6.** 

TABLE 6: DPN'S RISK RESPONSIBILITY FRAMEWORK

Risk	GoN	DPN	Contractor	Insurers
Non-compliance Regulatory <sup>3</sup>	✓	✓	✓	-
Non-compliance Contractual <sup>4</sup>	-	-	✓	-
Major hazards, e.g. tower fall during construction	-	<b>√</b>	✓	✓
During O&M	-	<b>✓</b>	-	-
Impacts on health <sup>5</sup> etc.	-	<b>✓</b>	-	-
Force Majeure: Insurable	-	-	-	✓
Force Majeure: Non-Insurable	✓	<b>✓</b>	-	-
Inclusion/ Exclusion of concerned Communities	✓	<b>✓</b>	-	-
Public Interest Litigation	✓	<b>✓</b>	-	-

#### **Implementation Arrangements**

To ensure quality and enabling organizational support structure for effective implementation of the ESPPF, DPN shall set out procedures and work culture which will promote total involvement of all its personnel. To attain assigned goal following shall be ensured:

<sup>&</sup>lt;sup>3</sup> Regulatory like working in forest/protected areas without statutory clearances.

<sup>&</sup>lt;sup>4</sup> Contractual like noncompliance of condition of clearance like fuel supply to labourer to avoid tree felling, no-work during night times, etc.

<sup>&</sup>lt;sup>5</sup> Impact of health like any case of prolonged exposure to Electro-Magnetic Field (EMF).

- A synchronized system of functioning adopted by Planning and Implementation group, which monitors all activities in the organization
- An emphasis on intradepartmental approach to all projects, delineation of departmental responsibilities and the delegation and decentralization of authority resulting in a fast response and quick adjustment to change
- A commitment to provide at all times the best possible time bound quality service in all areas
  of its operations.
- 39 DPN's commitment to the ESPPF shall have to be developed with these principles. To ensure effective implementation of its ESPPF, DPN will focus on:
  - Strengthening the implementation of the ESPPF by deployment of appropriately trained personnel at key levels;
  - Reinforcing in-house capabilities by working with specialized external agencies;
  - Placing dedicated manpower with specialization in the respective field to deal with and manage the environment and social issues;
  - Reviewing progress of the ESPPF internally or through external agencies.
- Head office will have overall responsibility for construction, operation, and maintenance of transmission/distribution systems apart from providing necessary support services.
- 41 For the NERPSIP, the Implementing Agency (IA) is POWERGRID with its mandate for design and implementation supervision for the project. In consultations with the states, it has put up a tiered structure as follows:
  - Central Project Implementation Unit (CPIU) A body responsible for coordinating the preparation and implementation of the project and shall be housed within the IA's offices at Guwahati. The "Project-In-Charge" of IA & Head of each of the SPCU shall be a member of CPIU.
  - State Project Coordination Unit (SPCU) A body formed by the Utility and responsible for coordinating with IA in preparing and implementing the project at the State level. It consist of experts across different areas from the Utility and shall be headed by an officer of the rank not below Chief Engineer, from DPN.
  - Project Implementation Unit (PPIU) A body formed by the IA, including members of DPN on deputation, and responsible for implementing the Project across the State, with its personnel being distributed over work site & working in close association with the SPCU/

CPIU. PIU report to State level "Project Manager" nominated by the Project-in-Charge of IA. The IA will have a Core team stationed at the CPIU on permanent basis and other IA officers (with required skills) will visit as and when required by this core team.

#### **Grievance Redressal Mechanism (GRM)**

- GRM is an integral and important mechanism for addressing/resolving the concern and grievances in a transparent and swift manner. Many minor concerns of peoples are addressed during public consultation process initiated at the beginning of the project and broadly outlined in Annexure-23. For handling grievance, DPN shall establish Grievance Redress Committee (GRC) at two places, one at the project/scheme level and another at Head Quarter (HQ) level. The GRCs shall include members from DPN, Local Administration, Village Panchayat Members, Affected Persons representative and reputed persons from the society and representative from the autonomous districts council in case of tribal districts selected/decided on nomination basis under the chairmanship of project head. The composition of GRC shall be disclosed in villages/their councils office and concerned district headquarter for wider coverage.
- The complainant will also be allowed to submit its complaint to local project official who will pass it to GRC immediately but not more than 5 days of receiving such complaint. The first meeting of GRC will be organized within 15 days of its constitution/disclosure to formulate procedure and frequency of meeting. However, GRC meeting shall be convened within 15 days of receiving a grievance for its solution. GRC endeavor will be to pronounce its decision/ may also refer it to GRC at HQ for solution within 30-45 days of receiving grievances. In case complainant/ appellant is not satisfied with the decision of GRC they can approach DPN HQ Level Committee /District Collector or Court of law for solution.
- The HQ level GRC shall function under the chairmanship of Chief Engineer who will nominate other members of GRC including one representative from corporate ESMU who is conversant with the environment & social issues. The meeting of HQ GRC shall be convened within 7-10 days of receiving the reference from project GRC or complainant directly and pronounce its decision within next 15 days.
- These GRCs shall act as supplement and in no way substitute the legal systems, especially embedded within RFCTLARR Act 2013, The Electricity Act, 2003, and Right to Information Act.

## Annex. A- Sample Environmental Management Plan

Claus e No.	Project activity/ stage	Potential Impact	Proposed mitigation measures	Parameter to be monitored	Measurement & frequency	Institutional responsibility	Implementation schedule
	nstruction						
1	Location of overhead line towers/ poles/ underground distribution lines and alignment & design	Exposure to safety related risks	Setback of dwellings to overhead line route designed in accordance with permitted level of power frequency and the regulation of supervision at sites.	Tower location and overhead/ underground alignment selection with respect to nearest dwellings	Setback distances to nearest houses – once	Implementin g Agency (IA)	Part of overhead lines tower /poles/ laying of underground cable sitting survey and detailed alignment survey and design
2	Equipment specifications and design parameters	Release of chemicals and gases in receptors (air,	PCBs not used in substation transformers or other project facilities or equipment.	Transformer design	Exclusion of PCBs in transformers stated in tender specification -	IA	Part of tender specifications for the equipment
		water, land)	Processes, equipment and systems not to use chlorofluorocarbons (CFCs), including halon, and their use, if any, in existing processes	Process, equipment and system design	Exclusion of CFCs stated in tender specification – once	IA	Part of tender specifications for the equipment
			and systems should be phased out and to be disposed of in a manner consistent with the requirements of the Government		Phase out schedule to be prepared in case still in use – once		Part of equipment and process design
3	Transmission/ Distribution line design	Exposure to electromagneti c interference	Line design to comply with the limits of electromagnetic interference from overhead power lines	Electromagnetic field strength for proposed line design	Line design compliance with relevant standards – once	IA	Part of design parameters
4	Substation location and design	Exposure to noise	Design of plant enclosures to comply with noise regulations.	Expected noise emissions based on substation design	Compliance with regulations - once	IA	Part of detailed siting survey and design
		Social inequities	Careful selection of site to avoid encroachment of socially, culturally and archaeological	Selection of substation location (distance to	Consultation with local authorities/ autonomous		Part of detailed siting survey and design

Claus e No.	Project activity/ stage	Potential Impact	Proposed mitigation measures	Parameter to be monitored	Measurement & frequency	Institutional responsibility	Implementation schedule
	3	•	sensitive areas (i.e. sacred groves, graveyard, religious worship place, monuments etc.)	sensitive area).	councils -once		
5	Location of overhead line towers/poles/ laying of underground distribution line & alignment and design	Impact on water bodies	Avoidance of such water bodies to the extent possible.  Avoidance of placement of tower inside water bodies to the extent of possible	Tower/pole location and overhead/ underground line alignment selection (distance to water bodies)	Consultation with local authorities—once	IA	Part of tower/pole sitting survey and detailed underground /overhead line alignment survey and design
	<b>44</b> 0.g.:	Social inequities	Careful route selection to avoid existing settlements and sensitive locations	Tower/pole location and overhead/ underground line alignment selection (distance to nearest dwellings or social	Consultation with local authorities/ autonomous councils and land owners – once	IA I to a construction of the construction of	Part of detailed tower/pole sitting and overhead/undergr ound alignment survey and design
			Minimise impact on agricultural land	Tower location and overhead/ underground line alignment selection (distance to agricultural land)	Consultation with local authorities/ autonomous councils and land owners – once		
			Careful selection of site and route alignment to avoid encroachment of socially, culturally and archaeological sensitive areas (i. g. sacred groves, graveyard, religious worship place, monuments etc.)	Tower/pole location and overhead/ underground line alignment selection (distance to sensitive area)	Consultation with local authorities/ autonomous councils -once		

Claus e No.	Project activity/ stage	Potential Impact	Proposed mitigation measures	Parameter to be monitored	Measurement & frequency	Institutional responsibility	Implementation schedule
6	Securing lands for substations.	Loss of land/income change in social status etc.	In the case of Involuntary Acquisitions, Compensation and R&R measures are extended as per provision of RFCTLARRA, 2013 <sup>6</sup>	Compensation and monetary R&R amounts/ facilities extended before possession of land.	As per provisions laid out in the act	State Govt.	Prior to award/start of substation construction.
7	Line through protected area/ precious ecological area	Loss of precious ecological values/ damage to precious species	Avoid siting of lines through such areas by careful site and alignment selection (National Parks, Wildlife Sanctuary, Biosphere Reserves/ Biodiversity Hotspots)	Tower/pole location and overhead/ underground line alignment selection (distance to nearest designated ecological protected/ sensitive areas)	Consultation with local forest authorities - once	IA	Part of detailed siting and alignment survey /design
			Minimize the need by using RoW wherever possible	Tower/pole location and overhead/ underground line alignment selection	Consultation with local authorities and design engineers - once	IA	Part of detailed sitting and alignment survey /design
8	Line through identified Elephant corridor / Migratory bird	Damage to the Wildlife/Birds and also to line	Study of earmarked elephant corridors to avoid such corridors, Adequate ground clearance, Fault clearing by Circuit Breaker, Barbed wire wrapping on towers, reduced spans etc., if applicable	underground line alignment selection.	Consultation with local forest authorities – once.	IA	Part of detailed sitting and alignment survey /design and Operation
				Minimum/maximu m ground clearance	Monitoring – quarterly basis		

<sup>&</sup>lt;sup>6</sup> The new land acquisition act i.e RFCTLARRA,2013 is currently not applicable in the State as the State Legislative Assembly has not yet adopted the resolution regarding applicability of new act as per provision under article 371 A of the constitution of India. For acquisition of private land, DPN shall secure land either through donations and/or direct purchases on negotiated rate on willing buyer and willing seller basis till the applicability of the new act.

Claus	Project activity/	Potential	Proposed mitigation measures	Parameter to be	Measurement &	Institutional	Implementation
e No.	stage	Impact		monitored	frequency	responsibility	schedule
			Avoidance of established/identified migration path (Birds & Bats). Provision of flight diverter/reflectors, bird guard, elevated perches, insulating jumper loops,	Tower/pole location and overhead/ underground line alignment selection	Consultation with local forest authorities - once	IA	Part of detailed sitting and alignment survey /design and Operation
			obstructive perch deterrents, raptor hoods etc. <sup>7</sup> , if applicable				•
9	Line through forestland	Deforestation and loss of biodiversity edge effect	Avoid locating lines in forest land by careful site and alignment selection  Minimise the need by using	Tower/pole location and overhead/ underground line	Consultation with local authorities – once	IA	Part of detailed sitting and alignment survey/design
			existing towers, tall towers and RoW, wherever possible	alignment selection (distance to nearest protected or reserved forest)	Consultation with local authorities and design engineers – once		
			Measures to avoid invasion of alien species	Intrusion of invasive species	Consultation with local forest authorities - once		
			Obtain statutory clearances from the Government	Statutory approvals from Government	Compliance with regulations – once for each subproject		
			Consultation with autonomous councils wherever required	Permission/ NOC from autonomous councils	Consultation with autonomous councils – once during tower placement		
10	Lines through farmland	Loss of agricultural production/ change in	Use existing tower or footings wherever possible	Tower/pole location and overhead/ underground line	Consultation with local authorities and design engineers – once	IA	Part of detailed alignment survey and design

<sup>7</sup> As per International/National best practices and in consultation with concerned forest/wildlife authority.

Environmental and Social Policy & Procedure Framework (ESPPF)

Claus e No.	Project activity/ stage	Potential Impact	Proposed mitigation measures	Parameter to be monitored	Measurement & frequency	Institutional responsibility	Implementation schedule
		cropping pattern	Avoid sitting new towers on farmland wherever feasible	Tower/pole location and overhead/ underground line alignment selection	Consultation with local authorities and design engineers – once		Part of detailed sitting and alignment survey /design
11	Noise related	Nuisance to neighbouring properties	Substations sited and designed to ensure noise will not be a nuisance	Noise levels	Noise levels to be specified in tender documents – once	IA	Part of detailed equipment design
12	Interference with drainage patterns/ irrigation channels	Flooding hazards/ loss of agricultural production	Appropriate sitting of towers to avoid channel interference	Tower/pole location and overhead/ underground line alignment selection (distance to nearest flood zone)	Consultation with local authorities and design engineers – once	IA	Part of detailed alignment survey and design
13	Escape of polluting materials	Environmental pollution	Transformers designed with oil spill containment systems, and purpose-built oil, lubricant and fuel storage system, complete with spill clean up equipment.	Equipment specifications with respect to potential pollutants	Tender document to mention specifications – once	IA	Part of detailed equipment design /drawings
			Substations to include drainage and sewage disposal systems to avoid offsite land and water pollution.	Substation sewage design	Tender document to mention detailed specifications – once	IA	Part of detailed substation layout and design /drawings
14	Equipments submerged under flood	Contamination of receptors	Substations constructed above the high flood level(HFL) by raising the foundation pad	Substation design to account for HFL (elevation with respect to HFL elevation)	Base height as per flood design- once	IA	Part of detailed substation layout and design /drawings
15	Explosions /Fire	Hazards to life	Design of substations to include modern fire fighting equipment	Substation design compliance with	Tender document to mention	IA	Part of detailed substation layout

Claus e No.	Project activity/ stage	Potential Impact	Proposed mitigation measures	Parameter to be monitored	Measurement & frequency	Institutional responsibility	Implementation schedule
			Provision of fire fighting equipment to be located close to transformers	fire prevention and control codes	detailed specifications – once		and design /drawings
Const	ruction						
16	Equipment layout and installation	Noise and vibrations	Construction techniques and machinery selection seeking to minimize ground disturbance.	Construction techniques and machinery	Construction techniques and machinery creating minimal ground disturbance- once at the start of each construction phase	IA (Contractor through contract provisions)	Construction period
17	Physical construction	Disturbed farming activity	Construction activities on cropping land timed to avoid disturbance of field crops (within one month of harvest wherever possible).	Timing of start of construction	Crop disturbance – Post harvest as soon as possible but before next crop – once per site	IA (Contractor through contract provisions)	Construction period
18	Mechanized construction	Noise, vibration and operator safety, efficient operation	Construction equipment to be well maintained.	Construction equipment – estimated noise emissions	Complaints received by local authorities – every 2 weeks	IA (Contractor through contract provisions)	Construction period
		Noise, vibration, equipment wear and tear	Turning off plant not in use.	Construction equipment – estimated noise emissions and operating schedules	Complaints received by local authorities – every 2 weeks	IA (Contractor through contract provisions)	Construction period
19	Construction of roads for accessibility	Increase in airborne dust particles	Existing roads and tracks used for construction and maintenance access to the line wherever possible.	Access roads, routes (length and width of new access roads to be	Use of established roads wherever possible – every 2 weeks	IA (Contractor through contract	Construction period

Claus e No.	Project activity/ stage	Potential Impact	Proposed mitigation measures	Parameter to be monitored	Measurement & frequency	Institutional responsibility	Implementation schedule
e Ivo.	stage	Increased land requirement for temporary accessibility	New access ways restricted to a single carriageway width within the RoW.	Access width (meters)	Access restricted to single carriage – way width within RoW – every 2 weeks	IA (Contractor through contract provisions)	Construction period
20	20 Construction Safety of local villagers		Coordination with local communities for construction schedules, Barricading the construction area and spreading awareness among locals	Periodic and regular reporting /supervision of safety arrangement	No. of incidents- once every week	IA (Contractor through contract provisions)	Construction period
		Local traffic obstruction	Coordination with local authority/ requisite permission for smooth flow of traffic	Traffic flow (Interruption of traffic)	Frequency (time span)- on daily basis	IA (Contractor through contract provisions)	Construction period
21	Temporary blockage of utilities	Overflows, reduced discharge	Measure in place to avoid dumping of fill materials in sensitive drainage area	Temporary fill placement (m <sup>3</sup> )	Absence of fill in sensitive drainage areas – every 4 weeks	IA (Contractor through contract provisions)	Construction period
22	Site clearance	Vegetation	Marking of vegetation to be removed prior to clearance, and strict control on clearing activities to ensure minimal clearance.  No use of herbicides and pesticides	Vegetation marking and clearance control (area in m <sup>2</sup> )	Clearance strictly limited to target vegetation – every 2 weeks	IA (Contractor through contract provisions)	Construction period
23	Trimming /cutting of trees within RoW	Fire hazards	Trees allowed growing up to a height within the RoW by maintaining adequate clearance between the top of tree and the conductor as per the regulations.	Species-specific tree retention as approved by statutory authorities (average and max. tree height at	Presence of target species in RoW following vegetation clearance – once per site	IA (Contractor through contract provisions)	Construction period

Claus e No.	Project activity/ stage	Potential Impact	Proposed mitigation measures	Parameter to be monitored	Measurement & frequency	Institutional responsibility	Implementation schedule
<u> </u>	stage	Loss of vegetation and deforestation	Trees that can survive pruning to comply should be pruned instead of cleared.	Species-specific tree retention as approved by statutory authorities	Presence of target species in RoW following vegetation clearance - once	IA (Contractor through contract provisions)	Construction period
	pruned vegetation to be disposed of as authorized by the statutory bodies.		Disposal of cleared vegetation as approved by the statutory authorities (area cleared in m <sup>2</sup> )	Use or intended use of vegetation as approved by the statutory authorities – once per site	IA (Contractor through contract provisions)	Construction period	
24	Wood/ vegetation harvesting	Loss of vegetation and deforestation	Construction workers prohibited from harvesting wood in the project area during their employment, (apart from locally employed staff continuing current legal activities)	Illegal wood /vegetation harvesting (area in m², number of incidents reported)	Complaints by local people or other evidence of illegal harvesting – every 2 weeks	IA (Contractor through contract provisions)	Construction period
25	Surplus earthwork/soil	Runoff to cause water pollution, solid waste disposal	Soil excavated from tower footings/ substation foundation disposed of by placement along roadsides, or at nearby house blocks if requested by landowners	Soil disposal locations and volume (m³)	Acceptable soil disposal sites – every 2 weeks	IA (Contractor through contract provisions)	Construction period
26			Borrow area sitting (area of site in m <sup>2</sup> and estimated volume in m <sup>3</sup> )	Acceptable soil borrow areas that provide a benefit - every 2 weeks	IA (Contractor through contract provisions)	Construction period	
		Water pollution	Construction activities involving significant ground disturbance (i.e. substation land forming) not	Seasonal start and finish of major earthworks(P <sup>H</sup> ,	Timing of major disturbance activities –prior to	IA (Contractor through	Construction period

Claus e No.	Project activity/ stage	Potential Impact	Proposed mitigation measures	Parameter to be monitored	Measurement & frequency	Institutional responsibility	Implementation schedule
			undertaken during the monsoon season	BOD/ COD, Suspended solids, others)	start of construction activities	contract provisions)	
27	Site clearance	Vegetation	Tree clearances for easement establishment to only involve cutting trees off at ground level or pruning as appropriate, with tree stumps and roots left in place and ground cover left undisturbed	Ground disturbance during vegetation clearance (area, m <sup>2</sup> ) Statutory approvals	Amount of ground disturbance – every 2 weeks  Statutory approvals for tree clearances – once for each site	IA (Contractor through contract provisions)	Construction period
28	Substation foundation/Towe r erection disposal of surplus earthwork/fill	Waste disposal	Excess fill from substation/tower foundation excavation disposed of next to roads or around houses, in agreement with the local community or landowner.	Location and amount (m³)of fill disposal	Appropriate fill disposal locations – every 2 weeks	IA (Contractor through contract provisions)	Construction period
29	Storage of chemicals and materials	Contamination of receptors (land, water, air)	Fuel and other hazardous materials securely stored above high flood level.	Location of hazardous material storage; spill reports (type of material spilled, amount (kg or m³) and action taken to control and clean up spill)	Fuel storage in appropriate locations and receptacles – every 2 weeks	IA (Contractor through contract provisions)	Construction period
30	Construction schedules	Noise nuisance to neighbouring properties	Construction activities only undertaken during the day and local communities informed of the construction schedule.	Timing of construction (noise emissions, [dB(A)]	Daytime construction only – every 2 weeks	IA (Contractor through contract provisions)	Construction period
31	Provision of facilities for construction workers	Contamination of receptors (land, water, air)	Construction workforce facilities to include proper sanitation, water supply and waste disposal facilities.	Amenities for Workforce facilities	Presence of proper sanitation, water supply and waste disposal facilities	IA (Contractor through contract	Construction period

Claus e No.	Project activity/ stage	Potential Impact	Proposed mitigation measures	Parameter to be monitored	Measurement & frequency	Institutional responsibility	Implementation schedule
					<ul><li>– once each new facility</li></ul>	provisions)	
32	Influx of migratory workers	Conflict with local population to share local resources	Using local workers for appropriate asks	Avoidance/reduction of conflict through enhancement/augmentation of resource requirements	Observation & supervision—on weekly basis	IA (Contractor through contract provisions)	Construction period
33	Lines through farmland	Loss of agricultural productivity	Use existing access roads wherever possible  Ensure existing irrigation facilities are maintained in working condition  Protect /preserve topsoil and reinstate after construction completed  Repair /reinstate damaged bunds	Usage of existing utilities Status of existing facilities Status of facilities (earthwork in m³) Status of facilities	Complaints received by local people /authorities - every 4 weeks	IA (Contractor through contract provisions)	Construction period
		Social inequities	etc after construction completed  Land owners/ farmers compensated for any temporary loss of productive land as per existing regulation.	(earthwork in m³)  Process of Crop/tree compensation in consultation with forest dept.(for timber yielding tree) and Horticulture deptt.(for fruit bearing tree)	Consultation with affected land owner prior to implementation and during execution.	IA	During construction
34	Uncontrolled erosion/silt runoff	Soil loss, downstream siltation	Need for access tracks minimised, use of existing roads.  Limit site clearing to work areas	Design basis and construction procedures (suspended solids	Incorporating good design and construction management	IA (Contractor through contract	Construction period

Claus e No.	Project activity/ stage	Potential Impact	Proposed mitigation measures	Parameter to be monitored	Measurement & frequency	Institutional responsibility	Implementation schedule
			Regeneration of vegetation to stabilise works areas on completion (where applicable)  Avoidance of excavation in wet season  Water courses protected from siltation through use of bunds and sediment ponds	in receiving waters; area re-vegetated in m <sup>2</sup> ; amount of bunds constructed [length in meter, area in m <sup>2</sup> , or volume in m <sup>3</sup> ])	practices – once for each site	provisions)	
35	Nuisance to nearby	Losses to neighbouring	Contract clauses specifying careful construction practices.	Contract clauses	Incorporating good construction	IA (Contractor	Construction period
	properties	land uses/ values	As much as possible existing access ways will be used	Design basis and layout	Incorporating good design	through contract	
			Productive land will be reinstated following completion of construction	Reinstatement of land status (area affected, m <sup>2</sup> )	Consultation with affected parties – twice –	provisions)	
		Social inequities	Compensation will be paid for loss of production, if any.	Implementation of Tree/Crop compensation (amount paid)	Consultation with affected parties – once in a quarter	IA	Prior to construction
36	Flooding hazards due to construction impediments of natural drainage	Flooding and loss of soils, contamination of receptors (land, water)	Avoid natural drainage pattern/ facilities being disturbed/blocked/ diverted by ongoing construction activities	Contract clauses (e.g. suspended solids and BOD/COD in receiving water)	Incorporating good construction management practices-once for each site	IA (Contractor through contract provisions)	Construction period
37	Equipment submerged under flood	Contamination of receptors (land, water)	Equipment stored at secure place above the high flood level(HFL)	Store room level to be above HFL (elevation difference in meters)	Store room level as per flood design-once	IA	Construction period
38	Inadequate siting of borrow areas (quarry areas)	Loss of land values	Existing borrow sites will be used to source aggregates, therefore, no need to develop new sources of aggregates	Contract clauses	Incorporating good construction management practices – once	IA (Contractor through contract	Construction period

Claus e No.	Project activity/ stage	Potential Impact	Proposed mitigation measures	Parameter to be monitored	Measurement & frequency	Institutional responsibility	Implementation schedule
39	Health and safety	Injury and sickness of workers and members of the public	Safety equipment's (PPEs) for construction workers  Contract provisions specifying minimum requirements for construction camps  Contractor to prepare and implement a health and safety plan.	Contract clauses (number of incidents and total lost-work days caused by injuries and sickness)	for each site  Contract clauses compliance – once every quarter	provisions)  IA (Contractor through contract provisions)	Construction period
40	Inadequate construction stage monitoring	Likely to maximise damages	Contractor to arrange for health and safety training sessions  Training of environmental monitoring personnel	Training schedules	Number of programs attended by each person –	IA	Routinely throughout construction
	env repo of		Implementation of effective environmental monitoring and reporting system using checklist of all contractual environmental requirements	Respective contract checklists and remedial actions taken thereof.	once a year  Submission of duly completed checklists of all contracts for each site - once		period
			Appropriate contact clauses to ensure satisfactory implementation of contractual environmental mitigation measures.	Compliance report related to environmental aspects for the contract	Submission of duly completed compliance report for each contract – once		
	tion and Maintena						
41	Location of line towers/poles and overhead/ underground line alignment & design	Exposure to safety related risks	Setback of dwellings to overhead line route designed in accordance with permitted level of power frequency and the regulation of supervision at sites.	Compliance with setback distances ("as-built" diagrams)	Setback distances to nearest houses – once in quarter	DPN	During operations
42	Line through identified bird	Injury/ mortality to	Avoidance of established/identified migration path (Birds &	Regular monitoring for any incident of	No. of incidents- once every month	DPN	Part of detailed siting and

Claus e No.	Project activity/ stage	Potential Impact	Proposed mitigation measures	Parameter to be monitored	Measurement & frequency	Institutional responsibility	Implementation schedule
	flyways, migratory path	birds, bats etc due to collision and electrocution	Bats). Provision of flight diverter/reflectors, elevated perches, insulating jumper loops, obstructive perch deterrents, raptor hoods etc., if applicable	injury/mortality			alignment survey /design and Operation
43	Equipment submerged under flood	Contamination of receptors (land, water)	Equipment installed above the high flood level (HFL) by raising the foundation pad.	Substation design to account for HFL ("as-built" diagrams)	Base height as per flood design – once	DPN	During operations
44	Oil spillage	Contamination of land/nearby water bodies	Substation transformers located within secure and impervious sump areas with a storage capacity of at least 100% of the capacity of oil in transformers and associated reserve tanks.	Substation bunding (Oil sump) ("as- built" diagrams)	Bunding (Oil sump) capacity and permeability - once	DPN	During operations
45	SF <sub>6</sub> management	Emission of most potent GHG causing climate change	Reduction of SF6 emission through awareness, replacement of old seals, proper handling & storage by controlled inventory and use, enhance recovery and applying new technologies to reduce leakage	Leakage and gas density/level	Continuous monitoring	DPN	During Operations
46	<u> </u>		Usage of appropriate technologies (lost work days due to illness and injuries)	Preparedness level for using these technologies in crisis – once each year	DPN	Design and operation	
	operations		Safety awareness raising for staff.  Preparation of fire emergency action plan and training given to staff on implementing emergency action plan	Training/awareness programs and mock drills	Number of programs and percent of staff /workers covered – once each year		

Claus e No.	Project activity/ stage	Potential Impact	Proposed mitigation measures	Parameter to be monitored	Measurement & frequency	Institutional responsibility	Implementation schedule
			Provide adequate sanitation and water supply facilities	Provision of facilities	Complaints received from staff /workers every 2 weeks		
47	Hazards mortality to staff and public technologies to minimise hazards		Usage of appropriate technologies (number of injury incidents, lost work days)	Preparedness level for using these technology in crisis – once a month	DPN	Design and Operation	
			Security fences around substations	Maintenance of fences	Report on maintenance – every 2 weeks		
			Barriers to prevent climbing on/dismantling of transmission	Maintenance of barriers			
			Maintenance of warning signs				
			Electricity safety awareness raising in project areas	Training /awareness programs and mock drills for all concerned parties	Number of programs and percent of total persons covered – once each year		
48	Operations and maintenance staff skills less than acceptable	Unnecessary environmental losses of various types	Adequate training in O&M to all relevant staff of substations & transmission/ distribution line maintenance crews.  Preparation and training in the use of O&M manuals and standard operating practices	Training/awareness programs and mock drills for all relevant staff	Number of programs and percent of staff covered – once each year	DPN	Operation
49	Inadequate periodic environmental monitoring.	Diminished ecological and social values.	Staff to receive training in environmental monitoring of project operations and maintenance activities.	Training/awareness programs and mock drills for all relevant staff	Number of programs and percent of staff covered – once	DPN	Operation

Claus e No.	Project activity/ stage	Potential Impact	Proposed mitigation measures	Parameter to be monitored	Measurement & frequency	Institutional responsibility	Implementation schedule
50	Eminorat	D-1	D	D	each year	DDM	Outstations
50	Equipment specifications and design parameters	Release of chemicals and gases in receptors (air, water, land)	Processes, equipment and systems using chlorofluorocarbons (CFCs), including halon, should be phased out and to be disposed of in a manner consistent with the requirements of the Govt.	Process, equipment and system design	Phase out schedule to be prepared in case still in use – once in a quarter	DPN	Operations
51	Transmission/ distribution line maintenance	Exposure to electromagneti c interference	Transmission/ distribution line design to comply with the limits of electromagnetic interference from overhead power lines	Required ground clearance (meters)	Ground clearance - once	DPN	Operations
52	Uncontrolled growth of vegetation	Fire hazard due to growth of tree/shrub /bamboo along RoW	Periodic pruning of vegetation to maintain requisite electrical clearance.  No use of herbicides/ pesticides	Requisite clearance (meters)	Assessment in consultation with forest authorities - once a year(premonsoon/postmonsoon	DPN	Operations
53	Noise related	Nuisance to neighbouring properties	Substations sited and designed to ensure noise will not be a nuisance.	Noise levels {dB(A)}	Noise levels at boundary nearest to properties and consultation with affected parties if any - once	DPN	Operations

# 1. Project Context

- India's North East Region (NER) stretches across the eastern foothills of the Himalayan mountain range and is comprised of seven states including Assam, Manipur, Meghalaya, Mizoram, Nagaland, and Tripura. Geographically the region is connected to the other parts of the country through a small "chicken neck" corridor in the State of West Bengal. With a total population of 45.6 million (2011 census), the sparsely populated NER accounts for about 3.7 percent of India's total population and covers 7.9 percent of India's total geographical area. The vast majority of the region's population lives in rural areas, accounting for 82 percent of the total population as against compared to the national average of 69 percent (2011). A large part of the NER is hilly and, recognized as one of the globe's biodiversity hotspots. Forests cover over 2/3rd of the area, twice exceeding the policy target of 33%. This sparsely populated region is characterized by extraordinary ethnic, cultural, religious and linguistic diversity, with more than 160 Scheduled Tribes (out of 630 in the country) comprising over 400 distinct sub tribal groups, and a large and diverse non-tribal population as well.
- 2 The North Eastern Region (NER) in India is endowed with rich energy resources but faces significant bottlenecks in electricity access and availability levels. The per capita power consumption in NER is one-third of the national average. The region has a shortfall of about 500MW installed capacity against peak demand of about 1950 MW. No significant generation capacity has been added in the recent past. Therefore, inadequate power supply continues a critical constraint to sustainable growth and economic development in the NER. Some states are generally not able to draw even their allocated share of power from the Central Generating Stations (CGS) through the grid due to poor/inadequate intra/interstate transmission and distribution network and no capacity addition towards transmission/distribution power system not done due to fund constraints. The transmission and distribution (T&D) losses are also quite high (up to 50%) across most of the States as a large number of remote hilly areas are connected through long low tension lines, resulting in low voltages and poor quality of power at consumer end. While generation capacity addition of about 4000 MW program over present installed capacity is already underway, adequate transmission and distribution infrastructure to transmit and distribute this power to consumers within the North-Eastern States is the need of the day.
- In order to create/ augment proper infrastructure of T&D in NER keeping in mind future requirement, the Government of India (GoI) has drawn a "Composite scheme for transmission and distribution (T&D) in NER" capable of delivering adequate power to most consumers with

reliability, aiming to improve the inter-state and intra-state transmission and sub-transmission infrastructure and reduce system losses in all the NER states. This in background, GoI has approached the World Bank to provide US\$ 1500 million of IBRD funding support to a portion of the scheme christened: "NER Power System Improvement Project (NERPSIP)". The investments are proposed to be made in three different tranches, each being US\$ 500 million. The key objectives include strengthening, augmentation of the intra-state and interstate transmission and distribution schemes (up to 33kV) and undertake capacity building initiatives across six NER States of Assam, Manipur, Mizoram, Meghalaya, Tripura and Nagaland. Ministry of Power (MoP), GoI has appointed POWERGRID, the CTU, as Implementing Agency for the Project in six North Eastern States. However, the ownership of the assets shall be with the respective State Governments/State Utilities, which upon progressive commissioning shall be handed over to them for taking care of Operation and Maintenance of Assets at their own cost.

- The first tranche under the NERPSIP would be implemented over a seven year period (2014-2021) and has two major components, namely:
  - Priority investments for strengthening of intra-state transmission and distribution systems;
  - Technical Assistance for Institutional Strengthening and Capacity Building of power utilities and departments.

### 1.1 State Specific Details – Nagaland

The State of Nagaland is spread over an area of about 16,579 sq. km with a population of more than 19.80 lakhs. The State of Nagaland faces significant bottlenecks in electricity access and availability. The present per capita energy consumption is of the order of 218 units (kWh) against the regional per capita consumption of about 258 units and national per capita consumption of about 779 units. DPN has generation capacity of 24 MW at Likimro Hydro Power Project of its own. Other mini hydel plants under the state sector are DuilumRoi stage I (0.54 MW), DuilomRoi stage II (0.2 MW), Telangsao (0.6 MW), Lang (1 MW) summing up to 26.34 MW. Apart from these sources of generation the remaining power requirements for DPN is met through its share from Central Sector Power generation and power purchases from electricity traders/other sources, which is wheeled through the PGCIL network of North Eastern Region. The present average peak demand of the State stands at 120 MW which is again restricted to 80 MW due to infrastructural constraints especially in the Transmission and Distribution networks.

Besides this, the present Intra-State transmission system of the State is quite old & weak and is unable to cater to the growing power requirements of the State. Although the present T&D system covers many areas of the State, it is inadequate in its reach and due to non-availability of redundant T&D system, outage of any transmission system element results in long term power shortages making the system highly unreliable. Besides, some of the network elements have undergone long term outage due to break-down. Therefore, it has become essential to address the above situation through remedial measures in the transmission and distribution (T&D) system. Accordingly, phasewise strengthening of transmission & sub-transmission system has been proposed. The Power Map of Nagaland indicating the existing and proposed T&D network is placed in Figure-1.1. Summary of subprojects to be implemented in the State in Tranche-1 under NERPSIP along with capacity addition and cost is shown in Table-1.1 below.

TABLE- 1.1: SUMMARY OF SUBPROJECTS IN TRANCHE- I UNDER NERPSIP

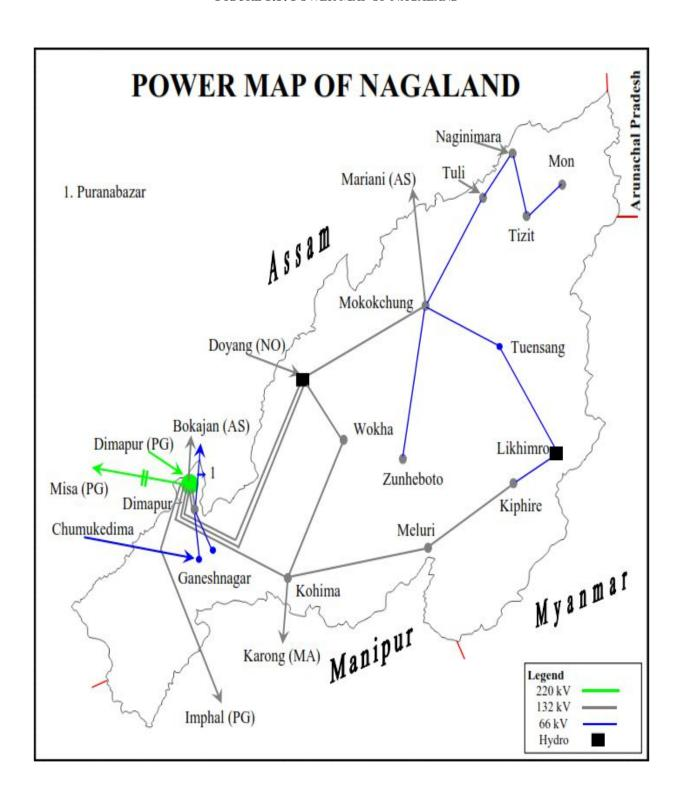
Sl. No.	Name of the subproject	Quantity (Nos.)	Capacity Addition (Km/MVA)	Estimated Cost* (in Millions)
1.	220/132 kV Transmission lines	7	376 km.	
2.	220/132/33kV substations (New/Augmentation)	10	245 MVA	5811.20
3.	33 kV Distribution lines	11	76.5 km.	1483.00
4.	33/11kV substations <sup>8</sup> (New)	10	190 MVA	

<sup>\*</sup>The estimated cost includes consultancy fees, contingencies and IDC

The prime objective of the project/subprojects is to improve the power sector in the State of Nagaland and capacity building to achieve sustainable development in the long term. The Project is expected to facilitate connection to remote/virgin area, to enhance the capacity & reliability of the system, to improve voltage profile & to reduce losses and ultimately to enhance satisfaction for all categories of consumers which in turn will spur growth & overall development in the whole State.

<sup>&</sup>lt;sup>8</sup> The substation of 33/11 kV is installed for stepping down the voltage from 33 kV to 11 kV level to facilitate its further transmission to distribution network for its logical use by consumers after further stepping down to 433 V level. The electrical installations in the said substation comprises of transformers, breakers, capacitors etc. and other protection/controlling devices to ensure required power flow".

FIGURE 1.1: POWER MAP OF NAGALAND



# 2. Environment and Social Context – Nagaland

- 8 Environment and Social Policy and Procedures Framework (ESPPF): As the DPN is contemplating major expansion and augmentation of its transmission & distribution network in near future by implementing projects with the help/grant from GoI and Multilateral Funding Agencies like the World Bank, ADB etc., DPN attaches high significance towards managing environment and social issues and the associated concerns. In this context, POWERGRID, with proven credentials in management of environmental and social issues of large number of power transmission projects both within and outside the country has been mandated to assist DPN in preparation of the Environment and Social Policy and Procedures Framework (ESPPF).
- The DPN's ESPPF is based on POWERGRID's ESPP with updation/ incorporation of state specific requirements/processes including central legislations after extensive review and gap analysis with active participation/support of DPN officials and field verifications. The ESPPF of DPN assimilates environmental and social management procedures into its normal functioning and also layout management procedures and protocol to address them. It outlines DPN's commitment to deal with environmental and social issues relating to its transmission & distribution projects with a framework for identification, assessment and management of environmental and social concerns at both organizational as well as project levels. Thus, it enables DPN:
  - To establish clear procedures and methodologies for the environmental and social screening, planning, review, approval and implementation of subprojects to be financed under the Project;
  - To specify appropriate roles and responsibilities, and outline the necessary reporting procedures, for managing and monitoring environmental and social concerns related to subprojects;
  - To determine the training, capacity building and technical assistance needed to successfully implement the provisions of the ESPPF;
  - To ensure adequate financial provisions to meet the management measures to be undertaken to mitigate the impacts.

# **DPN's Environment & Social Policy Statement**

DPN is fully aware of the rich natural resource and religious, social practice and customary laws and procedures of Nagaland and aspires to fulfill its commitments towards sustainable development through early identification, assessment and avoidance of the environmental and social and cultural issues at both planning and implementation and operational phases. It is also committed to comply with all statutes, customary laws, religious and social practice by following a principle of avoidance, minimization and mitigation of residual issues with complete transparency and due social responsibility.

DPN also believes that the ESPPF is dynamic and living document, which shall be further upgraded in light of the experiences gained from field implementation and other relevant factors while mainstreaming the environmental and social concerns in its corporate functioning.

# 2.1 Approach/ Methodology

- The ESPPF has been prepared following a region/ state specific environmental and social assessments which involved generating information through both primary and secondary sources including consultations and library research. The methodology adopted to identify the potential environment and social impacts is based on experience gained from implementation of similar projects and baseline assessments of work activities anticipated in this proposed project. The methodology takes in to account wide range of receptors;
  - Physical & chemical environment (e.g. water, soil, etc.);
  - Biological environment (forest, animals, birds, etc.); and
  - Communities, social groups and individuals (loss of land, loss of agricultural production, tribal, vulnerable groups (women and backward classes), socio-economic condition, health and safety risks).
- The basic approach broadly involved following;
  - Review of environment & social baseline information from secondary sources;
  - Review of existing national & state specific legislations and policy and guidelines of multilateral agencies;
  - Review of project related documents; and
  - Stakeholders' consultations.

# 2.2 Consultation/ Participation

Consultations with key stakeholders including local, state, regional, central government entities and key ministries at the state level and central level as well as with World Bank officials were undertaken to know views and concerns about environmental and social issues /concerns of the project. This activity ensured appropriate participation and gathering views from the environment and social perspective of all the stakeholders' which is integrated in this ESPPF to be adopted during different stages of the project implementation. A detailed analysis of stakeholder consultations is presented in **Chapter-4**.

# 2.3 Structure of the Report

Chapter 1 & 2 provide the context from a regional, state and project level social and environmental scenarios as well as approach and methodology adopted for conducting assessments and preparing ESPP. Chapter 3 presents an overview of Nagaland State in respect of its social, economic, cultural, environment, infrastructure and administrative fronts. Stakeholder Analysis is presented in Chapter-4. While Chapters 1-3 lays foundation to both social and environmental front, subsequently, Chapters 5 and 6 deal with issues, impacts and measures thereof in respect of social and environmental aspects. Integrating social and environmental management into the overall project cycle is made in the next chapter i.e. Ch-7. The remaining Chapters (i.e. Chapters 8-12) deal with implementation arrangements, capacity building, grievance redressal mechanism, monitoring & evaluation and budget. Chapter 13 presents the Stakeholders Consultation.

# 3. Nagaland- An overview

- Nagaland is located in the extreme northeast of India consisting of a narrow strip of hilly area running from the northeast to the southwest, which is located in the northern extension of the ArakanYoma ranges of Myanmar. It lies between latitudes of 25°6′ N and 27°4′ N and the longitudes of 93°20′ E and 95°15′ E and has geographic area of 16,579 sq. km. It is bounded by Assam in the West, Myanmar (Burma) on the east, Arunachal Pradesh and part of Assam on the North & West and Manipur in the South. The altitude ranges from 194 m to 3,048 m above sea level. The state is connected by both rail and road. The broad gauge railway connection to Dimapur links the state to to the rest of the country. Commercial flights also operate form Dimapurt o Kolkata and Delhi. The different parts of the state is also connected by 370 km of national highways and 1094 kms of state highways The important national highways through the state include NH 61, NH 29, NH 36, NH 150 and NH 155 to the which connect Kohima, Dimapur, Mokokchung, Jessami and the adjoining states.
- Geographically, the State largely has vast undulating terrain and hilly landscape and some low lying areas giving rise to a very conducive climate with presence of perennial water and moisture for truly rich variety of flora and fauna and also agriculture. About one-sixth of Nagaland is under the cover of tropical and sub-tropical evergreen forests. The state is reported to have potential for oil & gas though minimal exploration has taken place in the state. A detailed overview of the State is placed in **Annexure-1**.

# 3.1 History

The Naga's have distinct traditional customs and have always wanted the governance to be in accordance to the traditional customs and practice. After the independence of India in 1947, the area remained a part of the province of Assam. The 13<sup>th</sup> Amendment Bill of the Constitution and the Nagaland State Bill was formally adopted in September, 1962 leading to the formation of the state of Nagaland. The 13<sup>th</sup> Constitution Amendment added one Article to the constitution of India which was termed as Article 371A. This ensured the creation of the Nagaland state and made certain special provisions for the protection of the customary laws and religious beliefs of the Naga people. The Article 371 A laid down that no Act of Parliament in respect of - religious or social practices, customary law and procedure, administration of civil and criminal justice involving decisions according to Naga customary law, ownership and transfer of land and its resources would be applicable unless it is approved by the state legislature.

#### 3.2 Governance and Administration

The State of Nagaland has been divided into 11 districts. These are: Dimapur, Kiphire, Kohima, Longleng, Mokokchung, Mon, Peren, Phek, Tuensang, Wokha and Zunheboto. The state capital is Kohima. Following **Table 3.1** depicts administrative setup of Nagaland. Most of the villages in Nagaland, are like little republics governed by their democratically elected Village Councils. The village councils determine the need for housing, sustenance and allotment of land management of community forests etc. It also lays down rules for the management of the community forests. The rights of the Village Council are absolute and their decisions are seldom questioned by the members of the community.

TABLE 3.1: ADMINISTRATIVE SETUP IN NAGALAND

Sl. No.	District	District Headquarters	Blocks			
1	Mon	Mon	Chen, Aboi, Angjangyang, Mon, Phomching, Tizit, Tobu, Wakching			
2	Mokokchung	Mokokchung	Changtongya, Chuchuyimlang, Kubolong, Longchem, Mangkolemba, Ongpangkong South, Ongpangkong North, Tsurangkong, Tuli			
3	Zunheboto	Zunheboto	Akuluto, Akuhaito, Ghathashi, Sataka, Suruhoto, Satoi, Tokiye, Zunheboto			
4	Wokha	Wokha	Bhandari, Chukintong, Changpang, Sanis, Ralan, Wokha, Wozhuro-			
5	Dimapur	Dimapur	Dhansiripar, Aghunaqa, Chumukedima, Kuhuboto, Medziphema, Niuland			
6	Phek	Phek	Kikruma, Meluri, Pfutsero, Phek, Sekruzu			
7	Tuensang	Tuensang	Tuensang, Chare, Chessore, Kiphrie, Longkhim, Tamlu, Longleng, Noklak, Noksen, Pungru, Samator, Sitimi, Thonoknyu			
8	Longleng	Longleng	Longleng, Sakshi, Tamlu			
9	Kiphire	Kiphire	Khonsa, Kiphire, Longmatra, Pungro, Sitimi			
10	Kohima	Kohima	Chiephobozou, Jalukie, Jakhama, Kohima, Tseminyu			
11	Peren	Peren	Athibung, Jalukie, Peren, Tening			

# 3.3 Demographic Profile

According to Census 2011, Nagaland has population of 19,78,502 Lakhs. Total male and female are 10,24,649 and 9,53,853 respectively. The population of Nagaland forms 0.16 percent of India in 2011. Literacy rate in Nagaland has seen upward trend with the literacy rate improving from

66.59 in 2001 to 79.55 percent in 2011 as per the census. The male literacy stands at 82.75 percent while female literacy is at 70.01 percent. Population density in Nagaland is 119 per sq km which is much lower than national average 382 per sq km. Also sex Ratio in the state is 931 which is also below national average of 940. The overall population of the State from 2001 to 2011 has shown a downward trend (-0.47%) as per Census 2011. However, an increasing trend in urban population from 17.22% to 28.86% has been reported in the last decade. The demographic profile of the state is presented in **Table 3.2**.

**TABLE 3.2: DEMOGRAPHIC PROFILE** 

Sr. No.	District	Population	Male	Female	Sex Ratio	Literacy (%)	Population Density
1	Dimapur	378811	197394	181417	919	84.79	409
2	Kohima	267988	138966	129022	928	85.23	183
3	Mon	250260	131753	118507	899	56.99	140
4	Tuensang	196596	101933	94663	929	73.08	78
5	Mokokchung	194622	101092	93530	925	91.62	121
6	Wokha	166343	84505	81838	968	87.69	102
7	Phek	163418	83743	79675	951	78.05	81
8	Zunheboto	140757	71217	69540	976	85.26	112
9	Peren	95219	49714	45505	915	77.95	58
10	Kiphire	74004	37830	36174	956	69.54	65
11	Longleng	50484	26502	23982	905	72.17	90

Source: Census of India, 2011

The Naga people are a conglomeration of several tribes, have similar cultures and traditions. As of 2012, the State of Nagaland officially recognized some Naga tribes. The Naga tribes constitute about 86% of the population. In addition, some other Naga tribes occupy territory in the contiguous adjoining states of Manipur, Assam, and Arunachal Pradesh, India; and across the border in Burma. The Naga speak various distinct Tibeto-Burman languages, including Lotha, Angami, Pochuri, Ao, Poula (Poumai Naga), Inpui, Rongmei (Ruangmei), Tangkhul, Thangal, Maram, and Zeme. In addition, they have developed Nagamese Creole, which they use between tribes and villages, which each have their own dialect of language.

# 3.4 Land, Agriculture and Forests

- Geographically, the State largely has vast undulating terrain and hilly landscape and some low lying areas giving rise to a very conducive climate with presence of perennial water and moisture for truly rich variety of flora and fauna and also agriculture. About 70% of the population depends on agriculture. Rice is the staple food and occupies about 70% of the total cultivated area, consisting about 75% of the total food grain production. Other important crops include corn, millets, pulses, tobacco, oilseeds, sugarcane and potato. According to the State Human Development Report 2004, 90 percent of area under agricultural cultivation in Nagaland is under Jhum cultivation. In this state 6.3 lakh hectare of land is used for shifting cultivation involving 1, 16,046 families 9.
- Since the topography is interlocked with mountains in Nagaland, cultivable land is the most valued form of property for its economic, political and symbolic significance. It is a productive, wealth-creating and livelihood sustaining asset. Traditionally and up to the present, the land of most Naga tribes is classified broadly into primary or agricultural land and reserved land. The reserved land consists of (i) land kept for public purposes including forest land under the control of the village council. (ii) Clan or khel land used by clan members (iii) Inherited or acquired privately owned land.
- In Nagaland, the land is owned either by the village community as a whole or by a clan within the village or by individuals. There are no records for conferring upon such ownership rights but the individuals rights are exclusively determined by tradition which is also referred to as customary laws. These Customary Laws are un-codified, and yet very effectively applied and interpreted by the traditional Village Councils in the event of any dispute. Thus, the land holding pattern in the state of Nagaland is unique, most of the land (more than 88%) is owned by the community. To establish individual land holdings in the state is an arduous task. Clan or community lands are allocated to willing individuals for cultivation.
- Naga society is based on patrilineal descent; hence children take their social identity from their father and are placed in his agnatic group and familial unit. A female child's membership of her father's agnatic unit is neither permanent nor complete. In Naga societies, property is inherited by the male heirs and transmitted through them. They have legal rights in ancestral property. The women have no share in such inheritance although acquired properties can be gifted to daughters also. Forest Land can also belong to individual, clan or village.

.

<sup>&</sup>lt;sup>9</sup> Shifting cultivation in North East India by R.S Tripathi and S.K Banik

Forest cover constitutes 78.68 % <sup>10</sup> of the total area of this State. However, the recorded forest area of Nagaland which is under the ownership of State is just 11.7% <sup>11</sup> while the remaining forest cover are thus under clan or individual ownership. The forest cover map and district wise forest cover of Nagaland is presented in **Figure 3.1** and **Table 3 3**. The provision of the Forest Conservation Act is only applicable to the forest areas under state ownership as per a circular issued by GoN. Forest of Nagaland is classified into six forest type group viz. Tropical Wet Evergreen, Tropical Semi-evergreen; Sub-Tropical Broad-leaf Wet Hill, Subtropical Pine, Montane Wet Temperate and Temperate forest where about 50% of forests are Tropical Moist Deciduous (47.43%) followed by Tropical Broad leaf Hill forest (15.56%). Tuensang district has largest area of Very Dense forest while Mon District has the least density of forest and most of it is open forest.

**TABLE 3-3: DISTRICT WISE FOREST COVERS** 

District	Geographical Area (sq. km.)	Very Dense Forest (sq. km.)	Moderately Dense Forest (sq. km.)	Open Forest (sq. km.)	Total (sq. km.)	Percent of Geographic Area (%)
Dimapur	758	0	75	325	427	56.33
Kohima Peren*	3283	289	1136	1472	2897	88.24
Mokokchung	1615	6	519	835	1360	84.21
Mon	1786	32	451	720	1203	67.36
Phek	2026	276	652	764	1692	83.51
Tuensang Kiphire* Longleng*	4228	609	1027	1490	3126	73.94
Wokha	1628	1	491	862	1354	83.17
Zunheboto	1255	85	385	515	985	78.49
Grand Total	16579	1298	4736	7010	13044	78.68

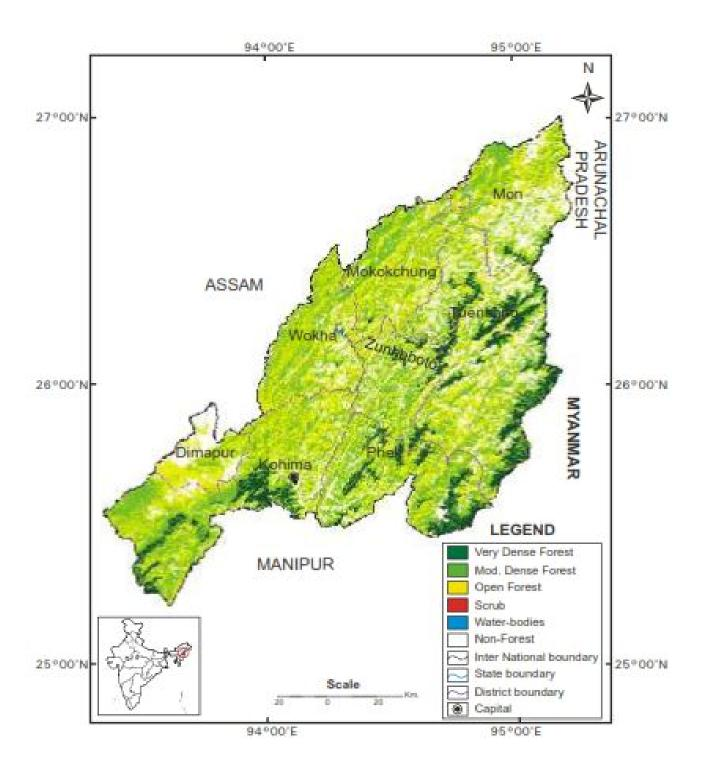
Source: State Forest Report, 2013; \* These districts are recently carved out

Thus, 90% of the forest in Nagaland is governed by private (individual or communities). These forests are mainly individual forest, village forest, group of village forests, restricted forest, sacred forests etc. Village committee or village council manages and protects these forests. Sometime forest committee is formed within the village council to manage village forests. These committees mainly regulate tree cutting, indiscriminate cattle grazing and any other prohibited work as laid down by the committee

<sup>10</sup> fsi.nic.in/cover\_2013/sfr\_forest\_cover.pdf

<sup>&</sup>lt;sup>11</sup> http://nagaforest.nic.in/Statistics.htm, as on 31.01.2001





#### 3.5 Protected Areas & Wetlands

Wildlife Sanctuary

The state is also endowed with a wide range of flora and fauna. There are four protected areas covering a total of 222.35 sq.km which is 1.34% of total geographical area of the State. Lists of protected area including its size, location and important habitat are presented in (**Table-3.4**).

National Park/ Sl. Area Wildlife District **Important Habitats** No. (sq. km.) Sanctuary White-winged Duck, Rufous-necked Hornbill, Intanki National 202.02 Peren Park Grey Sibia, common pheasant and black star Fakim Wildlife Blyth's Tragopan, Hume's Pheasant, Rufous-2 6.4 **Kiphire** Sanctuary necked Hornbill, Grey Sibia 9.23 Kohima Blyth's Tragopan, Chevron-breasted Babbler, Puliebadze Wildlife Sanctuary Dark-rumped Swift, Striped Laughingthrush, Brown-capped Laughingthrush, Streak-throated Barwing, Grey Sibia, White-naped Yuhina Sambar Deer, Spotted Deer and Barking Deer. 4 Rangapahar 4.7 Mon

TABLE 3.4: PROTECTED AREAS IN NAGALAND

There are also nine Important Bird Area (IBA) sites (**Table- 3. 5**) in the State. Important bird species in Nagaland includes Blythe's Tragopan, Dark-rumped Swift, Chevron-breasted Babbler, Striped Laughingthrush, Brown-capped Laughingthrush, Streak-throated Barwing, Grey Sibia, White-napedYuhina, Hume's Pheasant, Rufous-necked Hornbill, Beautiful Sibia, Pale-capped Pigeon, Wood Snipe, and Chevron-breasted Babbler etc. These birds are found not only in protected area and reserve forest but also in village forests. Amur falcon, a small raptor of the falcon family, is a passage migrant to Indian subcontinent. Nagaland in northeast India serves as a major stopover site for this species where it congregates in large numbers. The falcon, a pigeon sized bird descend to forested patches along the banks of the Doyang reservoir in Nagaland to roost at night.

TABLE 3.5: IMPORT	ANT BIRD AREA	IN NAGALAND
-------------------	---------------	-------------

Sl. No	Name of IBA Site	District	Area (sq. km)	Protection Status
1	Fakim and Saramati Area	Tuensang	300	Wildlife Sanctuary
2	Intanki	Dimapur, Kohima	202	National Park
3	Khonoma Nature Conservation	Kohima	25	Wild Life Sanctuary
4	Mount Paona	Kohima	30	Non officially protected

5	Mount Zanibu	Phek	40	Non-officially protected
6	Mount Ziphu	Phek	50	Non-officially protected
7	Pfutsero – Chizami	Pnek	10	Non-officially protected

Source: http://ibcn.in/wp-content/uploads/2011/12/33-793 812-Nagaland.pdf

- In addition to the protected area network, there are a total of 421 wetlands. These have been identified in the National Wetland Atlas of Nagaland. The important wetlands in the state are:
  - Doyang Lake located at a distance of 30 km from Wokha town and around 110 km away from Kohima. This man-made wetland is formed by putting a dam across the Doyangriver under the NEEPCO-Hydro-Electric project. The Lake covers an area of 15.2 sq km and shows significant changes in the water spread area.
  - Chathe Reservoir located about 20 km away from Dimapur town. It is constructed as a water supply project to Dimapur town by the Dept. of Public Health Engineering. This wetland covers 601 hectares.
  - Shilloi Lake located about 270 km away from Kohima and about 190 km from Phek towards the India- Myanmar border. This Natural Lake is just 0.11 sq km in area.
  - Part of Tizu River located about 230 km from Kohima near India- Myanmar border. This river and its tributaries serve as one of the major source of irrigation and is one of the main fishing potential zones in the State.

### 3.6 Economy

Nagaland is mainly an agricultural state. At current prices, Nagaland's net state domestic product (NSDP) is about INR 163.28 billion in 2013-14. Service sector accounts 70 percent of NSDP where agricultural sector accounts for about 27 percent of NSDP. However industrial sector accounts only 3 percent of NSDP. The state is provided institutional support through various central and state government agencies such as North East Council, Ministry of Development of North Eastern Region and Nagaland Industrial Development Council. Further, Nagaland offers excellent policy and fiscal incentives for agro-based and forest-based industries, horticulture, food processing, mining, tourism and the handlooms and handicrafts sectors.

#### 3.7 Power Scenario

DPN presently has a generation capacity of 26.34 MW from 4 hydro and mini hydro power stations viz. Likimro Hydro Power Project (24 MW) DuilumRoi stage I & II (0.54 MW and 0.2 MW

respectively), Telangsao (0.6 MW), Lang (1 MW) In addition to this, it has diesel based generating units of about 1.0 MW which is now used only during exigency. The present average peak demand of the State stands at 140 MW which is again restricted to 80 MW due to infrastructural constraints especially in the Transmission and Distribution networks. The per capita consumption of the State is only 218 kWh which is much below the national average of 779 kWh. As on March'13, DPN operates approximately 670 Circuit KMs (Ckm) of 132 kV & 66 kV AC transmission lines and 6 Nos. of 132/66 kV, 9 nos of 66/33 kV substations with transformation capacity of about 328.5 MVA. In distribution front, it operates over 19,923.63Ckm of 33 kV, 11KV & 440 V distribution lines and 74 nos. of 33/11 KV Transformers and various capacities of other LT transformers (DTs) with transformation capacity of more than 470 MVA. The ratio of HT to LT lines in Nagaland is 0.94 which is heavily skewed. The state is forced to maintain a high HT line length ratio owing to the hilly terrain and sparsely distributed population of the region. This distributed population not only increased the capital investment requirements of the state but also makes the maintenance and monitoring work very difficult.

The department also implements the central programs - Rajiv Gandhi Gramin Vidyut Vitaran Yojana (RGGVY) aimed at rural electrification; and the Restructured Accelerated Power Reforms Project aimed at reducing transmission and distribution losses. The department has also introduced single point metering and communitisation in rural as well as urban areas as a strategy to improve

#### 3.8 Road Ahead

- As the state strives to march ahead, the need for basic economic infrastructure assumes high significance. Geographical isolation can be countered only through modern, reliable, quick and cheap methods of communication and transport facilities. This will have to be coupled with other facilities such as power, telecommunications, banking institutions etc. Thus the economic infrastructural developments emerge as a perquisite for development and growth. One of the key basic requirements relate to 'power'.
- DPN recognizes that electricity plays an important role in the economic and social development of an economy. Performance of all important sectors, ranging from agriculture to commerce and industry as well as social sectors like health are largely depend on the desired availability of quality power. In fact, the consumption of electricity is an index of development for measuring the standard of living. The State has only one source of generation i.e. hydro. The state is endowed with natural sources potential for hydropower generation, without much damage to

environment. Peak demand of the State is 120 MW and average availability of power is 80 MW. There remains a shortfall to the tune of 40 MW which is being met from Central Generation Schemes. Efforts are underway not only to bridge the gap but also ensure that adequate power is made available in future for industry and other infrastructural development in order to enable boosting of State economy. To achieve such ambitious target/ goal, DPN has planned for major expansion and augmentation of its transmission and distribution network with sustainability and therefore, the ESPPF has been designed to identify, address, and mitigate any adverse environmental and social issues during project implementation. Details of proposed expansion/ augmentation of power system network in the State of Nagaland with the financial support amounting to about Rs. 695.31 Crores from GoI and The World Bank is placed at **Annexure-2**.

# 4. Stakeholder Analysis

- 35 The prime objective of the proposed investment is to strengthen the power sector in the State of Nagaland and capacity building to achieve sustainable development in the long term. The implementation of schemes with proposed investments are expected to facilitate power delivery to remote/virgin areas, to enhance the capacity & reliability of the system, to improve voltage profile & to reduce losses and ultimately to enhance satisfaction for all categories of consumers which in turn will spur growth & overall development in the whole State. The scheme is aimed to fulfill the above objectives in the following way:
  - To feed the remote or unconnected areas.
  - To meet the growing demand, both in domestic & industrial segments.
  - To improve reliability and quality of power through bi-furcation/trifurcation of existing 11kV very long overloaded feeders and connection of the different sections of 11 kV feeder/ line so formed to new substations.
  - To improve availability of power by augmenting the capacity of existing overloaded power transformers.
  - Reduction in technical losses due to improvement in voltage profile/power quality.
- Stakeholder's analysis has been undertaken to identify the issues and the concerns of various stakeholders who are supposed to be either directly or indirectly impacted/benefited or assume a position wherein they can have a significant role to play on project implementation. The Stakeholder's analysis has been carried out to identify existing relationship and also to understand the roles, responsibilities and relations of these stakeholders in context of shaping the environment and social issues with respect to proposed project. The details of the key stakeholders identified at various levels from national level up to village level and their issues & expectations with respect to proposed project has been provided in **Table 4.1.** The process of consultation with stakeholders involves formal and informal discussion. A wide range of issues were discussed with various stakeholders that might have environmental/ social concern. These are listed below.

TABLE 4.1: KEY STAKEHOLDERS AND THEIR EXPECTATIONS/ISSUES

No.	Levels	Key Stakeholders	Expectations and Issues
A	National Level	Government of India	Improvement of overall power scenario of State and
		Ministry of Power	timely implementation of project to achieve the intended objective.

No.	Levels	Key Stakeholders	Expectations and Issues
		World Bank	Strengthening of T&D networks of State & Capacity development of Utility and ensuring implementation of environment and social safeguards.
		POWERGRID	Would expect active support from state utility and other stakeholders for timely implementation of project with intended benefits like providing electricity supply to remote or unconnected area
В	Regional	DONER	Economic development of the North Eastern
	Level	NEC	region
С	State Level	Department of Power	Availability of land and other clearances for timely implementation projects.
			Capacity building activities to enable undertaking such projects on their own in future.
		Tribal Welfare Department	Ensuring protection of Naga customary laws, religious and social practice due to proposed intervention
			Proper implementation of welfare measures and policy initiatives as envisaged in the applicable legislation with structured and continuous consultation on project activities.
		State Forest Department	Protection of forest and protected areas, timely processing of approvals for utilization of forest land with minimum loss or implication to state forest
		Utilities like Water supply, PHE, Oil & gas, etc.	During implementation —coordination for timely shifting of utilities as necessary and secured power supply to enhance efficiency of their activities.
		State Legal Department	Ensuring that all the activities do take place as per the law of the land. Issuance of the proper guidelines and timely interpretations of the legalities, as appropriate.
		Local NGOs	Proper information dissemination at the local community level and act as watch dog to oversee implementation as per applicable legal provisions.
		Media	Coordination for information dissemination
D	District Level	District Administration  – Revenue Department	Project intervention would ensure requirement of minimum land area and affect minimum people as far as possible. Regular co-ordination/consultation between implementation agency and projected affected persons for early resolution of grievances & conflict management.
Е	Village Level	Village council heads,	Implementation of project in their area would create employment and increase business

No.	Levels	Key Stakeholders	Expectations and Issues
		members, etc.	opportunity to local and development of area though better accessibility of quality and reliable supply of power.
			Protection of right of the affected persons and early resolution of grievances during project implementation. Proper coordination and approvals for utilization/acquisition of land from village council and for carrying out other physical interventions in these areas as necessary.
		Informal groups	Local community leaders, elders, community groups, women groups etc be involved and consulted to address issues related to compensation, employment opportunity due to project activity and coordination as necessary.
		Women	Involvement in all consultation process and be made part of decision making related to project in their domain.
		Others	Ensuring recognition and protection of their institutions, property, social, cultural, religious values and practices

# 5. Issues, Impacts & Management Measures - Social

- Key social/institutional issues emanating from stakeholder analysis relate to the following:
  - Securing/Alienation land for substation;
  - Temporary damages to land, crops, trees or structures during construction;
  - Community participation during project cycle i.e. planning, implementation and operation
  - Health and Safety risk including HIV/AIDS
  - Locals, Women and Inter-agency participation/coordination;

# 5.1 Impacts – Social

Potential social impacts of the proposed projects are identified in terms of the nature, magnitude, extent and location, timing and duration of the anticipated impacts and discussed in this section. These social impacts are both positive or negative relating to the different stages of the project cycle viz. project design stage, construction stage or the project operation and decommissioning stage.

#### i. Positive Impacts

- Improved and reliable power supply;
- Improved economic activity;
- Employment generation;
- Improved road infrastructure;
- Gender Access to electricity would improve the quality of life and also reduce the time consumption of women for household activities which will entail availability of more time for other activities;
- Reduced consumption/ reliance of/ on fossil fuels like firewood, charcoal etc.;
- Lesser reliance of fossil fuels like Kerosene, firewood, charcoal etc.; and
- Capacity Building.

# ii. Negative Impacts

- Loss of land;
- Restriction of land use:
- Temporary loss of access to Common Property Resources; and
- Health and Safety risk including HIV/AIDS.

### 5.2 Management Framework - Social

Based on the issues to be addressed and impacts likely to occur, appropriate management measures have been drawn for implementation to mitigate the possible impacts due to proposed project interventions. While for positive impacts, enhancement measures are suggested; for negative impacts suitable mitigation measures has been included. Details of potential socials issues and its management framework and measures are outlined in ESPPF. Apart from this DPN has developed a standard Environment Management Plan (Refer Annex.- A attached in ES) for its transmission and distribution projects which shall be made part of contract document for proper implementation by the Contractor. Summary of potential social issues and corresponding management measures is provided below in **Table – 5.1**. Key principles governing the drawing of management measures and some 'definitions' are presented initially for a better reading of the measures.

# 5.3 Principles

- The basic principles that guide this Social Management Framework (SMF) are:
  - Avoidance socially sensitive areas while planning project activities;
  - Minimisation of impacts when project activities occur in socially sensitive areas;
  - Mitigation of any unavoidable negative impacts arising out of its projects;
  - Optimization of land requirement; and
  - Greater transparency through involvement of community and other stakeholders.

### 5.4 Definitions

- Following definitions will be applicable unless otherwise stated specifically;
- "Administrator" means an officer appointed for the purpose of rehabilitation and resettlement of affected families under sub-section (1) of section 43;
- "Affected area" means such area as may be notified by the appropriate Government for the purposes of land acquisition;

# "Affected family" includes;

- i) a family whose land or other immovable property has been acquired;
- a family which does not own any land but a member or members of such family may be agricultural labourers, tenants including any form of tenancy or holding of usufruct right,

share-croppers or artisans or who may be working in the affected area for three years prior to the acquisition of the land, whose primary source of livelihood stand affected by the acquisition of land;

- iii) the Scheduled Tribes and other traditional forest dwellers who have lost any of their forest rights recognised under the Scheduled Tribes and Other Traditional Forest Dwellers (Recognition of Forest Rights) Act, 2006 due to acquisition of land;
- iv) family whose primary source of livelihood for three years prior to the acquisition of the land is dependent on forests or water bodies and includes gatherers of forest produce, hunters, fisher folk and boatmen and such livelihood is affected due to acquisition of land;
- v) a member of the family who has been assigned land by the State Government or the Central Government under any of its schemes and such land is under acquisition;
- vi) a family residing on any land in the urban areas for preceding three years or more prior to the acquisition of the land or whose primary source of livelihood for three years prior to the acquisition of the land is affected by the acquisition of such land;

#### "Appropriate Government" means,—

- i) in relation to acquisition of land situated within the territory of, a State, the State Government;
- ii) in relation to acquisition of land situated within a Union territory (except Puducherry), the Central Government;
- iii) in relation to acquisition of land situated within the Union territory of Puducherry, the Government of Union territory of Puducherry;
- iv) in relation to acquisition of land for public purpose in more than one State, the Central Government, in consultation with the concerned State Governments or Union territories; and
- v) in relation to the acquisition of land for the purpose of the Union as may be specified by notification, the Central Government:

Provided that in respect of a public purpose in a District for an area not exceeding such as may be notified by the appropriate Government, the Collector of such District shall be deemed to be the appropriate Government;

- "Authority" means the Land Acquisition and Rehabilitation and Resettlement Authority established under section 51;
- "Collector" means the Collector of a revenue district, and includes a Deputy Commissioner and any officer specially designated by the appropriate Government to perform the functions of a Collector under this Act;
- "Commissioner" means the Commissioner for Rehabilitation and Resettlement appointed under sub-section (/) of section 44;

# "Cost of acquisition" includes;

- amount of compensation which includes solatium, any enhanced compensation ordered by the Land Acquisition and Rehabilitation and Resettlement Authority or the Court and interest payable thereon and any other amount determined as payable to the affected families by such Authority or Court;
- ii) demurrage to be paid for damages caused to the land and standing crops in the process of acquisition;
- iii)cost of acquisition of land and building for settlement of displaced or adversely affected families;
- iv) cost of development of infrastructure and amenities at the resettlement areas;
- v) cost of rehabilitation and resettlement as determined in accordance with the provisions of this Act;
- vi) administrative cost,—
- a) for acquisition of land, including both in the project site and out of project area lands, not exceeding such percentage of the cost of compensation as may be specified by the appropriate Government;
- b) for rehabilitation and resettlement of the owners of the land and other affected families whose land has been acquired or proposed to be acquired or other families affected by such acquisition;
- c) cost of undertaking 'Social Impact Assessment study':
- "Displaced family" means any family, who on account of acquisition of land has to be relocated and resettled from the affected area to the resettlement area:

"Family" includes a person, his or her spouse, minor children, minor brothers and minor sisters dependent on him:

Provided that widows, divorcees and women deserted by families shall be considered separate families;

- "Holding of land" means the total land held by a person as an owner, occupant or tenant or otherwise:
- "Infrastructure project" shall include any one or more of the items specified in clause (b) of subsection (7) of section 2:
- "Land" includes benefits to arise out of land, and things attached to the earth or permanently fastened to anything attached to the earth;
- "Landless" means such persons or class of persons who may be,
  - i) considered or specified as such under any State law for the time being in force; or
  - ii) in a case of landless not being specified under sub-clause (0. as may be specified by the appropriate Government;

### "Land owner" includes any person,—

- i) whose name is recorded as (he owner of the land or building or part thereof, in the records of the authority concerned; or
- ii) any person who is granted forest rights under the Scheduled Tribes and Other Traditional Forest Dwellers (Recognition of Forest Rights) Act, 2006 or under any other law for the time being in force; or
- iii) who is entitled to be granted Patta rights on the land under any law of the State including assigned lands: or
- iv) any person who has been declared as such by an order of the court or Authority;
- "Local authority" includes a town planning authority (by whatever name called) set up under any law for the time being in force, a Panchayat as defined in article 243 and a Municipality as defined in article 243P, of the Constitution;
- "Marginal farmer" means a cultivator with an un-irrigated land holding up to one hectare or irrigated land holding up to one-half hectare:
- "Market value" means the value of land determined in accordance with section 26;

"Notification" means a notification published in the Gazette of India or, as the case may be, the Gazette of a State and the expression "notify" shall be construed accordingly;

"Patta" shall have the same meaning as assigned to it in the relevant Central or State Acts or rules or regulations made thereunder;

#### "Person interested" means—

- i) all persons claiming an interest in compensation to be made on account of the acquisition of land under this Act:
- ii) the Scheduled Tribes and other traditional forest dwellers, who have lost any forest rights recognised under the Scheduled Tribes and Other Traditional Forest Dwellers (Recognition of Forest Rights) Act, 2006;
- iii) a person interested in an easement affecting the land;
- iv) persons having tenancy rights under the relevant State laws including share-croppers by whatever name they may be called; and
- v) any person whose primary source of livelihood is likely to be adversely affected;
- "Project" means a project for which land is being acquired, irrespective of the number of persons affected;
- "Public purpose" means the activities specified under sub-section (/) of section 2;
- "Requiring Body" means a company, a body corporate, an institution, or any other organisation or person for whom land is to be acquired by the appropriate Government, and includes the appropriate Government, if the acquisition of land is for such Government either for its own use or for subsequent transfer of such land is for public purpose to a company, body corporate, an institution, or any other organisation, as the case may be, under lease, licence or through any other mode of transfer of land:
- "Resettlement Area" means an area where the affected families who have been displaced as a result of land acquisition are resettled by the appropriate Government;
- "Scheduled Areas" means the Scheduled Areas as defined in section 2 of the Provisions of the Panchayats (Extension to the Scheduled Areas) Act, 1996;
- "Small farmer" means a cultivator with an un-irrigated land holding up to two hectares or with an irrigated land holding up to one hectare, but more than the holding of a marginal fanner.

TABLE 5.1: MANAGEMENT MEASURES TO ADDRESS POTENTIAL SOCIAL ISSUES

S. N.	<b>Potential Issues</b>	Management Measures			
1	Loss of land	For Tranche-1, this is an issue as land for only 5 transmission substations (out of 10) and 2 distribution substations (out of 10) is available with the Utility (for details refer <b>Table-5.4</b> in the main report). For balance 5 transmission and 8 distribution substations, lands will have to be secured a fresh by DPN through adopting any of the following three methods;			
		<ul> <li>i. Purchase of land on willing buyer &amp; willing seller basis on negotiated rate;</li> <li>ii. Voluntary Donation; and</li> <li>iii. Involuntary Acquisition.</li> </ul>			
		In case of procurement of land through private purchase, DPN shall ensure that compensation/rate for land is not less than the rate provided in the new land acquisition act, 2013. In order to comply with this provision DPN may organize an awareness camp where provisions of new act in respect of basis/modalities of compensation calculation shall be explained to land owners with specific State provision if any.			
		<ul> <li>In the case of voluntary donation of land, it is to ascertained that the land owner/user(s) are not subjected to undue pressure for parting of land. Apart from this following shall also be ensured:</li> <li>All out efforts shall be made to avoid any physical relocation/displacement due to loss of land;</li> <li>The DPN shall facilitate extending 'gratitude' to the land donor(s) in lieu of the 'contribution' if so agreed. The same shall be documented in the shape of MoU between donor and Utility.</li> <li>Subsequently title of land shall be transferred in the name of DPN.</li> </ul>			
		All land donations (as well as purchases) will be subject to a review/ approval from a committee comprising representatives of different sections including those from the IA and GoN.  In case of land acquired through involuntary acquisition, provisions of RFCTLARRA, 2013 shall be followed. (for details refer <b>Part</b> – <b>A</b> of Social Management Framework placed as <b>Annexure</b> – <b>3</b> ). However, the same will be applicable only when the new act is adopted by State Legislative Assembly ( <b>refer para 22</b> ).			
2.	Change in land use and population relocation for	Due to inherent flexibility in locating substation and very small size of land, DPN avoids habituated area completely hence no relocation of population on account of setting up of substation is envisaged.			
	substations	Although securing land for construction of substations proposed under tranche-1 is an issue, DPN shall make all out efforts to secure such land			

S. N.	<b>Potential Issues</b>	Management Measures
		wherein possibility of physical relocation/displacement is not envisaged.
3	Change in land use and population relocation due to towers/ poles Right of Way	As per existing law, land for tower/pole and right of way is not acquired and agricultural activities are allowed to continue after construction activity and DPN pays compensation for all damages including cost of land below tower to its owner without acquiring it. Hence change in land use and resultant relocation of people is not envisaged in T&D projects.  Land for tower and right of way is not acquired as agricultural activities can
	j	continue. However, the project shall pay full compensation to all the affected persons/ community for any damages sustained during the execution of work. Accordingly, DPN has formulated appropriate management plan in the form of Compensation Plan for Temporary Damage (CPTD) to minimize the damages and provide compensation plan for temporary damages in consultation with the state government and affected persons and/ or community (for details refer <b>Part-B</b> of Social Management Framework placed as <b>Annexure – 3</b> ).
5	Impact on Tribal	The State of Nagaland is pre-dominantly a tribal state with > 89% population, inhabited by some major tribes under the umbrella term of the 'Naga', and along with a number of sub-tribes. Each tribe is distinct and unique in character from the others in terms of village administrations, customs, languages and attires. Traditionally, every Naga village had their own form of administrative system which differs from tribe to tribe and from village to village. However, they have a very effective self governance system of Village Council (VC) and a Village Development Board (VDB) - corresponding to a regulating and executive body. These institutions have evolved from indigenous practices of the Naga tribes and later regularized through legislation, facilitating their easy assimilation with existing village system. The council also has full powers to deal with the internal administration of the village, maintenance of law and order, enforce orders passed by competent authority, etc. Therefore, the intended benefits due to this project implementation (providing a basic amenity like power) would enhance the living standard and quality of life in general for the tribal population in the region. Any physical interventions (related to land acquisition and CPTD) in such areas can only be implemented with the prior consent of the VC/VDB Thus, it is further substantiated that the process of implementation as provided in the project cycle indicates this approval process as an integrated activity of the social mitigation plan as necessary. Further, RFCTLARRA, 2013 also stipulates additional provisions related to tribals and scheduled areas. All these are detailed in a TPDF (Anneuxre-3, Part-C) <sup>12</sup> .
6	Gender/ women	Women involvement will be planned through formal and informal group
J	Condon Women	morrement with the planned unrough formal und informat group

All the provisions will become applicable only if tribal land is acquired involuntarily by invoking provisions of this act.

S. N.	<b>Potential Issues</b>	Management Measures		
	participation	consultations so that their participation is ensured during preparation and		
		implementation of the project.		
7	Induced	DPN operations are short-lived and do not induce secondary developments		
	secondary	during construction.		
	development			
	during			
	construction			
8	Health and	During construction the health and safety aspects of workers and nearby		
	safety of	community shall be implemented through contractors with due diligence and		
	worker/	compliance of required regulation/guideline through a safety plan DPN uses		
	employee/	best available technology for lines and do not cause any hazards to health and		
	community	safety.		
9	"Chance finds" or	Possibilities of such phenomenon in T&D project are quite remote due to		
	discovery of any	limited and shallow excavations. However, in case of such findings, DPN will		
	archaeological	follow the laid down procedure in the Section-4 of Indian Treasure Trove Act,		
	artifacts', treasure	1878 as amended in1949.		
	etc. during			
	excavation			

Implementation viz., operationalization of the management measures necessarily needs to be done in the realm of applicable regional/ national/international legal and regulatory stipulations. The same is discussed below.

## 5.5 Legal and Regulatory Framework

The applicable acts, rules, and relevant policies in the context of the project are presented in **Table- 5.2.** The Project Authority will ensure that project implementation is consistent with provisions of such legal framework.

TABLE 5-2: LEGAL AND REGULATORY PROVISIONS - SOCIAL

Sl.	Acts, Rules and Policies	Relevance/ Applicability to the project		
1. Constitutional Provisions				
1	Article 371 A of the Indian Constitution	Provisions provide Special Power to Legislative Assembly to make laws regarding the religious and social practice, ownership and transfer of land and its resource. The laws enacted by Parliament would only apply to the state once it is adopted by State Legislative Assembly.		
II. Pı	II. Provisions Law of the Land/Rules			

Sl.	Acts, Rules and Policies	Relevance/ Applicability to the project
2.	The Right to Fair Compensation and Transparency in Land Acquisition, Rehabilitation and Resettlement Act, 2013	The Act provides for enhanced compensation and assistances measures and adopts a more consultative and participatory approach in dealing with the Project Affected Persons. As and when this Act becomes effective and adopted by the State of Nagaland then DPN too shall be bound by and would need to comply with relevant provisions of the Act. The salient features of the provisions of the new RFCTLARRA, 2013 are given in Annexure - 4. However, currently this act is not applicable in the State as the State Legislative Assembly has not yet adopted the resolution regarding applicability of new act as per provision under article 371 A of the constitution of India. As per past experience it has been noticed that the process of adoption of central act takes time due to involvement of elaborate consultation for arriving consensus. DPN taking note of that has taken a conscious decision that private land shall be secured through donations and/or direct purchases on negotiated rate on willing buyer and willing seller basis till the new act is adopted by their State Assembly.
3.	Electricity Act, 2003	Transmission line projects are constructed under the ambit of Electricity Act, 2003 following the provisions of Section 67 & 68 of act.  Under the provisions of Section 68(1):-Prior approval of the Govt. of Nagaland(GoN) is a mandatory requirement to undertake any new transmission project 66kV upward and for distribution project of 33kV system in the State which authorizes DPN to plan and coordinate activities to commission a new transmission/distribution project.  The electricity act under Section 164 has a provision to grant licensee the power of Telegraph Authority as provided in the Indian Telegraph Act, 1885 <sup>13</sup> . Govt. of Nagaland on request of DPN may by order in writing/through notification authorize them for using powers of telegraph authority after fulfilling the requirement as laid down in the rules thereof. The salient features of the Electricity Act 2003 are given in <b>Annexure-5</b> .
4.	Rights of Way (RoW) and Compensation	In case of agricultural or private land damages, Section-67 and or Section-68 (5 & 6) of the Electricity Act, 2003 and Section-10 of the Indian Telegraph Act, 1885 if vested with power under section 164 of the Electricity Act are followed for assessment and payment of compensation towards such damage.
5.	The Right to Information Act, 2005	The Act provides for setting out the practical regime of right to information for citizens to secure access to information under the control of public authorities, in order to promote transparency and accountability in the working of every public authority, the constitution of a Central Information Commission and State Information Commissions and for matters connected therewith or incidental thereto.

POWERGRID, the designated Implementing Agency has already been vested with powers of telegraph authority by GoI vide Gazette Notification dated Dec.24, 2003.

SI.	Acts, Rules and Policies	Relevance/ Applicability to the project
6.	Indian Treasure Trove Act, 1878	The act provides for procedures to be followed in case of finding of any treasure, archaeological artifacts' etc. during excavation.
	as amended in 1949	Possibilities of such discoveries are quite remote due to limited and shallow excavations. However, in case of such findings, DPN will follow the laid down procedure in the Section-4 of act.
III.	World Bank OP (O <sub>l</sub>	perational Policy)
8.	OP 4.12 – Involuntary Resettlement	This policy covers direct economic and social impacts that both result from Bank-assisted investment projects, and are caused by the involuntary taking of land. To avoid or minimize involuntary resettlement and, where this is not feasible, assist displaced persons in improving or at least restoring their livelihoods and standards of living in real terms relative to pre-displacement levels or to levels prevailing prior to the beginning of project implementation, whichever is higher. Comparison between World Bank Policy (OP 4.12) Requirements and RFCTLARR Act, 2013 is placed in <b>Table 5.3</b>
9.	OP 4.10 – Indigenous Peoples	This policy contributes to the Bank's mission of poverty reduction and sustainable development by ensuring that the development process fully respects the dignity, human rights, economies, and cultures of Indigenous Peoples. The Bank provides project financing only where free, prior, and informed consultation results in broad community support to the project by the affected Indigenous Peoples. Such Bank-financed projects include measures to (a) avoid potentially adverse effects on the Indigenous Peoples' communities; or (b) when avoidance is not feasible, minimize, mitigate, or compensate for such effects Bank-financed projects are also designed to ensure that the Indigenous Peoples receive social and economic benefits that are culturally appropriate and gender and inter generationally inclusive. The project shall ascertain broad community support for the project based on social assessment and free prior and informed consultation with the affected Tribal community, if any.

TABLE 5.3: ANALYSIS OF REQUIREMENT UNDER WB POLICY (OP 4.12) AND RFCTLARR ACT 2013

S. N	World Bank Involuntary Resettlement Requirement			Remarks and provisions in RFCTLARRA, 2013
Polic	y objectives			
1	Avoid resettlement feasible	involuntary (IR) wherever	<b>V</b>	Social Impact assessment (SIA) should include: (i) whether the extent of land proposed for acquisition is the absolute bare minimum extent needed for the project; (ii) whether land acquisition at an alternate place has been considered and found not feasible.  [ Section 4 sub-section 4(d) and 4(e)]

2	Where resettlement cannot be avoided, resettlement activities should be conceived and executed as a development programme by providing sufficient resources to enable Affected Persons (APs) to share in project benefits.	V	The cumulative outcome of compulsory acquisition should be that affected persons become partners in development leading [Preamble of the RFCTLARR Act]
3	APs should be meaningfully consulted and provided opportunities to participate in planning and implementing resettlement programs.	√	Whenever a SIA is required, the appropriate Government shall ensure that a public hearing is held at the affected area, after giving adequate publicity about the date, time and venue for the public hearing, to ascertain the views of the affected families to be recorded and included in the SIA Report.  [Section 4 (1), 5, 45 (2)]
4	APs should be assisted in their efforts to improve their livelihoods and standards of living, or at least restore them, to pre-displacement levels or to pre-project levels.	V	The cumulative outcome of compulsory acquisition should be that affected persons become partners in development leading to an improvement in their post acquisition social and economic status and for matters connected therewith or incidental thereto.  [Preamble of the RFCTLARR Act]
	erage of Impacts		
5	Involuntary taking of land resulting in loss of income		Preamble of the said Act envisages restoration of livelihood as one of the guiding principle.
	sources or means of livelihood, whether or not the affected persons must move to another place	√	In the definition of affected family in includes 'a family which does not own any land but a member or members of such family may be agricultural labourers, tenants including any form of tenancy or holding of usufruct right, sharecroppers or artisans or who may be working in the affected area for three years prior to the acquisition of the land, whose primary source of livelihood stand affected by the acquisition of land; and further, a distinction is made between affected family and displaced family in the definition (i.e) a displaced family means any family, who on account of acquisition of land has to be relocated and resettled from the affected area to the resettlement area.  [Section 3 sub-section c (ii) and k]
	livelihood, whether or not the affected persons must	√	In the definition of affected family in includes 'a family which does not own any land but a member or members of such family may be agricultural labourers, tenants including any form of tenancy or holding of usufruct right, sharecroppers or artisans or who may be working in the affected area for three years prior to the acquisition of the land, whose primary source of livelihood stand affected by the acquisition of land; and further, a distinction is made between affected family and displaced family in the definition (i.e) a displaced family means any family, who on account of acquisition of land has to be relocated and resettled from the affected area to the resettlement area.

	legally designated parks and protected areas resulting in adverse impacts on the livelihoods of the displaced persons.		three years prior to the acquisition of the land is dependent on forests or water bodies and includes gatherers of forest produce, hunters, fisher folk and boatmen and such livelihood is affected due to acquisition of land'  [Section 3 sub-section c (vi)]
Eligi	bility Criteria		
7	Those who have formal legal rights to land (including customary and traditional rights recognized under the laws of the country)	V	In the definition of affected family, it includes 'a family whose land or other immovable property has been acquired'  [Section 3 sub-section c (i)]
8	Those who do not have formal legal rights to land at the time the census begins but have a claim to such land or assets-provided that such claims are recognized under the laws of the country or become recognized through a process identified in the resettlement plan	V	In the definition of affected family, it includes 'the Scheduled Tribes and other traditional forest dwellers who have lost any of their forest rights recognized under the Scheduled Tribes and Other Traditional Forest Dwellers (Recognition of Forest Rights) Act, 2006 due to acquisition of land'; and also includes 'a member of the family who has been assigned land by the State Government or the Central Government under any of its schemes and such land is under acquisition'; a family which does not own any land but a member or members of such family may be agricultural laborers, tenants including any form of tenancy or holding of usufruct right, share-croppers or artisans or who may be working in the affected area for three years prior to the acquisition of the land; a family residing on any land in the urban areas for preceding three years or more prior to the acquisition of the land or whose primary source of livelihood for three years prior to the acquisition of the land is affected by the acquisition of such land  [Section 3 sub-section c (ii),(iii) and(v)]
Mea	sures/Entitlements	1	
9	Ensure APs are informed about their options and rights pertaining to resettlement	V	Whenever a SIA is required, the appropriate Government shall ensure that a public hearing is held at the affected area, after giving adequate publicity about the date, time and venue for the public hearing, to ascertain the views of the affected families to be recorded and included in the SIA report.  [Section 5]

10	Ensure APs are provided prompt and effective compensation at full replacement cost for losses of assets attributable directly to the project.	<b>√</b>	Though explicitly not stated, the compensations are expected to be much more than replacement costs.  Total compensation and monetary benefits under R & R have to paid to PAPs before possession of land is granted.  {Section -38 (1)}
11	If there is physical relocation, provide APs with (i) assistance(such as moving allowances) during relocation; and (ii) residential housing, or housing sites, or, as required, agricultural sites for which a combination of productive potential, locational advantages and other factors is at least equivalent to the advantages of the old site.	V	The Rehabilitation and Resettlement Award shall include all of the following (c) particulars of house site and house to be allotted, in case of displaced families; (d) particulars of land allotted to the displaced families; (e) particulars of one time subsistence allowance and transportation allowance in case of displaced families.  [Section 31 sub-section 2(c), (d) and (e)] and schedule-3
12	Provide relocation assistance to displaced persons	V	Each affected family is to be given one time Resettlement Allowance of Rs. 50,000/-
13	Particular attention to be paid to the needs of vulnerable groups among those displaced, especially those below the poverty line, the landless, the elderly, women and children, indigenous peoples, ethnic minorities, or other displaced persons who may not be protected through national land compensation legislation	√	The act provides for special provisions and assistance for scheduled caste and scheduled tribe in scheduled area.  [Section 41]  Further the act recognizes widows, divorcees and women deserted by families as separate families  [Section sub-section (m)]
14	Provision of compensation and of other assistance required for relocation, prior to displacement, and preparation and provision of resettlement sites with adequate facilities, where required. In particular, taking of land and related assets may take place only after compensation has been paid and, where applicable	√	Total compensation and monetary benefits under R & R have to paid to PAPs before possession of land is granted. {Section -38 (1)}.

	resettlement sites and moving allowances have been provided to the displaced persons.		
15	Preference should be given to land- based resettlement strategies for displaced persons whose livelihoods are land-based.	V	Land for land is recommended in irrigation projects and in projects where SC/ST is involved equivalent land.  [Section 41 & Second Schodule S No 21]
16	Cash compensation levels should be sufficient to replace the lost land and other assets at full replacement cost in local markets.	V	[Section 41 & Second Schedule S.No.2]  Method of valuation of land and considering the higher value as base with multiplying factor of 1-2 and the 100 solatium with 12% interest comes out to be more than replacement cost for land. For structure, tree and crops, valuation by appropriate authority will be equivalent to replacement value with provision of expert assistance.  [Section 26 sub-section 1 and 2, Section 29 and Section 30]
17	Appropriate and accessible grievance mechanisms are established for these groups.	<b>√</b>	For the purpose of providing speedy disposal of disputes relating to land acquisition, compensation, rehabilitation and resettlement, establish by notification. one or more Authorities to be known as "the Land Acquisition, Rehabilitation and Resettlement Authority"  [Section 51 sub-section 1]
18	In new resettlement sites or host communities, infrastructure and public services are provided as necessary to improve, restore, or maintain accessibility and levels of service for the displaced persons and host communities.	√	In every resettlement area as defined under this Act, the Collector shall ensure the provision of all infrastructural facilities and basic minimum amenities specified in the Schedule-3 of the Act.  [Section 32]
19	Disclose the resettlement plan, including documentation of the consultation in an accessible place and a form and language(s) understand-able to affected persons and other stakeholders.	V	Discloser of R&R Scheme along with records of public hearing to be put in public domain by uploading on specified website as well as placement in Panchayat/ Municipality in vernacular language.  { Sec. 19 (4)}
20	Monitor and assess resettlement outcomes, their impacts on the standards of living of displaced persons.	<b>√</b>	Provision of post implementation social audit by R&R Commissioner Rehabilitation & Resettlement Committee to carry out post implementation social audit in consultation with Gram Sabha/Municipality. { Sec. 44 (3) & 45}

## 5.6 Mitigation Measures

- The likely/associated social impact of transmission & distribution line projects are not far reaching and are mostly localized to near vicinity/ RoW. Many such impacts can be minimized through careful route selection and siting of substations. Sound design/ engineering variations also play a major role in planning effective mitigative measures depending upon the site situation/location. The major social issues that need attention and proper care under this project are as follows;
  - a) **Substation:** Land for substations is an issue as fresh lands will be required for construction of substations. DPN has already been identified land for these substations and shall secure the required land either through direct purchase on willing buyer & willing seller basis on negotiated rate or through donation. However, efforts will be made to secure such land wherein possibility of physical relocation/displacement is not envisaged. Details of land availability status of substations are provided in **Table 5.4.**

TABLE 5.4: LAND AVAILABILITY FOR SUBSTATIONS

S. N.	Name of the substation	Scope of work	Land Status
A	. Transmission Substations		
1.	132/33 KV Longnak	New	Fresh Land is not needed for
2.	132/33 KV Longleng	New	augmentation of substations as
3.	132/33 KV New Secretariat	New	additional land is already available
	Complex Kohima		with the Utility. However, fresh land
4.	132/33 KV Pfutsero	New	to be acquired for all new substations.
5.	132/33 KVZunheboto	New	DPN, Nagaland has already identified
6.	132/33 KV Wokha	Augmentation	land for these substations and land
7.	132/33 KV Mokokchung (State)	Augmentation	shall be secured either through direct
8.	220 KV Mokokchung (PGCIL)	Augmentation	purchase on willing buyer & willing
9.	132/33 KV Tuensung	Augmentation	seller basis on negotiated rate or through donation.
10.	220/132/33 KV New Kohima	Augmentation	unough donation.
В	. Distribution Substations		
1	33/11 kV substation (10Nos.)	New	Land available for only 2 substations i.e. Longleng, Mukokchong. For remaining 8 substations, DPN has identified land and shall secured the required land either through direct purchase on willing buyer & willing seller basis on negotiated rate or through donation

Thus Land for tranche-1 and subsequent investments under future tranches can be secured through three following methods;

- i. Purchase of land on willing buyer & Willing Seller basis on negotiated rate;
- ii. Voluntary Donation; and
- iii. Involuntary Acquisition.

Since the RCFTLARRA, 2013 is currently not applicable to State as it is not adopted by the state legislature under article 371 A of Constitution of India, securing of land can be made either through private negotiations or voluntary donations till the applicability of new act. In case of procurement of land through private purchase, DPN shall ensure that compensation/rate for land is not less than the rate provided in the new land acquisition act, 2013. In order to comply with this provision DPN may organize an awareness camp where provisions of new act in respect of basis/modalities of compensation calculation shall be explained to land owners with specific State provision if any.

In the case of voluntary donation of land, it is to ascertained that the land owner/user(s) are not subjected to undue pressure for parting of land. Apart from this following shall also be ensured:

- All out efforts shall be made to avoid any physical relocation/displacement due to loss of land;
- The DPN shall facilitate extending 'gratitude' to the land donor(s) in lieu of the 'contribution' if so agreed. The same shall be documented in the shape of MoU between donor and Utility.
- Subsequently title of land shall be transferred in the name of DPN.

All land donations (as well as purchases) will be subject to a review/ approval from a committee comprising representatives of different sections including those from the IA and GoN.

In case of land acquired through involuntary acquisition, provisions of RFCTLARRA, 2013 shall be adopted. RFCTLARRA, 2013 has replaced the old Land Acquisition Act, 1894 and has come into force from 1st January 2014. The new act i.e. RFCTLARRA, 2013 authorizes State Govt. (i.e. GoN) or its authorized Government agency to complete the whole process of acquisition of private land including Social Impact Assessment (SIA), Action Plan for R&R (i.e. Rehabilitation and Resettlement) & its implementation and the DPN's responsibility is limited to identification and selection of suitable land based on technical requirement and ensuring budget allocation.

#### Safeguards against land acquisition:

Conducting Social Impact Assessments (SIA) has been made mandatory under RFCTLARRA, 2013 and results of these assessments are shared with all the stakeholders and public hearing held which makes the process transparent and informed. Subsequently, an entitlement package that includes both compensation (for land/structure and assets to land and structure) and R&R as necessary is prepared. Further to this individual awards are passed and all documents are disclosed in the public domain through local administration and internet. The flow chart of the land acquisition process with schedule prescribed for various activities is illustrated in **Figure** – **5.1** below. The entitlements with regard to compensation and assistances towards land acquisition or loss of any assets or livelihood for all categories of people being affected due to land acquisition is briefly outlined in **Table** –**5.5** below

TABLE 5.5: COMPENSATION AND R&R ENTITLEMENT FRAMEWORK FOR LAND ACQUISITION

A Comprehensive Compensation Package		
Eligibility for Entitlement	Provisions	
The affected families	<b>Determination of Compensation :</b>	
• Land Owners: includes any person-	<ul><li>1. Market value of the land</li><li>as specified in the Indian Stamp Act, 1899</li></ul>	
i) whose name is recorded as the owner of the land or building or part thereof, in the records of the authority concerned;	<ul> <li>or</li> <li>the average of the sale price for similar type of land situated in the village or vicinity,</li> <li>or</li> </ul>	
ii)any person who is granted forest rights under the Scheduled Tribes and Other Traditional Forest Dwellers (Recognition of Forest	• consented amount of compensation as agreed in case of acquisition of lands for private companies or for public private partnership project.	
Rights) Act, 2006 or under any other law for the time being in force;	whichever is higher  Market value x Multiplier* between 1 to 2 in rural areas only (No multiplier in urban areas).	
or	2. Value of the assets attached to land:	
iii) who is entitled to be granted Patta rights on the land under any law of the State including assigned lands:	Building/Trees/Wells/Crop etc. as valued by relevant govt. authority;	
or	Land compensation = 1+2	
iv) any person who has been declared as such by an order of the court or	3. Solatium: 100% of total compensation	
Authority;	Total Compensation: 1+2+3	
(*) Precise scale shall be determined by the State Govt.  The indicative values of multiplier factor based on distance from urban areas as provided in the act.		

Radial Distance from Urban area (Km)	Multiplier Factor
0-10	1.00
10-20	1.20
20-30	1.40
30-40	1.80
40-50	2.00

## B. R&R Package

Elements of Rehabilitation and Resettlement Entitlements for all the affected families (both land owners and the families whose livelihood is primarily dependent on land acquired) in addition to compensation provided above

Sl. No.	Elements of R& R Entitlements	Provision
1.	Subsistence grant/allowance for displaced families	Rs. 3000 per month per family for 12 months
2.	The affected families shall be entitled to:	a) Where jobs are created through the project, mandatory employment for one member per affected family;  or b) Rupees 5 lakhs per family;  or c) Rupees 2000 per month per family as annuity for 20 years, with appropriate index for inflation;  The option of availing (a) or (b) or (c) shall be that of the affected family
3.	Housing units for displacement:  i. If a house is lost in rural areas:  ii. If a house is lost in urban areas	<ol> <li>i. A constructed house shall be provided as per the Indira Awas Yojana specifications.</li> <li>ii. A constructed house shall be provided, which will be not less than 50 sq. mts. in plinth area.</li> <li>In either case the equivalent cost of the house may also be provided in lieu of the house as per the preference of the project affected family.</li> <li>The stamp duty and other fees payable for registration of the house allotted to the affected families shall be borne by the Requiring Body.</li> </ol>
4.	Transportation cost for displaced families	Rs 50,000/- per affected family
5.	Resettlement Allowance (for displaced families)	Onetime Rs 50,000/- per affected family
6.	Cattle shed/ petty shop cost	Onetime financial assistance as appropriate for construction as decided by St. Govt. subject to minimum of Rs.25,000/-
7.	Artisan/small traders/others (in case of displacement)	Onetime financial assistance as appropriate as decided by State Govt. subject to minimum of Rs.25,000/-

## **Special Provisions for SCs/STs**

In addition to the R&R package, SC/ST families will be entitled to the following additional benefits:

- 1. One time financial assistance of Rs. 50,000 per family;
- 2. Families settled outside the district shall be entitled to an additional 25% R&R benefits;

- 3. Payment of one third of the compensation amount at very outset;
- 4. Preference in relocation and resettlement in area in same compact block;
- 5. Free land for community and social gatherings;
- 6. In case of displacement, a Development Plan is to be prepared
- 7. Continuation of reservation and other Schedule V and Schedule VI area benefits from displaced area to resettlement area.

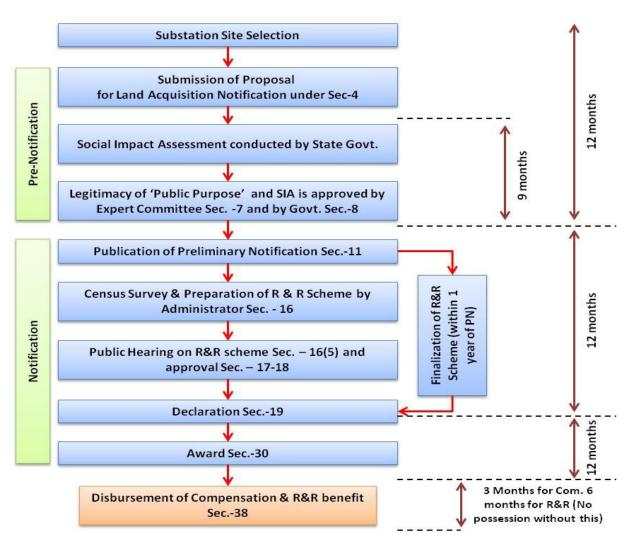


FIGURE 5-1: ACTIVITY CHART OF RFCTLARRA, 2013

b) **Right of Way:** Land for tower and right of way is not acquired and agricultural activities are allowed to continue. However, the law stipulates that the licensee shall have to pay full compensation to all interested for any damages sustained during the execution of work. Accordingly, DPN has formulated appropriate management plan in the form of Compensation Plan for Temporary Damage (CPTD) to minimize the damages and provide compensation plan for

temporary damages in consultation with revenue department and affected person based on assessment (refer Part - B of Social Management Framework placed as **Annexure - 3**) The detailed process for crop/tree compensation is placed at **Annexure - 6** & **Annexure - 6a**. The entitlement matrix for planning compensation for possible impact is provided in **Table - 5.6**.

TABLE 5.6 - ENTITLEMENT MATRIX FOR CPTD

S. N.	Issue/Impact	Beneficiary	Entitlement Options
1.	Land area below tower base.	Owner	100% land cost at market value as ascertained by revenue authorities or based on negotiated settlement without actual acquisition/title transfer.
2.	Loss/damage to crops and trees in line corridor	Owner/ Tenant/ sharecropper / leaseholder	Compensation to actual cultivator at market rate for crops and 8 years income for fruit bearing trees*. APs will be given advance notice to harvest their crops.  All timber* will be allowed to retain by the owner.
3.	Other damages (if applicable)	All APs	Actual cost as assessed by the concerned authority.
4.	Loss of structure		
(i)	House	Titleholders	Cash compensation at replacement cost (without deduction for salvaged material) plus Rs. 25,000/-assistance (based on prevailing GOI norms for weaker section housing) for construction of house plus transition benefits as per category-5 below.
(ii)	Shop/ Institutions/ Cattle shed	Individual/ Titleholders	Cash compensation plus Rs. 10000/- for construction of working shed/shop plus transition benefits as per category-5 below
5.	Losses during transition under (i) & (ii) above for Shifting / Transport	Family/unit	Provision of transport or equivalent cash for shifting of material/ cattle from existing place to alternate place
6	Tribal/ Vulnerable APs	Vulnerable APs <sup>14</sup>	One time additional lump sum assistance not exceeding 25% of total compensation on recommendation of State Authority/ADC/VC.

<sup>\*</sup> Assistance/help of Forest department for timber yielding trees and Horticulture department for fruit bearing trees shall be taken for assessing the true value.

c) **Tribal People:** The majority of the population in Nagaland is tribal as ST population is approximately 89% of the State's population. The Naga tribes constitute 98.2% of the total ST population. Since the project benefits will be largely accrued to tribal population of the state, there is no need for a separate Tribal Peoples' Development Framework/Plan (TPDP) in the project as per the provisions of O.P.4.10.

-

 $<sup>^{14}\,</sup>Vulnerable\,APs\,include\,scheduled\,tribes\,residing\,in\,scheduled\,areas/\,physically\,handicapped/\,disabled\,families\,etc.$ 

d) **Gender:** Women will be involved through formal and informal consultations so that their participation is ensured during preparation and implementation of the project. To enable this, efforts will be made to deploy as many women community volunteers as possible and conduct gender sensitization capacity building programs for all the project staff.

## 5.7 Health and Safety Requirements

DPN maintains safety as a top priority, apart from various labour laws dealing with workers' health and safety, such as the Workmen's Compensation Act. DPN ensures the implementation of health and safety as per the norms the said act which is an integral part of the contractors' activities. EHS guidelines of DPN (Annexure- 7 for detailed checklist) are developed on the basis of World Bank EHS guidelines to be adopted by DPN.

## 5.8 Exposure to Electro Magnetic Fields (EMF)

There have been some concerns about the possibility of an increased risk of cancer from exposure to electromagnetic radiation from overhead transmission lines. However, a review by the World Health Organization (WHO) held as part of the International EMF Project (1996), concluded that: "From the current scientific literature there is no convincing evidence that exposure to radiation field shortens the life span of humans or induces or promotes cancer".

Currently no EMF exposure guidelines have been framed in the country. However, international guidelines in this regard are detailed below:

- State Transmission Lines Standards and Guidelines in the USA;
- International Commission on Non-Ionizing Radiation Protection (ICNIRP);
- US National Council on Radiation; and
- American Conference on Government and Industrial Hygiene (ACGIH).

The ICNIRP guideline for the general public (up to 24 hours a day) is a maximum exposure level of 1,000 mG or  $100 \mu T$ . DPN shall follow the best international practices while designing its system to maintain acceptable prescribed EMF level.

## 5.9 General Safety Standards

DPN will follow all applicable standards concerned with safety for transmission, distribution and erection of Substation. These include IS: 5613 – recommendation on safety procedures and

practices in electrical work as per CEA (Measures relating to Safety and Electric Supply) Regulation 2010 notified in the Gazette on 20th Sept. 2010 ( <b>Annexure -8</b> ).		

## 6. Issues, Impacts and Management Measures - Environment

Environmental issues of T&D projects are manageable given the inherently small 'foot print' of towers and flexibility in siting facilities within a relatively large host area and are mostly localized to RoW. However, transmission line project may have some adverse effects on natural resources. These impacts can be minimized by careful route selection and siting of substations. In order to get latest information and further optimization of route, modern survey techniques/tools like GIS, GPS aerial photography are also applied. Introduction of GIS and GPS/Google earth/IBAT in route selection result in access to updated/latest information, through satellite images and further optimization of route having minimal environmental impact. Moreover, availability of various details, constraints like topographical and geotechnical details, forest and environmental details help in planning the effective mitigation measures including engineering variations depending upon the site situation / location. In the instant project also these techniques are to be used for minimizing/mitigating such issues.

#### 6.1 Environmental issues

#### A) Transmission/Distribution lines

48 The key environmental issues associated with installation of transmission/distribution lines are:

#### 1) Clearing of Trees within Right of Way

- Right of Way (RoW) width for the transmission/distribution line depends on the line voltage. The maximum permissible width of RoW on forest land and minimum clearance between Trees and conductors as specified in IS: 5613 and by MoEF guidelines are given in **Table 6.1**.
- At present, a width clearance of 3 m is allowed below each conductor for the movement of tension stringing equipment (**Annexure-9**). Trees on such strips are felled/lopped to facilitate stringing and maintenance of RoW. After completion of stringing, natural regeneration or dwarf tree/medicinal tree plantation is allowed to a certain height. Trimming or pruning is done with the permission from the local forest officer to maintain required electric clearance as necessary during operation and maintenance. In hilly areas where adequate clearance is already available, tree will not be cut/felled in 3 meter strip beneath for RoW except working clearance as stringing is done manually only. As compared to transmission line, distribution line requires only small right of way and therefore felling of trees is much less than that requires for laying of transmission lines.

Generally stringing of distribution line is carried out manually and therefore trimming/pruning of tree branches are only required instead of large nos. tree cutting Felling, lopping of tree can open up forest canopy allowing more sunlight into under storey where it can lead to edge effect and allow for proliferation of weeds. This can have added repercussions within a semi evergreen or evergreen biotope.

TABLE 6-1: ROW CLEARANCE BETWEEN CONDUCTORS AND TREES

Transmission Voltage (In kV)	Max. ROW (In Meters)	Min. Clearance (in meters) between conductor & Trees *
11	7	2.6
33	15	2.8
66	18	3.4
110	22	3.7
132	27	4.0
220	35	4.6
400 D/C & S/C	46	5.5

<sup>\*</sup> As per IS: 5613 and MoEF guidelines finalized in consultation with CEA

- 2) Clearing of Ground Vegetation for Movement of Machinery: Machinery and equipment is used for installation of transmission and distribution lines, towers/poles and construction of substations and may require clearing of ground vegetation for its movement. This activity causes temporary disturbance to the forest, orchards, plantation and agriculture etc. DPN wherever possible utilises the existing path / access roads for the movement of man and machinery. The existing roads which cannot support heavy machinery load are upgraded and thus the village infrastructure is improved. In areas where lines traverse agricultural land, compensation is paid to owners for any crop damage incurred as a result of construction activities. Agricultural activities are allowed to continue following the construction period. If bunds or other on-farm works are disturbed during construction or maintenance, they are restored to the owner's satisfaction following cessation of construction or maintenance activities. In the event that private trees are felled during construction or maintenance operations, compensation is paid to the owner as determined by the forest / horticulture departments.
- 3) Aesthetic appeal of an area: Erection of transmission/distribution towers and lines some time affects the aesthetics of the area. However, measures like painting of towers/poles in grey or green to merge with the background and planting trees along roads running parallel to

transmission/distribution lines in consultation with Forest Department, if feasible would be undertaken by DPN to buffer visual effect.

4) **Avian hazards from transmission/distribution lines:** Avian hazards mostly encountered in bird sanctuaries area and fly path of migratory bird predominantly related to nesting site. However, incidence of electrocution is rare due to the distance between the conductors is larger than the size of the bird.

#### B) Substations

- The key environmental issues associated with construction of substation are:
- 1) Clearing/looping of Ground Vegetation: The land requirement for substations varies from 0.3 acres to 10 acres depending on voltage level and no. of bays. The ground vegetation needs to be cleared to enable construction activity.
- 2) **Used Transformer Oil:** As a part of routine maintenance, transformer oil is changed every 10-15 years. The used transformer oil is categorised as hazardous wastes as per Hazardous waste (Management, Handling and Trans-boundary) Rules, 2008 and its unscientific disposal in environment may lead to soil and water contamination.
- 3) **Used Battery:** Used lead acid battery is a pollutant and therefore its improper handing & disposal may lead to contamination of soil and water.
- 4) **E-waste:** The Electrical and Electronic Equipment (EEE) have hazardous / toxics substances in their components which may cause harm/pose risk to health and environment during handling after its expiry & full usage.
- 5) **SF6 gas** is a highly potential Green House Gas (GHG) being used in Circuit Breaker. Mishandling and leakage etc can lead to its escape into the atmosphere causing global warming.

## 6.2 Principles

- The basic principles that guide Environmental Management are:
  - Avoidance environmentally sensitive areas while planning project activities;
  - Minimisation of impacts when project activities occur in environmentally sensitive areas;
  - Mitigation of any unavoidable negative impacts arising out of its projects; and
  - Greater transparency through involvement of community and other stakeholders through consultation

#### 6.3 Definitions

Adverse environmental effect" means any irreversible harmful affect on natural environment;

"Battery" means lead acid battery which is a source of electrical energy and contains lead metal;

"Central Pollution Control Board" means the Central Pollution Control Board constituted under sub-section (1) of section 3 of the Water (Prevention and Control of Pollution) Act, 1974 (6 of 1974);

"Forest" The word "forest" must be understood according to its dictionary meaning. This description covers all statutorily recognised forests, whether designated as reserved, protected or otherwise for the purpose of Section 2(i) of the Forest Conservation Act. The term "forest land", occurring in Section 2, will not only include "forest" as understood in the dictionary sense, but also any area recorded as forest in the Government record irrespective of the ownership;

"E-waste" means waste electrical and electronic Equipments, whole or in part or rejects from their manufacturing and repair process, which are intended to be discarded;

"Hazardous waste" means any waste which by reason of any of its physical, chemical, reactive, toxic, flammable, explosive or corrosive characteristics causes danger or is likely to cause danger to health or environment, whether alone or when in contact with other wastes or substances, and shall include- (i) waste specified under column (3) of Schedule-I, (ii) wastes having constituents specified in Schedule-II if their concentration is equal to or more than the limit indicated in the said Schedule, and (iii) wastes specified in Part A or Part B of the Schedule-III in respect of import or export of such wastes in accordance with rules 12, 13 and 14 or the wastes other than those specified in Part A or Part B if they possess any of the hazardous characteristics specified in Part C of that Schedule;

"Environment" means land, water, air, living organisms and interacting natural systems;

"Environmental assessment" means the process of assessing the environmental effects of a project in order to evaluate their significance, and may include identifying measures to prevent, minimize, mitigate or compensate for adverse environmental and social effects. Environmental and social assessment is the responsibility of the project sponsor;

"Mitigation measures" means methods to reduce, eliminate or compensate for adverse environmental and social effects;

"State Pollution Control Board" means the State Pollution Control Board or the Pollution Control Committee constituted under sub-section (1) of section 4 of the Water(Prevention and Control of Pollution) Act, 1974 (6 of 1974);

## 6.4 Legal and Regulatory Framework

The applicable acts, rules, and relevant policies in the context of the project are presented in **Table- 6.2**. The project authority will ensure that project activities implemented are consistent with provisions of such legal framework

TABLE 6-2: LEGAL AND REGULATORY PROVISIONS - ENVIRONMENT

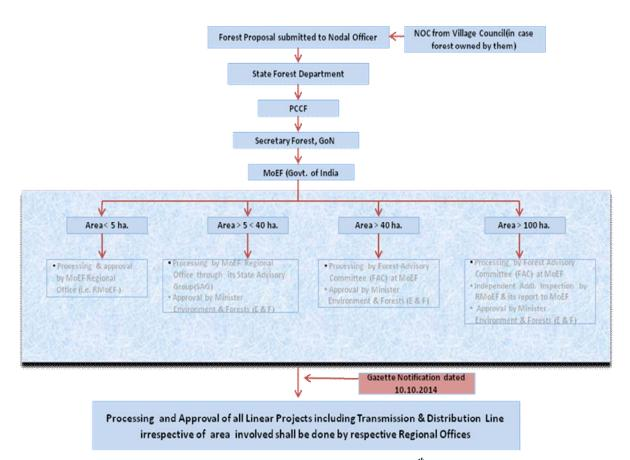
Sl. No.	Acts, Rules and policies	Relevance/ Applicability to the project
I. C	onstitutional Provis	ions
a	Article 48 A	The State shall endeavor to protect and improve the environment and to safeguard the forests and wildlife of the country.
b	Article 51 A (g)	It shall be the duty of every citizen of India to protect and improve the natural environment including forests, lakes, rivers and wildlife and to have compassion for living creatures.
II. P	rovisions Law of the	e Land/Rules
1.	Electricity Act, 2003	Transmission line projects are constructed under the ambit of Electricity Act, 2003 following the provisions of Section 67 & 68 of act.  Under the provisions of Section 68(1):-Prior approval of the Govt. of Nagaland(GoN) is a mandatory requirement to undertake any new transmission project 66kV upward and for distribution project of 33kV system in the State which authorizes DPN to plan and coordinate activities to commission a new transmission/distribution project.  The electricity act under Section 164 has a provision to grant licensee the power of Telegraph Authority as provided in the Indian Telegraph Act, 1885. Govt. of Nagaland on request of DPN may by order in writing/through notification authorize them for using powers of
		telegraph authority after fulfilling the requirement as laid down in the rules thereof. The salient features of the Electricity Act 2003 are given in <b>Annexure-5</b> .
2	Forest (Conservation) Act, 1980	This Act provides for the conservation of forests and regulates the diversion of forest land to non-forestry purpose. When any transmission/distribution line traverses forest land, prior clearance is mandatorily required from Ministry of Environment and Forests (MoEF), GoI under the Forest (Conservation) Act, 1980. The approval process of forest clearance in brief,

Sl.	Acts, Rules and	
No.	policies	Relevance/ Applicability to the project
		as per set procedure in the guideline under the act and rules is shown in Figure 6.1 below. Flow charts for forest clearance process and procedure of online submission of application are provided in Annexure- 10 & 10a respectively.  However, Government of Nagaland vide its Notification No. FOR-58/82
		dated 03-07-1986 has extended the application of this Act to forest lands under the control of Forest Department. Natural forest under control of private individuals or community is not under the preview of the Act.
3.	Environment (Protection) Act, 1986	It is umbrella legislation for the protection and improvement of environment. This Act as such is not applicable to transmission/ distribution projects of DPN. Project categories specified under the schedule of the EIA notification is provided in <b>Annexure -11</b> . Even then some limited compliance measures notified under this EPA, 1986 are to be adhered to relevant rules and regulations under the EPA, 1986 applicable to the operations of DPN.
i)	Ozone Depleting Substances (Regulation and Control) Rules, 2000	As per the notification, certain control and regulation has been imposed on manufacturing, import, export, and use of these compounds.
ii)	Batteries (Management and Handling) Rules, 2001	As per notification, being a bulk consumer DPN to ensure that the used batteries are disposed to dealers, manufacturer, registered recycler, reconditioners or at the designated collection centers only. A half-yearly return is to be filed as per Form-8 (Annexure -12) to the Nagaland State Pollution Control Board
iii)	Hazardous Wastes (Management, Handling and Transboundary Movement) Rules, 2008	As per notification, used oil is categorized as hazardous waste and requires proper handling, storage and disposed only to authorized disposal facility (registered recyclers/ reprosessors). DPN, as bulk user of transformer oil which is categorized as Hazardous Waste, shall comply with the provisions of the said rules (refer <b>Annexure -13</b> for MoEF notification dated 24th September 2008) if the practice of storing of used oil is maintained. In case it is decided to outsource the process of recycle of used oil to registered recycler as per the provisions of notification then DPN shall submit the desired return in prescribed form to concerned State Pollution Control Board at the time of disposal of used oil.
iv)	E-waste (Management and Handling) Rules, 2011	As per notification, bulk consumers like DPN is to dispose e-waste generated by them in environmentally sound manner by channelizing to authorized collection centers/ registered dismantler/ recyclers/return to producers. DPN, being a bulk consumer of electrical and electronics equipments shall maintain record as per Form-2 (Annexure -14) for scrutiny by State Pollution Control Board.

Sl.	Acts, Rules and	Relevance/ Applicability to the project
No.	policies	
4.	Biological Diversity Act, 2002	This act is not directly applicable to transmission projects because it deals with the conservation of biological diversity, sustainable use of its components and fair and equitable sharing of the benefits arising out of the use of biological resources, knowledge and for matters connected therewith. DPN abides by the provision of the act wherever applicable, and avoids Biosphere Reserves during route alignment.
5.	The Right to Information Act, 2005	The Act provides for setting out the practical regime of right to information for citizens to secure access to information under the control of public authorities, in order to promote transparency and accountability in the working of every public authority, the constitution of a Central Information Commission and State Information Commissions and for matters connected therewith or incidental thereto.
6.	Rights of Way(RoW) and Compensation	In case of agricultural or private land the provisions of section- 67 and or section-68 (5 & 6) of the Electricity Act, 2003 and section-10 of the Indian Telegraph Act, 1885 are followed for assessment and payment of compensation towards such damages
7.	The Nagaland Tree Felling Regulation, 2002	Nagaland Tree Felling Regulation, 2002 deals with felling of trees from non-forest and registered plantation areas. Felling of trees for construction of transmission lines would be governed under this Act wherever it is applicable.  DPN shall abide by the provisions of the Act wherever applicable.
8.	Ancient Monuments & Archaeological Sites and Remains Act, 1958	The Act has been enacted to prevent damage to archaeological sites and its maintenance. It also places restriction on activities which can cause harm to the monument /property. The law is however applicable only in monuments identified by the Archaeological Survey of India.  According to this act, DPN cannot carry out any activity within a protected area as identified by the Archaeological Survey of India without obtaining necessary permissions.
III. V	World Bank OP (Op	perational Policy)
10.	OP- 4.01: Environmental Assessment	To ensure the environmental and social soundness and sustainability of investment projects. Support integration of environmental and social aspects of projects in the decision-making process.
11.	OP- 4.04: Natural Habitats	To promote sustainable development by supporting the protection, conservation, maintenance, and rehabilitation of natural habitats and their functions.
12.	OP-4.11: Physical Cultural Resources (PCR)	To preserve PCR and in avoiding their destruction or damage. PCR includes resources of archeological, paleontological, historical, architectural, and religious (including graveyards and burial sites), aesthetic, or other cultural significance.

Sl. No.	Acts, Rules and policies	Relevance/ Applicability to the project
13.	OP-4.36: Forests	To realize the potential of forests to reduce poverty in a sustainable manner, integrate forests effectively into sustainable economic development, and protect the vital local and global environmental services and values of forests.

FIGURE 6-1: APPROVAL PROCESS OF FOREST CLEARANCE



Note: MoEF has made online submission of application mandatory w.e.f. 15<sup>th</sup> August 2014 (refer Annexure-10a)

## 6.5 Assessment of Environment Impact

This section identifies the potential environment impacts due to intervention of project in terms of the nature, magnitude, extent and location, timing and duration of the anticipated impacts. These impacts are both positive or negative relating to the project design stage, construction stage or the project operation and decommissioning stage;

#### i. Positive Impacts

• Availability of power reduces the demand of natural resources like kerosene, firewood, charcoal etc. resulting in conservation/protection of natural resources.

## ii. Negative Impacts

- Clearance of tree within RoW:
- Impacts on forest, wildlife habitats and migratory birds;
- Impacts on drainage, soil erosion & water resources;
- Impacts on traffic and road infrastructure;
- Impacts on Aviation and Communication
- Aesthetic appeal of area;
- Impacts from likely oil spillage;
- Effect of electromagnetic fields(EMF);
- Leakage of SF6; and
- Health & Safety

## 6.6 Management Framework

Based on the outcome of impact assessment appropriate management measures has been suggested in ESPPF for implementation to mitigate the possible impacts due to proposed project interventions. While for positive impacts enhancement measures are suggested; for negative impacts suitable mitigation measures has been included. Detailed of potential environment issues and its management measures are outlined in ESPPF. Apart from this, DPN has developed an Environment Management Plan (EMP) (Ref.: Annex.-A attached in ES) which includes detail of anticipated impacts along with mitigation measures, monitoring and implementation schedule for its transmission and distribution projects. The EMP provisions shall be made part of bidding/contract document for proper implementation by the Contractor. Summary of key potential environmental issues and its management measures is presented below in **Table 6.3**.

TABLE 6-3: POTENTIAL ENVIRONMENTAL ISSUES AND ITS MANAGEMENT MEASURES

S.N.	Potential Issues	Management Measures
1.	Minimising adverse impact on forests	DPN endeavors to circumvent / lessen environmentally sensitive areas such as forest and other ecologically fragile/ sensitive areas through optimization of route including use of modern tools like GIS/GPS and other modern techniques.

S.N.	<b>Potential Issues</b>	Management Measures
		However, in case of felling of tress in natural forest outside designated forest areas (which are not covered under the Forest Conservation Act vide Notification No. FOR-58/82 dated 03-07-1986). DPN/IA shall provide fund for compensatory afforestation for planting 3 trees for every tree to be felled subject to availability of land. However, in legally designated forest areas, provisions of the Forest (Conservation) Act, 1980 shall prevail.
2.	Clearing/Lopping of trees	Use of extended/special tower to reduce RoW and impact on trees.
3.	<ul><li> Vegetation damage</li><li> Habited Loss</li></ul>	To minimise damage to vegetation and habitat fragmentation, DPN utilizes hand clearing and transportation of tower material by head loads into forestland and other land as well, wherever possible.
4.	<ul><li> Habitat fragmentation</li><li> Edge effect on flora &amp; fauna</li></ul>	DPN maintains only a 3m wide strip for O&M and allows for regeneration of vegetation in the other one or two strips and beneath the transmission lines to avoid habitat fragmentation and edge effect. In hilly area this can possibly be totally avoided.
5.	Chances of accident involving elephant in the specified corridor due to placing of poles	DPN shall try to avoid such area to the extent possible. However, in case avoidance is not possible, suitable design modification in the pole like provision of spike guards, barbed wire fencing or any other arrangement shall be incorporated in such location, if required
6.	Chemical contamination from chemical maintenance techniques	DPN does not use chemicals for forest clearance/ RoW maintenance.
7.	Poly-Chloro-Biphenyls (PCBs) in electrical equipment.	DPN use mineral oil in electrical equipments. Specification of oil containing PCB less 2 mg/kg (non -detectable level) stated in the tender document.
8.	Change in land use and population relocation due to towers/poles	DPN does not acquire land for its transmission towers. It pays compensation for any crop loss and damage caused during its activities. DPN allows regeneration and cultivation beneath the towers for Transmission Line (TL), around poles/ structures and lines.
9.	Induced secondary development during construction	DPN operations are short-lived and do not induce secondary developments during construction.
10.	Erosion of soil and drainage along the cut and fill slopes in hilly areas	DPN would ensure that all cut and fill slopes in TL/ Distribution Line (DL) are adequately protected using standard engineering practices including bio-engineering techniques wherever feasible. All drainage channels along or inside substations shall be trained and connected to main or existing drainage to avoid any erosion due to uncontrolled flow of water.

S.N.	<b>Potential Issues</b>	Management Measures
11.	Avian hazards from transmission/distribution lines and towers	Avian hazards mostly encountered in bird sanctuaries area and fly path of migratory bird predominantly related to nesting site. Although the incidence of avian hazards is rare due to the distance between the conductors. DPN shall take all possible precaution to avoid these areas by careful route selection. However, bird guards are provided to prevent any avian hazards.
12.	Air craft hazards from transmission lines and towers	DPN as per the requirement of IS 5613 of July'94 provides aviation markers, night-lights for easy identification of towers in notified/selected areas.
13.	Health and safety of worker/employee/comm unity	During construction the health and safety aspects of workers and nearby community shall be implemented through contractors with due diligence and compliance of required regulation/guideline through a safety. DPN uses best available technology for lines and do not cause any hazards to health and safety.
14.	Fire Hazards	Fire hazards are mostly occurred in forest area. However, DPN uses state of art automatic tripping mechanism for its transmission/distribution and substations that disconnect the line in fraction of seconds to prevent fire hazards. The Forest Department also takes precaution like maintaining fire line in the cleared forest area to avoid spread of fire.
		Firefighting instruments including fire extinguishers are kept in appropriate place for immediate action in case of any fire hazard.
15.	Pollution	Although pollution is not an issue with transmission/ distribution projects still DPN will make efforts to further minimise it. Sites are cleared of all the leftover materials and debris to avoid any chance of pollution.
16.	GHG (SF <sub>6</sub> Gas)	Although leakage of SF6 is not a major issue, DPN will make efforts to reduce the leakage through regular monitoring installing gas pressure monitor/ leak detectors in Circuit Breakers.

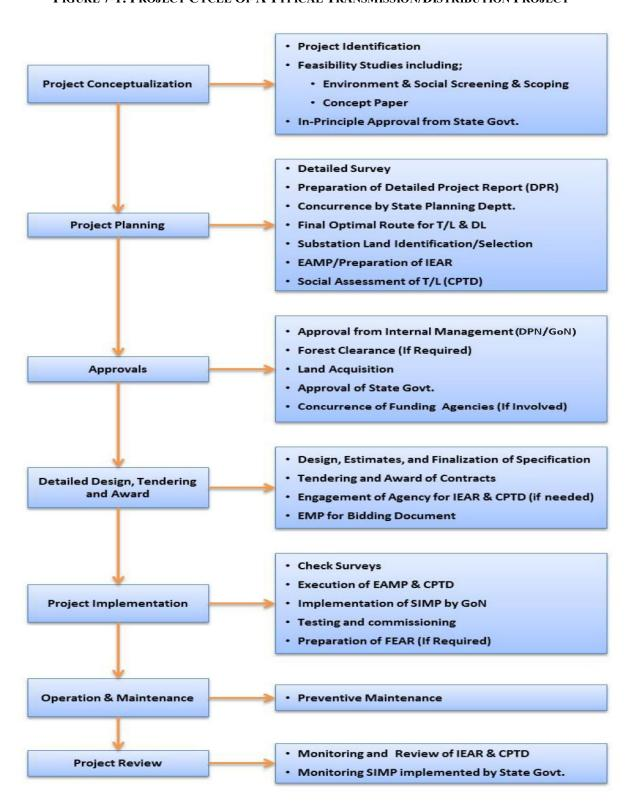
# 7. Integration of Environment and Social Management Measures into Overall Project Cycle

In the previous section, ESPPF outlines various management measures to address the potential environment and social impacts based on the outcome of identification and impact assessment process during different stages of project activities. In order to address identified environment and social issues due to proposed project interventions, the suggested management measures has been dovetailed in to the project cycle so that it can be taken care off at appropriate level and at appropriate time (refer ESPPF for detail management procedures). **Figure - 7.1** and **7.2** below illustrates link between different stages of project cycle and management measures to be undertaken to address the environment and social issues.

## 7.1 Project Cycle

- In order to address environmental and social issues arising out of construction, operation and maintenance of transmission and distribution projects in the State of Nagaland, it become pertinent to study the typical DPN's project cycle so as such issues are attended at appropriate time. The key milestones of such projects cycle are:
  - Project Conceptualization;
  - · Project Planning;
  - Approval;
  - Detailed Design and Tendering;
  - Project Implementation;
  - Operation & Maintenance; and
  - Review
- Figure 7- 1 outlines the detailed process of typical transmission/distribution project and same is described in subsequent sections

FIGURE 7-1: PROJECT CYCLE OF A TYPICAL TRANSMISSION/DISTRIBUTION PROJECT



#### 7.1.1 Project Conceptualisation

- 59 DPN identifies the need for a new project in consultation with the Central Electricity Authority (CEA) and Regional Electricity Boards (REB). A power transmission project is identified according to the demand and supply of a given region based on generating utilities.
- Subsequent to identification based on the above requirements, initial feasibility studies are carried out that includes technicality, environmental, social, economic, and financial assessments. The project is prioritized and implementation schedule is developed. As a fully owned Govt. Utility feasibility study is carried out by the Chief Engineer's Office (Directorate) for the internal approval of the Department of Power headed by Commissioner & Secretary, Govt. of Nagaland. During the feasibility study, DPN develops various options for the location/siting of transmission/distribution lines and construction of substations/DTs considering avoidance of environmentally and socially sensitive area. During desk study various options of line routes are plotted on a Forest Atlas map or SOI (Survey of India) map or Google Earth map using a "BEE Line" (the shortest distance between origin of proposed Transmission Line (TL)/Distribution Line (DL) and the substations sites) avoiding environmentally and socially sensitive area. At least 3 (three) alternative are marked subject to site verification.
- During the route alignment surveys/walkover surveys, all possible efforts are made to avoid forest, sacred grove, and archaeological sites, historical and cultural places etc.
- Based on the above studies a concept paper is prepared indicating all the components environmental, social, techno-economic and cost estimate. Approval for the "Concept Paper" is obtained from the State Govt. Since financial approval of project may take longer time, certain critical project preparatory activities, such as preliminary or detailed survey, forest clearance, and land acquisition process are initiated with special permission of the State Govt. Such provisions/actions also facilitate more in-depth and timely assessment of environment & social issues due to availability of better lead time. In case of transmission project this "Concept Paper" after the appraisal/ recommendation of DPN, is forwarded to Planning Deptt., GoN for the in-principle approval and subsequent Budget allotment or posing to different funding agency. For distribution project the 'Concept Paper' after the appraisal/ recommendation of DPN, is forwarded to Planning Department, GoN for in-principle approval under State plan other than RGGVY- Rajiv Gandhi Grameen Vidyutikaran Yojana (RGGVY)/ Accelerated Power Development and Reform Program (APDRP)/ Restructured-Accelerated power development and Reform Program(RAPDRP) scheme under GoI.

#### 7.1.2 Project Planning

- Planning stage is started with preparation of Detailed Project Report (DPR). During this stage, detailed surveys are carried out and two or three route alternatives are studied in detail. Field officers record all critical information such as rivers, hills, railway crossings, telephone, and power transmission lines. Additionally, environmental and social details are also noted in the prescribed pro-forma for evaluation of alternatives (**Annexure-15**). Village Council and the community/ individuals are also consulted during the survey.
- During such survey further attempt is made to minimize involvement of forestland and areas of significant natural resources, human habitation and areas of cultural importance by realigning the route for optimization, if possible. If forestland is unavoidable after completion of survey on the finalized route, environmental assessment limited to forest area is undertaken by DPN with the help of authorized agencies (Forest Department/GoN) to formulate forest proposal including its assessment and management plan. Local forest authorities certify that the final route so selected involves the barest minimum of forestland. The complete forest proposal is processed and recommended/forwarded by GoN to MoEF for obtaining forest clearance with an undertaking from DPN to bear the cost of compensatory afforestation, NPV etc. as per guidelines. In case of forest under Village Council, NOC of the Council is required. Similarly, in non-forest land under the Village Council area, it is important to obtain the consent of the village council and also the land owners. Consultations are held with the village council for identification of the landowner and obtaining their consent for the RoW. In case of community owned land the NOC is obtained from the village council only.
- DPN identifies number of probable substation sites suiting technical requirement based on data collected as per the checklist (refer **Annexure -16**) and a comprehensive analysis for each alternatives carried out. The analysis considers various site specific parameters that includes infrastructure facilities such as access roads, railheads, type of land viz. government private land, agricultural land; social impacts such as number of families; including its cost aspect also. An initial examination of the selected site is done to ascertain the scope and extent of social assessment. This helps in selecting particular land for substation with minimal impact after doing comparison assessment. Thereafter, DPN proposes for Land Acquisition other than Govt. land to the GoN, which in turn process the request as per the RFCTLARRA, 2013 for acquisition.
- After identification and assessment of possible impacts, project specific Environment Assessment Management Plan (EAMP) is prepared including the Initial Environment Assessment

Report (IEAR) to mitigate adverse impact arising due to project activity. In case of lines passing through protected areas additional studies would be conducted by independent experts/consultants to ascertain the impacts on the bio-diversity. The terms of reference for Bio-Diversity studies in provided in **Annexure -17**. Similarly Social Assessment of transmission line is also undertaken to develop a project specific Management Plan in the form of Compensation Plan for Temporary Damages (CPTD). The CPTD is a document prepared after social assessment of likely impacts on land by installing towers or poles during construction of transmission/distribution lines. The CPTD also contains the compensation procedure for tree/crop/land damages as per the prevailing regulation/guidelines.

#### 7.1.3 Project Approvals

The DPR so finalized and recommended by DPN is forwarded to State Govt. and funding agency (if applicable) for concurrence and fund/budget allocation.

#### 7.1.4 Detailed Design and Tendering

DPN after detailed design, finalization of specifications for lines and substations start the tendering process and contracts are awarded to competent contractors through bidding process. Similarly engagement of agency (if required) for IEAR and CPTD implementation is also undertaken. During bidding process, project specific EMP is included in the contract document for implementation by the contractors/subcontractors.

#### 7.1.5 Project Implementation

- Before the start of implementation, DPN informs the general public about the project and invites their suggestion, if any. When construction starts DPN's field staff and contractors conduct check survey to authenticate tower spotting done in the profile based on detailed survey.
- DPN's field staff and contractors conduct check survey to verify the ground profile and make necessary changes wherever required. Field staff fixes tower spots and heights (extensions) wherever necessary for tension towers. Construction work is then initiated for transmission /distribution line followed by tower/pole erection & stringing. Simultaneously works of substation are also initiated. Due care is taken to minimize / mitigate environmental impacts. Once the check survey is completed, DPN approach District Administration for acquisition/procuring the land. Negotiations are held with the owners of the land for compensation towards locating the tower/pole. The payment of

compensation has been made as per the rates assessed / fixed by the Deputy Commissioner / District Collector. The consultation with the land owners is primarily limited to their agreeing to part with their land and receiving compensation. In case there are any grievances regarding the tower location, consultation are held with the owner to resolve them and also convince them to part with their land. The District Administration also gets involved in the process. However, in case they fail to come to a consensus then the tower locations may be shifted meeting technical requirements.

DPN also give utmost importance health & safety of workers, employees and nearby communities. During construction the health and safety of workers and nearby communities shall be taken care by contractors by compliance of required regulation/guideline through a "Safety Plan" (refer **Annexure -7** for checklist for health & safety and **Annexure-18** for Safety Plan). Before test charges both transmission/distribution lines and substations, pre-commissioning check and testing are rigorously done by DPN to ensure safety of commissioning of the project/subproject. Implementation of IEAR and CPTD are also to be taken up in parallel to above work.

## 7.1.6 Operation and Maintenance

DPN continuously monitors the transmission/distribution lines and substations for smooth operation. These lines and substations are patrolled regularly to identify faults and its rectification. The site offices carry out monitoring of line in accordance with the checklists provided for inspection of transmission / distribution lines and substations (Annexure - 19).

## 7.1.7 Project Review

DPN's site managers review the lines and substations on a daily basis including review of issues related to environment & social aspect. The ESMU also undertake monthly review of all such issues along with the progress of implementation of IEAR/ CPTD/ SIMP etc. The head office of DPN monitors construction, technical, environmental, and social components of the power transmission/distribution projects on quarterly basis.

Project Identification. E&S issue Identification Project Conceptualization E&S Screening & Scoping Feasibility Study including Environmental & Report as Social Screening and Scoping part of Concept Paper Appraisal of Concept Paper by DPN Mgmt. In-Principle approval by State Govt. E & S Screening & Assessment of E & S issues for TL/DL during E&S Assessment Scoping for substation **Detailed Survey** Project Planning & Social Assessment of T/L Preparation of Forest Proposal (if required), · Substation Land Identification / Selection **Public Consultation as** Preparation of IEAR & CPTD part of IEAR **MoEF for Forest** Project **Funding Agency** Clearance DPN/GeN E&S Management (If Applicable) GoN for Land **Detailed Design** & Tendering Engagement of Agency for EAMP & Social Impact Management Plan CPTD (if needed) (SIMP) including SIA, RAP, Public Hearing & Disclosure by GoN as Per EMP part of Contract/Bidding RFCTLARRA, 2013 document. Implementation Implementation of IEAR/CPTD for TL/DL of SIMP by RoW Clearance Implementation GoN as per E&S Plan Implementation Compensatory Afforestation Project RFCTLARRA, Crop/Tree Compensation 2013 Public Consultation Possession of land for Substation Preparation of FEAR (if required) Periodic Performance Review Supervision & Maintenance Operation & DPM Review by GoN **Domestic/External Funding Agency** 

FIGURE 7-2: ENVIRONMENTAL AND SOCIAL MANAGEMENT PROCEDURE

Annual Review

## 7.2 Project Conceptualization

- Conceptualisation of projects/subprojects necessarily entails identification of potential E & S issues that may require evaluation in relation to its nature, magnitude and measures to address them. Screening and scoping process enable this evaluation. In fact, the environmental screening and scoping report forms an integral part of project feasibility study i.e. 'Concept Paper', which is put up to State Government for in-principle approval of the project after appraisal/ recommendation of DPN management. The E & S issues identification process for any DPN project will include the following:
  - E & S screening and scoping for transmission/distribution lines
  - Appraisal/approval of Concept paper by Internal Management & State Government.
- 75 The objectives, process and output of each of these steps are discussed below;

#### 7.2.1 Environment & Social Screening and Scoping for Transmission/Distribution Lines

#### A. Objective

To identify environmental and social sensitive areas, issues, and possible management
measures for all the alternatives routes for comparative study and analysis, suggest any other
alternative if necessary and to outline scope of environmental assessment and management
planning after screening.

#### **B.** Process

- The DPN would mark the BEE line and at least 3 alternatives on a topographic sheet, satellite imagery or any higher level map of 1:50,000 scale. The map should show the environmental and social sensitivities (e.g. settlements, forests, vegetated areas, terrain, water bodies and water courses, administrative boundaries etc.).
- DPN will identify the environmental and social sensitivities along the BEE line based on secondary information (topographic sheet, forest atlas, satellite imagery and census record). Field Units would carry out spot verification or walk-over survey to confirm the environmental and social sensitivities identified during the desktop review. They would also identify alternatives to circumvent the environmental and social issues. Environmental and social details are also noted (refer Annexure- 15 for alternative analysis format to gather relevant environment and social information for transmission lines and substations).
- During walkover survey/ spot verification, consultations are held with the village council to
  obtain their consent and also the landowners for routing the line along the village. Views of

public and any other related information (like public views and necessary inputs about surroundings/ villages/crops etc.) are noted for screening/scoping. After comparison and analysis of all E & S parameters so gathered for all alternatives and considering other significant economic benefit associated with the project/subproject, the most optimum route having minimum environment & social impact is selected for further investigation.

• Site office will consults with state forest departments if the line is passing through forest areas. Revenue authorities will be consulted for their views on revenue/other lands.

## C. Output

• Environmental & social screening and scoping report as part of the Concept Paper detailing environmental and social issues, environmentally sensitive areas etc.

### 7.2.2 Approval

The Concept Paper is apprised by the internal management of DPN and forwarded to the State Government for approval.

## 7.3 Project Planning

- At this stage detail study and survey of the route alignment is carried out and route alignment is finalised for transmission/distribution line. Also tentative locations of substation are identified and E&S screening is conducted. After screening and scoping exercise, specific management plan is prepared for the project. Following activities are conducted in this stage;
  - Environment and Social Screening & Scoping for substation
  - Environmental Assessment and Management Planning (IEAR)
  - Social Assessment for TL (CPTD)

#### 7.2.1 Environment and Social Screening for substation

## A. Objectives

 To identify environmental and social sensitivities associated with the project and to outline scope for land acquisition

### **B.** Process

• DPN will identify tentative locations of the substation on village/revenue map and collect information from secondary source as per checklist (Annexure -16).

- Field office would carry out spot verification to confirm the environmental and social sensitivities identified during the desktop review. Consultation would also be initiated with the village council and the headman of the village for the availability of land in the village. Efforts are also made to identify the owner of the land from the village council and ascertain his willingness to part the land. Based on the findings, detail analysis of each alternative including no of PAP's, CPR religious and social utilities etc the analysis would be carried out.
- Field office will consult revenue authorities for their views on selected sites and shortlist the
  optimum site.

### C. Output

• E&S screening and scoping document would detail the E & S issues, views of revenue dept. & feasibility of land acquisition.

#### 7.3.2 Environmental Assessment and Management Planning

### A. Objectives

• The objective of the stage is to prepare IEAR along with the EAMP

#### **B.** Process

• While finalizing the route alignment during detailed survey, the involvement of forest area is ascertained. If protected areas (Wildlife Sanctuaries, National Parks, Biosphere Reserves, etc.) or any notified/recognized migratory path/fly path is encountered in spite of utmost care/optimization, a separate biodiversity assessment study through an independent expert/agency shall be carried out as part of the Environment Assessment (EA) process. The Terms of Reference of the biodiversity assessment study is provided in Annexure - 17. In case of forest involvement, forest proposal is prepared for transmission/distribution line with the help of Forest Department which includes details of species and girth wise classification of trees to be felled, cost benefit analysis, identified degraded forest land, details of Compensatory Afforestation (CA) enumerated on a map and preparation of CA scheme. Various digitalized map of diverted and CA area, NOC/certificate from DC under FRA, 2006 etc. are submitted along with the forest proposal. In case of village/community, individual forest, DPN shall obtain NOC from the Village Council or individual respectively before the formal process of forest clearance can be initiated.

- DPN would prepare IEAR detailing significant E&S issues identified during screening and scoping and would formulate a project specific Environment Management Plan (EMP) (Refer Annexure -20 for contents of IEAR).
- Public Consultations are carried out for the final route alignment/site to ascertain views/suggestion of public, affected person and other stakeholders.

#### C. Output

• The IEAR details out potential E&S issues and associated with the specific transmission /distribution line. The management measures to overcome these are specified in the EAMP and Biodiversity Assessment Report (if applicable).

## 7.3.3 Social Assessment for Temporary Damages for TL (CPTD)

### A. Objectives

• To prepare Compensation Plan for Temporary Damages (CPTD)

#### **B.** Process

- On identification of the route for laying transmission line, DPN will access all likely damage to the land due to foundation, erection, and stringing works.
- DPN will prepare management plan to minimize damage and compensation plan for temporary damages in consultation with revenue dept. and affected persons. The compensation plan will be periodically updated during check survey and finalization of tower location (refer Annexure - 21 for contents of CPTD).

### C. Output

• CPTD detailing assessment of temporary damages and associated management measures including compensation plan.

## 7.4 Approval

Environment and social management steps are initiated during approvals stage of project cycle. The Detail Project Report including the EAMP, after recommendation of internal management, is forwarded to State Govt. and funding agency (if applicable) for concurrence and budget allocation/funding. Procedure of forest clearance (If needed) is initiated by submitting forest proposal to concerned authority. If land acquisition is involved, request/indent for the same is to be placed to State Government as per RFCTLARRA, 2013 (The process of acquisition would not be

initiated unless RFCTLARRA, 2013 is approved by State Legislature). During this stage, following activities are undertaken:

- Forest Clearance for land under FCA 1980
- State Government Approval
- Social Impact Management Plan (SIMP) for substation
- Funding Agency Concurrence/Acceptance (if applicable)

#### 7.4.1 Forest Clearance

#### A. Objectives

• To obtain forest clearance from MoEF

#### **B. Process**

- DPN submits a forest proposal request through online on MoEF forest clearance web portal (http://forestsclearance.nic.in). The forest proposal is processed only after the NoC is obtained from the village council for lines passing through village council owned forest. On receiving the request Nodal Officer (NO) after scrutiny forward the same to concerned Divisional Forest Officer (DFO) for assessment of the land proposed to be diverted for the transmission/distribution line and for formulation of proposal.
- After formulation, DFO recommend the proposal to CF (Conservator of Forests) and again send to CCF to NO and PCCF (Principal Chief Conservator of Forests) who will forward it to State Secretary of Forests and finally to MoEF.
- Forest clearance is issued in two stages Stage-I & Stage-II. Stage-I approval is conditional on DPN on depositing the cost of compensatory afforestation and Net Present Value to forest Dept. and fulfilling any other stipulated conditions. Work in forest area can be undertaken after realizing the fund by MoEF deposited towards CA & NPV by DPN. State Govt. informs MoEF about compliance of conditions and MoEF grant final approval.

## C. Output

Forest clearance from MoEF

## 7.4.2 State Government Approval

#### A. Objectives

• To obtain approvals from GoN for DPR for budget allocation/fund

#### **B. Process**

 DPN submits DPR along with technical details including cost and the environment and social component of the project to State Govt. through Power Department and State Planning Department.

## C. Output

• Approval of State Govt. for the project

## 7.4.3 Social Impact Management Plan (SIMP) for substation (if applicable)

## A. Objectives

• To prepare SIMP by State Government

#### **B.** Process

• On confirmation of the scheme, the DPN would submit a proposal for land acquisition detailing the extent of land and the affected area to be notified and acquired for the project by the State government. In accordance with the RFCTLARRA, 2013 the responsibility of preparation of the SIMP rests with GoN. The preparation of the SIMP including the SIA, RAP, and the Public Disclosure would be carried out by the Rehabilitation and Resettlement Commissioner of the State Government. Procedures expected to be adopted by GoN is described below.

### 1. Establishment of Institutions

As per RFCTLARRA, 2013 the following bodies are to be established permanently in the state (to cater to all projects proposed in future):

- The State Social Impact Assessment Unit;
- The office of the Commissioner Rehabilitation & Resettlement;
- The State Level Monitoring Committee;

For a particular project, the following bodies will be established

- The Expert Group to appraise the SIA;
- The office of the Administrator Rehabilitation & Resettlement;
- Project Level Committees.

## 2. Social Impact Assessments<sup>15</sup>

- State SIA Unit, after the receipt of a request from GoN, will prepare a detailed project specific Terms of Reference (ToR) for each proposed case of land acquisition,
- Based on the nature and extent of the work involved, costs involved are decided and require to
  depositing the same with the Unit.
- SIA Unit deploys an external professional agency (or individuals) for the conduction of SIA.
- The first step in the SIA will involve building up a detailed understanding of the proposed project and reviewing its stated public purpose. The project should be screened to ensure that it meets the cause of "public purpose".
- The SIA shall conduct a detailed land assessment, list out accurately the number of PAPs, socio-economic as well as cultural profile of the PAPs as well as that of their environ, and asses the nature and extent of impacts likely to occur as a result of the project intervention.
- Impacts are to be identified at different phases of the project cycle- planning, construction and O&M. Same time efforts are to be made on assessing: (i) direct/ indirect impacts; and (ii) differential impacts on women, children, elderly and disabled. The latter can be done through gender impact assessments and/ or vulnerability and resilience mapping.
- Following the above assessment, a SIMP is prepared encompassing a comprehensive compensation as well as R&R entitlements in respect of each PAP.
- Formal public hearing/s will be held in the affected areas with the specific purpose of
  presenting the main findings of the SIA, seeking feedback on its contents, and making sure
  that any omissions or additional information and views are incorporated into the final
  documents. These hearings will be held in all the GPs and/ or Village Council whose lands are
  proposed to be acquired.
- Explicit consent will be required in the case of lands in respect of tribal areas from Village Councils.
- Every Social Impact Assessment (SIA) conducted will be formally appraised by an Expert Group, which will then make a written recommendation to the Government on whether or not the proposed land acquisition should proceed. Final decision to accept or not, and go ahead or not, rests with GoN.

\_

 $<sup>^{15}</sup>$  The responsibility to carry out SIA and preparation of R & R Plan , its disclosure, approval etc. is in the domain of State Government and not under Utility (DPN)

#### 3. Disclosure

The final SIA Report and SIMP will be published in the local language and made available:

- Village Councils, Municipal Corporation and the offices of the District Collector, Sub-Divisional Magistrate and the Tehsil;
- Published in the affected areas; and
- Uploaded on the websites of the government.

## 4. Compensation and Rehabilitation and Resettlement (R&R)

- Based on the SIMP, the Collector shall discuss the Package in a meeting with the Rehabilitation and Resettlement committee at project level, and submit the Package to Commissioner Rehabilitation and Resettlement along with his/her remarks.
- The Commissioner Rehabilitation and Resettlement shall, after due vetting, accords approval to the scheme and make it available in public domain.
- After approval of R & R plan by Commissioner R & R, the Collector shall issue two awards
  one for land compensation based on procedures described in act & State's rules and second for
  R & R as per approved SIMP.

#### 5 Special Provisions for SCs/STs

As far as possible, no acquisition of land shall be made in the Scheduled Areas and where such acquisition take place it shall be done only as a demonstrable last resort. In addition to the R&R package, SC/ST families will be entitled to the following additional benefits;

- One time financial assistance of Rs. 50,000 per family;
- Families settled outside the district shall be entitled to an additional 25% R&R benefits;
- Payment of one third of the compensation amount at very outset;
- Preference in relocation and resettlement in area in same compact block;
- Free land for community and social gatherings;
- In case of displacement, a Development Plan is to be prepared
- Continuation of reservation and other benefits of Schedule V and Schedule VI area from displaced area to resettlement area

## C. Output

• Social Impact Management Plan (SIMP) including SIA, RAP, and Public Disclosure by GoN.

## 7.4.4 Funding Agency Concurrence/Acceptance (if applicable)

## A. Objectives

• To obtain concurrence of funding agencies related to E & S components of the projects

#### **B. Process**

• DPN submits DPR and various reports on environment and social like IEAR, CPTD to funding agencies for appraisal and concurrence

## C. Output

• Acceptance/concurrence of funding agencies

## 7.5 Detailed Design & Tendering

- During this stage, following environment & social management activities are undertaken;
  - DPN shall either implement IEAR/CPTD in-house or engage outside agencies that are capable of executing such task
  - Project specific EMP to be made part of contract/bidding document for implementation by contractors/subcontractors

## 7.6 Project Implementation

- During this phase, various environment and social management plan prepared for the project are implemented and monitored. This includes;
  - Execution of EMP & EAMP
  - Execution of CPTD

### 7.6.1 Execution of EMP & EAMP

## A. Objectives

• To undertake environmental management works

#### **B.** Process

 EAMP (IEAR) is implemented taking into account appropriate working clearance & ROW (by cutting/ felling/pruning trees etc. and other measures identified in clearance). Forest dept. undertakes CA Scheme.

- Other mitigation measures enlisted in EMP are executed by DPN and Contractor.
- DPN shall initiate the process (for WB funded projects) and prepare a Final Environmental Assessment Report (FEAR) (refer **Annexure -22** for contents of FEAR).

#### C. Output

• Tangible proof of execution of EMP/EAMP and preparation of FEAR containing compliance of mitigation measures as listed in IEAR, EMP implementation and details of forest clearance.

#### 7.6.2 Execution of CPTD

#### A. Objectives

• To carryout social management works as prescribed in CPTD

#### **B.** Process

DPN will pay the compensation in consultation with revenue authority and affected persons
and execute any other measures as agreed and documented in the CPTD for transmission lines.

## C. Output

• Tangible proof of execution of social management measures and RoW free of encumbrance.

## 7.6.3 Execution of SIMP (if applicable)

#### A. Objectives

• SIMP to be executed by GoN as per RFCTLARRA, 2013

## **B.** Process

- The execution of the SIMP is the responsibility of the GoN. However, the following process is to be facilitated by DPN:
  - DPN deposits cost for land and R & R measures as per award issued under RFCTLARRA, 2013 to concerned authority/State Government.
  - Transfer of compensation and monetary R & R benefits to affected persons account by GoN.
  - Possession of land by DPN.

## C. Output

· Possession of land

## 7.7 Operation and Maintenance (O&M)

The environment & social works undertaken in earlier phase of project cycle are monitored in this period

## 7.7.1 Environmental Monitoring

## A. Objectives

• To monitor work undertaken as part of EAMP

#### **B. Process**

- Regular patrolling of RoW and CA (both for legal forest and Individual/community forest)
- Monitoring of substation on daily basis
- Others mitigation measures outlined in EMP are monitored and supervised as per the plan
- Periodic monitoring report would be prepared not only on the observation of the EAMP
  Implementation but also will include the corrective actions which have been proposed and the
  action plan for the implementation of such actions.

#### C. Output

• Periodic monitoring reports containing updates of execution of EAMP execution.

#### 7.7.2 Social Monitoring:

## A. Objectives

• To monitor work undertaken as part of CPTD & SIMP

#### **B. Process**

- CPTD implementation.
- If land acquisition is involved, DPN (as member of State R & R committee) monitored SIMP implemented by GoN as per the provisions of RFCTLARRA,2013

## C. Output

• Periodic monitoring reports containing updates of execution of CPTD and SIMP execution.

#### 7.8 Review

• Circle office of DPN shall monitor and review of E&S activities of the Transmission and Distribution project on monthly basis along with field office.

- The implementation/performance of environmental and social management measures along with other project works shall be reviewed by DPN initially every quarter for a period of at least 1 (one) year as this ESPPF will be inducted in its functioning first time in implementation of DPN's Transmission/ Distribution Project.
- DPN shall undertake annual review of ESPPF implementation to obtain feedback on problems/limitations/stakeholders expectations for deliberations and incorporating changes/improvement in the document for its smooth implementation.
- A summary of the processes DPN will follow for environmental and social management are summarized in **Table 7.1** below.

TABLE 7-1: ENVIRONMENTAL AND SOCIAL ASSESSMENT &MANAGEMENT PROCESS OF A TYPICAL T & D PROJECT

Milestones	Objectives	Process	Responsibility	Product/Decision
I. Project Conc				
1.Environmental and Social Screening & Scoping for Transmission /Distribution Lines	<ul> <li>To identify environmentally and socially sensitive areas, issues and possible management measures</li> <li>To suggest alternate transmission line routes, if necessary</li> <li>To outline the scope of Environmental Assessment (EA) and Social Assessment (SA) studies</li> </ul>	<ul> <li>Screen and scope Transmission Lines from an environmental and social perspective</li> <li>Desk Review</li> <li>Spot Verification</li> <li>Informal Public Consultation</li> <li>Consultation with Forest Dept.&amp; Revenue Authorities</li> </ul>	<ul><li>ESMU</li><li>Engg. Dept.</li><li>Field office</li></ul>	<ul> <li>Environmental &amp; Social screening and scoping documents as part of Concept Paper.</li> </ul>
2.Environmental & Social approval	■ To obtain environmental & social approvals from the DPN management and In-principle approval by State Govt.	<ul> <li>Submit 'Concept Paper' (with E&amp;S screening &amp; scoping details) to DPN Management</li> <li>Submit 'Concept Paper' (with E &amp;S screening and scoping details) for In-principle approval by State Govt.</li> </ul>	<ul> <li>Engg. Dept</li> <li>Field office</li> <li>Circle office</li> <li>Engg. Dept</li> <li>Circle office</li> </ul>	<ul> <li>DPN Appraisal.</li> <li>In-Principle approval by State Govt.</li> </ul>
II. Project P	lanning		'	
1.Environmental and Social Screening and Scoping for substations	<ul> <li>To identify substation lands avoiding/ minimising environmentally and socially sensitive areas,</li> <li>Selection of proper site which has minimal impact</li> <li>To suggest alternate substation sites, if necessary</li> <li>To outline scope of land acquisition</li> </ul>	<ul> <li>Screen and scope substation sites from an environmental and social perspective</li> <li>Desk Review</li> <li>Spot Verification</li> <li>Consultation with Revenue Authorities</li> <li>Informal Public view</li> </ul>	<ul><li>Engg. Dept.</li><li>Circle office</li><li>Field office</li></ul>	Environmental & social screening and scoping documents for substations
2.Environmental Assessment & Management Planning	■ To prepare IEAR for the project/sub-projects.	<ul> <li>a. Forest Areas</li> <li>Tree Enumeration</li> <li>Cost-benefit Analysis</li> <li>Compensatory Afforestation</li> <li>b. Other Areas</li> </ul>	<ul><li>Circle office</li><li>Field Office</li><li>Auth. Agencies</li></ul>	<ul> <li>IEAR</li> <li>Environmental         review</li> <li>Forest Proposal</li> <li>Environmental</li> </ul>

Milestones	<b>Objectives</b>	Process	Responsibility	Product/Decision
		<ul> <li>Undertake environmental review and formulate appropriate management measures</li> <li>Public Consultation</li> <li>To inform/record public views for refinement / review if needed</li> </ul>		Management Measures ➤ Views of Public
3.Social Assessment for Temporary Damages for TL	■ To prepare Compensation Plan for Temporary Damages(CPTD)	<ul> <li>Undertake assessment of land area likely to be affected by putting up tower and line and extent of damages during foundation, erection &amp; stringing works.</li> <li>Formulate appropriate management plan to minimize impact and prepare compensation plan</li> </ul>	<ul><li>Circle office</li><li>Field office</li><li>Authorised</li><li>Agencies</li></ul>	<ul> <li>CPTD</li> <li>Social review</li> <li>Management measures</li> <li>Compensation plan</li> </ul>
III. Project A	approvals  To obtain project approval from	Submit DPR (with EAMP and Social Screening and	■ ESMU	■ Project approved by
1.State Govt.	GoN	Scoping details) to Planning Dept./GoN for their review	■ Engg. Dept.	State Govt.
2.Financial Agency's Acceptance	■ To obtain acceptance from FA for environmental & social components of Concept Paper or IEAR & CPTD	<ul> <li>Submit DPR along with IEAR and CPTD to Financial Agency for acceptance</li> </ul>	■ ESMU ■ EnggDept	<ul> <li>Acceptance/concurren ce by FA</li> </ul>
3.Forest Clearance	■ To obtain Forest Clearance	<ul> <li>Submit forest proposal to concerned authority.</li> <li>Forest Proposal to MoEF for conditional approval after recommendation by GoN</li> <li>Forward Compliance report by GoN to MoEF for Final Forest Clearance</li> </ul>	<ul><li>ESMU</li><li>Site office</li><li>Circle office</li></ul>	<ul><li>Final Forest Clearance by MoEF</li></ul>
IV. Detailed	Design & Award			
1.Environment Assessment and Social	■ To appoint a suitable agency to implement IEAR/CPTD, if required	<ul> <li>Select and appoint suitable agency for IEAR/CPTD implementation, if required</li> </ul>	<ul><li>ESMU</li><li>Circle office</li><li>Site office</li></ul>	<ul><li>Agency appointed for IEAR/CPTD</li></ul>
Management Measures	■ To include EMP part of bidding/contract document for implementation by contractor	■ EMP included in bidding /contract document	<ul><li>ESMU</li><li>Circle office</li><li>Site office</li></ul>	EMP part of contract document
V. Project I	mplementation			
1.Execution of Environmental	<ul> <li>To undertake environmental management work as prescribed</li> </ul>	<ul> <li>Execute environmental management works</li> <li>Appropriate clearance for transmission line ROW,</li> </ul>	<ul><li>Circle office</li><li>Authorised</li></ul>	<ul><li>Environmental management measures</li></ul>

Milestones	Objectives	Process	Responsibility	Product/Decision
Management Works	in environmental assessment management plan	<ul><li>etc.</li><li>Compensatory Afforestation</li><li>EMP by contractor</li></ul>	Agency Field office Contractors	executed
	<ul> <li>Preparation of Final Environment Assessment Report(FEAR), If required (for WB funded project)</li> </ul>	<ul> <li>Compliance to mitigation measures listed in</li> <li>IEAR</li> <li>EMP</li> <li>Forest clearance</li> </ul>	<ul><li>Circle office</li><li>Authorised     Agency</li><li>Field office</li><li>Contractors</li></ul>	■ FEAR for FA
2.Execution of CPTD for TL & SIMP for Substation	■ To undertake social management work as prescribed in CPTD	<ul> <li>Transmission lines</li> <li>Pay compensation in consultation with Revenue         Authority and affected persons as agreed &amp;         documented in CPTD and execute other measures</li> <li>Sub-stations</li> <li>Deposit cost for land and R &amp; R measures as per</li> </ul>	<ul><li>ESMU</li><li>Circle office</li><li>External Agency</li><li>Field Office</li></ul>	Social management measures executed
VI. Operatio	n & Maintenance	award  >Transfer of compensation money to affected persons a/c  >Possession of land	■ DPN	■ Possession of land
1.Environmental & Social Monitoring		<ul> <li>Monitor EAMP measures</li> <li>Maintenance of ROWs</li> <li>Progress on compensatory afforestation</li> <li>Compliance to EMP as per schedule</li> </ul>	<ul><li>Circle office</li><li>Field office</li></ul>	<ul><li>Periodic monitoring reports</li></ul>
		<ul> <li>Monitor CPTD measures</li> <li>Appropriate compensation and other measures during maintenance of towers and lines</li> <li>Monitor SIMP measures undertaken by State Government as per RFCTLARRA, 2013(If land acquisition involved)</li> </ul>	<ul><li>Circle office</li><li>Field office</li><li>Circle office</li><li>Field office</li></ul>	
VII. Project Revi				
• Annual Environmental & Social Review	<ul> <li>To review annually the EAMP and the CPTD of its projects</li> </ul>	<ul> <li>Review and report on environmental and social performance of project during construction operation and maintenance</li> </ul>	<ul><li>Circle office</li><li>Head office</li></ul>	<ul> <li>Annual environmental and social review report</li> </ul>

## 7.9 Risk Management Framework

- 83 Environmental and Social Risk Assessment is a vital part of DPN's environmental and social management strategies. The risk assessment process identifies existing risks, and forecast future potential risks in its power transmission/distribution projects. It is a scientific process that includes Cost Benefit Analysis. The environment and social management procedures developed by DPN evaluate these risks, both qualitatively and quantitatively, and prioritize them. Based on prioritization, environment and social management options are selected.
- DPN's risk assessment process involves several, successive, interactive stages, which have been included in the environmental and social assessment and management procedures and are, listed below;
  - Risk Identification
  - Risk Assessment
  - Risk Characterisation
  - Risk Management
  - Risk Mitigation
  - Risk Preparedness
- DPN, based on its environmental and social risk assessment process, decides on management options to eliminate or minimizes environmental and social impacts. The risk management process includes risk preparedness, risk mitigation and the sharing of liabilities (via Internal Arrangements and Insurance). Responsibilities in the event of occurrence of a risk have been illustrated in **Table 7-2.**

## **Internal Arrangement**

To absorb the risk in the event of its occurrence DPN will strengthen internal capacities. This would include creating funds or supplementing present funds to prepare for contingencies such as major ecological disasters adverse or health impact resulting in environmental human disease.

#### Via Insurance

87 To share risk, DPN will maintain insurance schemes and supplement them to give it fuller coverage as regards environmental and social risks. The only legislation relevant to environmental insurance is the Public Liability Insurance Act, 1991. This Act makes it mandatory for any owner

dealing with and handling hazardous substance to take out an insurance policy. In case of an industrial accident, payment to the victims will be made from the relief funds and insurance cover.

TABLE 7-2: DPN'S RISK RESPONSIBILITY FRAMEWORK

n:	Key Role-players					
Risk	GoN	DPN	Contractor	Insurers		
Non Compliance						
Regulatory <sup>16</sup>	✓	✓	✓	-		
Contractual <sup>17</sup>	-	-	✓	-		
Major hazards, e.g. tower fall during construction	-	<b>√</b>	<b>✓</b>	<b>✓</b>		
During O&M	-	<b>✓</b>	-	-		
Impacts on health <sup>18</sup> etc.	-	✓	-	-		
Force Majeure						
Insurable	-	-	-	✓		
Non-Insurable	✓	✓	-	-		
Inclusion/ Exclusion of concerned Communities	✓	<b>√</b>	-	-		
Public interest mitigation	✓	✓	-	-		

 $<sup>^{16}</sup>$  Regulatory like working in forest/protected areas without statutory clearances.

<sup>&</sup>lt;sup>17</sup> Contractual like noncompliance of condition of clearance like fuel supply to labourer to avoid tree felling, nowork during night times, etc.

 $<sup>^{18}</sup>$ Impact of health like any case of prolonged exposure to Electro-Magnetic Field (EMF).

# 8. Implementation Arrangements

- Ministry of Power (MoP), GoI has appointed POWERGRID as the Design cum Implementation Supervision Consultant (i.e. Project Management Consultant- PMC) now redesignated to Implementing Agency (IA) to the six North East States for the Project. However, the ownership of the assets shall be with respective State Govt's /State Utilities, which upon progressive commissioning shall be handed over to them for taking care of Operation and Maintenance of assets.
- 89 The arrangement for monitoring and reviewing of project from the perspective of environment and social management will form part of overall arrangements for project management and implementation environment. Following implementation arrangement has been proposed at different levels for smooth implementation of this project;

## 8.1 Administrative Arrangement for Project Implementation

- Central Project Implementation Unit (CPIU) A body responsible for coordinating the preparation and implementation of the project and shall be housed within the IA's offices at Guwahati. The "Project-In-Charge" of IA & Head of each of the SPCU shall be a member of CPIU.
- State Project Coordination Unit (SPCU) A body formed by the Utility and responsible for coordinating with IA in preparing and implementing the project at the State level. It consist of experts across different areas from the Utility and shall be headed by an officer of the rank not below Chief Engineer, from DPN.
- Project Implementation Unit (PIU) A body formed by the IA, including members of DPN on deputation, and responsible for implementing the Project across the State, with its personnel being distributed over work site & working in close association with the SPCU/ CPIU. PIU report to State level "Project Manager" nominated by the Project-in-Charge of IA. The IA will have a Core team stationed at the CPIU on permanent basis and other IA officers (with required skills) will visit as and when required by this core team.

## **8.2** Review of Project Implementation Progress:

To enable timely implementation of the project/subprojects, following committee has been setup to review the progress;

- Joint Co-ordination Committee (JCC): IA and SPCU nominate their representatives in a body called JCC to review the project. PMC shall specify quarterly milestones or targets, which shall be reviewed by JCC through a formal monthly review meeting. This meeting forum shall be called as Joint Co-ordination Committee Meeting (JCCM). The PMC shall convene & keep a record of every meeting. MoP, GoI and The Bank may join as and when needed. Minutes of the meeting will be shared with all concerned and if required, with GoI and The Bank.
- High Power Committee (HPC): The Utility in consultation with its State Government shall arrange to constitute a High Power Committee (HPC) consisting of high level officials from the Utility, State/ District Administration, Law enforcement agencies, Forest Department. etc. so that various permission/ approvals/ consents/ clearances etc. are processed expeditiously so as to reach the benefits of the Project to the end consumers. HPC shall meet on bimonthly basis or earlier, as per requirement. This forum shall be called as High Power Committee Meeting (HPCM) and the SPCU shall keep a record of every meeting. Minutes of the meeting will be shared with all concerned and if required, with GoI and The Bank.
- Contractor's Review Meeting (CRM): Periodic Review Meeting will be held by officials of PIU with Contractors at field offices, State Head Quarters (PIU location) and if required with core team of PMC at Guwahati. These shall be called "Contractor's Review Meeting" (CRM). PIU shall keep a record of all CRMs, which shall be shared with all concerned and if required, with GoI and The Bank.
- A review will be held among MoP, GoI, The Bank, State Government., Utility and IA, at four (4) months interval or earlier if needed, primarily to maintain oversight at the top level and also to debottleneck issues that require intervention at GoI/ State Government level. Minutes of the meeting shall be prepared by PMC and shared with all concerned.

## 8.3 Implementation Arrangement for Environment & Social Management by DPN

92 ESPPF implementation requires a robust and efficient institutional framework based on organizational requirements, training needs and information management system. This section captures these institutional arrangements for ESPPF implementation by its employees who collectively have experience of laying and maintaining substations, transmission and distribution lines. Moreover, services of leading environment/social institutes/individual experts specializing in the relevant discipline may be utilized in the initial stage, if needed. Independent specialist may also

be engaged to deal with complex and technical issues like wildlife management. POWERGRID who has also been chosen as Project cum Design Consultant has vast experience of implementation of thousands of kilometers transmission lines in the country and abroad. POWERGRID is also leader in development and subsequent implementation of ESPP in the country. The service of POWERGRID's trained and experience personnel shall be utilized for training and establishment of institutional framework of DPN. Moreover, successful implementation of provision of ESPPF requires involvement and support of higher officials of DPN who shall regularly monitor/review E & S aspects of transmission and distribution project.

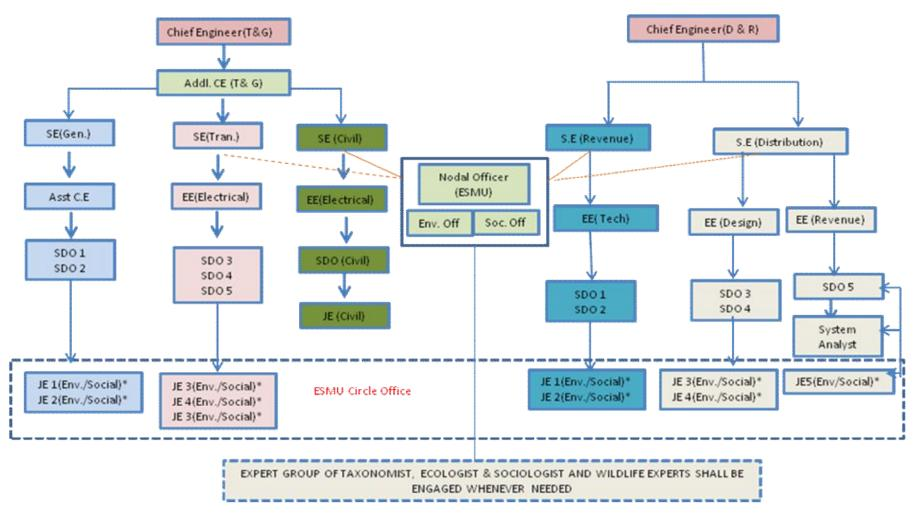
## 8.3.1 Organizational Requirements

- To ensure quality and strengthen organizational systems to enable effective implementation of the ESPPF, DPN sets out procedures and provides an enabling work culture that encourages total involvement of all its personnel. A strategic environment has been adopted within the organizational structure that is marked by:
  - A synchronized system of functioning adopted by Planning and Implementation group, which monitors all activities in the organization
  - An emphasis on intradepartmental approach to all projects, delineation of departmental responsibilities and the delegation and decentralization of authority resulting in a fast response and quick adjustment to change
  - A commitment to provide at all times the best possible time bound quality service in all areas of its operations.
- DPN's commitment to the ESPPF is evolved along these principles. To ensure effective implementation of its ESPPF, DPN will focus on:
  - Strengthening the implementation of the ESPPF by deployment of appropriately trained personnel at key levels;
  - Reinforcing in-house capabilities by working with specialized external agencies;
  - Placing dedicated manpower with specialization in the respective field to deal with and manage the environment and social issues;
  - Reviewing progress of the ESPPF implementation internally or through external agencies
- Head Office will have overall responsibility for construction, operation, and maintenance of transmission/distribution systems apart from providing necessary support services.

## 8.3.2 Organizational Structure and Responsibilities

- An appropriate organizational structure shall have to be developed at the Head Office, Circle Office and site level to help effective implementation of the ESPPF document. The organizational flowchart of DPN for the ESPPF is given in **Figure 8 1** and **Table 8 1**.
- At the Head office level, an Environment and Social Management Unit (ESMU) will be formed under SPIU headed by Addl. Chief Engineer. However, other departments like planning, design deptt. shall extend help for the successful implementation of ESPPF in DPN functioning. The key responsibilities of ESMU will include:
  - Coordinating environmental and social commitments and initiatives with various multilateral agencies, GoN and MoEF.
  - Coordination of all environmental activities related to a project from conceptualisation to operation and maintenance stage.
  - Advising and coordinating site offices to carry out environmental and social surveys and route alignment for new projects.
  - Advising circle/site offices to follow-up with the state forest offices and other state departments for expediting forest clearances and other E & S issues of various projects.
  - Providing a focal point for interaction with the MoEF for expediting forest clearances
  - Training of Circle and Site officials on E & S issues arising out of Transmission/ Distribution projects and their management plan.
  - Training of other departments to familiarize them with the ESPPF document.
- A responsibility allocation matrix has been developed as per **Table 8.1**. This matrix captures the project activities, environmental and social management processes, key indicators to monitor progress, roles, and responsibilities of various stakeholders at different levels and involvement of external agencies.

FIGURE 8-1: IMPLEMENTATION ARRANGEMENT FOR ENVIRONMENT AND SOCIAL MANAGEMENT BY DPN



<sup>\*</sup> Through redeployment of personnel after due training with dual responsibility in the initial stage

TABLE 8-1: RESPONSIBILITY ALLOCATION FRAMEWORK FOR THE E & S ASSESSMENT & MANAGEMENT PROCESS

				Respo	onsibility	
Milestones	Process	Output /	Internal			External
Willestolles	Truccis	Indicators	Preparation /Execution	Review	Approval	Preparation
I. Project Concept	ualisation					
Environmental & Social Screening and Scoping for TL/ D Lines	Screen and scope Transmission/Distribution Lines from an environmental & social perspective	E & S screening and scoping documents as part of Concept Paper	Site office	Engg. Dept. ESMU	DPN Appraisal	Pre-apprisal by Planning Dept., GoN
Environmental & Social approval	Submit Concept paper (with E&S details) for Approval	DPN Appraisal	ESMU Planning Dept.	ESMU Engg. Dept. Planning Dept.	DPN Appraisal	In-principle approval by GoN
II. Project Planning	Ţ,					
Environmental & Social Screening and Scoping for substations	<ul> <li>Screen and scope substations sites from an environmental &amp; social perspective</li> <li>Consultation with Revenue Authorities</li> </ul>	<ul> <li>E &amp; S Screening and Scoping reports for substation sites</li> <li>Scope for land acquisition</li> </ul>	Site office ESMU	ESMU Engg. Dept. Planning Dept.	DPN Approval	Ext. agency like revenue, forest dept etc. for Social Screening & Scoping
Environmental Assessment and Management Planning	To prepare EAMP  TL/Distribution line Substations Public Consultation (line)	Environmental/ Assessment Management Plan	ESMU Site office	ESMU	DPN Approval	State Forest Dept.
Social Assessment for Temporary Damages for TL	To prepare CPTD  • Assessment of temporary damages  • Compensation plan  • Public consultation	Compensation Plan for Temporary Damages (CPTD)	ESMU Site office	ESMU	DPN Approval	Revenue Dept.

				Resp	onsibility	
Milestones	Process	Output /	Internal			External
Micstones	Troccss	Indicators	Preparation /Execution	Review	Approval	Preparation
III. Project Approv	vals					
Forest Clearance	<ul> <li>Submit forest proposal to State Govt</li> <li>Forest Proposal to MoEF for 1<sup>st</sup> stage approval</li> <li>Compliance to MoEF for Final Forest Clearance</li> </ul>	Final Forest Clearance by MOEF	ESMU Site office	ESMU Finance Dept.	DPN Approval	RMoEF/MoEF
State Govt.	Submit DPR (with E & S details) to State Govt.	Project approval by State Govt.	Circle Office Planning Dept.	ESMU Planning Dept.	DPN Approval	Budget/fund allocation
FA Acceptance	Submit IEAR and CPTD to Funding Agencies for appraisal	IEAR and CPTD concurrence by FA	ESMU Planning Dept	ESMU Corp. Planning Dept.	DPN Approval	Detailed appraisal and concurrence
IV. Detailed Design	& Award					
IEAR/CPTD Implementation	Engage authorised agencies for E & S management plan work	Authorised agencies engaged to execute management works	Site ESMU Circle office Engg. Dept.	Planning Dept. ESMU/Circle office Engg. Dept.	DPN Approval	Monitoring /Supervision
EMP part of bidding documents	Project specific EMP to be included in bidding document	EMP part of contract document	Circle office	ESMU	DPN Approval	Monitoring /Supervision
V. Project Impleme	entation					
Execution of Environmental Management Works	Execute environmental management works(IEAR)	Environmental management measures executed	Site office Authorized agency	ESMU / Circle office	DPN Approval	Environment management works executed
Execution of CPTD & SIMP	<ul> <li>Execute CPTD for TL</li> <li>SIMP for Substations (SIA/GoN)</li> </ul>	• CPTD (TL– by DPN) SIA/GoN (for substations)	Site office SIA/GoN	ESMU/Circle office Planning Dept.	DPN Approval SIA/GoN	Social management works executed Possession of Land

			Responsibility			
Milestones	Process	Output /		Internal		External
Micstolics	Troccss	Indicators	Preparation /Execution	Review	Approval	Preparation
VI. Operation & Ma	aintenance					
Environmental & Social Monitoring	Monitor EAMP &CPTD (TL/DL) measures	Periodic monitoring reports	ESMU Site Office	ESMU Circle office	DPN Approval	Periodic monitoring report
	Monitor SIMP Measures by SIA/GoN	Periodic monitoring reports (SIA)	Site office SIA/GoN	O&M circle office	SIA/GoN	Periodic monitoring reports
VII. Project Review						
Periodic Environmental & Social Review	Review and report on E & S performance of project during construction, O &M	Annual environmental and social review report	Site office ESM/Circle office	Planning Dept. Engg. Dept Fin. dept	DPN Approval	FA appraisal GoN

## 9. Training & Capacity Building

- 99 Training and development of employees is an integral part for implementation of ESPPF. Training needs identification has been carried out at Corporate and Field level, based on which focused training modules have been developed for
  - Strengthening in house corporate level capacity to implement the provision of ESPPF.
  - Creating Awareness, providing the tools for implementation of Environmental and Social Policy, and accompanying set of management procedures to all departments
  - Developing competence within key employees to provide training in their respective departments.
- Based on the training needs identification ESMU and Field office are key organizational support groups identified, which need to have the required competence to integrate the ESPPF document within all departments. The skill requirement for these groups is depicted in **Table 9 1**. Based on skill requirement/improvement at all levels for proper implementation of ESPPF, a training programme focusing personnel from Head Office, ESMU and Field office is developed (**Table 9.2**) which will be implemented by the Human Resource Department. These training programs are to be conducted with the help of local and national training institutions and experts in various aspects of environmental and social management.

TABLE 9-1: DPN'S SKILL REQUIREMENT

Milestones	Environment and Social Management Unit (ESMU) at Circle office	Engineering Department	Planning Department	Field office
Environmental & Social Screening and Scoping for Transmission Lines	ESPPF & Project Cycle Dom./Ext. FA Requirement EA & SA process Env. & Soc. issues identification & management technique Negotiation skills Mitigation techniques	E & S issues identification skills EA & SA process		EA & SA process  Env. & Soc. issues identification & management technique Negotiation skills Mitigation techniques
Environmental & Social approval			EA & SA process ESPPF & project cycle FA requirement E&S mgmt. Techniques	
Environmental & Social Screening and Scoping for sub-station sites	Env. & Soc. issues identification skills EA & SA process	E & S issues identification skills EA & SA process		E & S issues identification skills EA & SA process
Environmental Assessment and Management Planning	EA process EM techniques Risk assessment Forest proposal process Comp. afforestation process	EA process EM techniques		EA process EM techniques Risk assessment Forest proposal process Comp. afforestation process
Forest Clearance	Forest proposal process Compensatory afforestation process	Forest clearance process		Forest proposal process Compensatory afforestation process
GoN Approvals	FA requirements Awareness of Central/State laws,		Central and Ext. FA requirements	

Milestones	Environment and Social Management Unit (ESMU) at Circle office	Engineering Department	Planning Department	Field office
	policies on environment and social aspects		Awareness of Central/State laws, policies on environment and social aspects	
FA acceptance	FA requirements Awareness of Central/State laws, policies on environment and social aspects		Central & Ext. FA requirements Awareness of Central laws, policies on E&S aspects	
Social Assessment for Temporary Damages	SA process, Public consult skills SM process	SA process SM techniques		SA process, Public consult skills SM process
Concurrence of FA for CPTD /SIMP			GoI/GoN& Ext. FA requirements Awareness of GoI/GoN laws, policies on env. and social aspects	
Consultation for IEAR/CPTD works	Skill to assess Consultation capabilities to meet IEAR/ CPTD			
Execution of EAMP works	EM techniques Compensatory Afforestation process	EM process		EM techniques Compensatory Afforestation process
Execution of CPTD	SM process SM techniques	SM process		SM process SM techniques
Monitoring	Monitoring Techniques			Monitoring techniques
Annual E & S Review	Review process			

TABLE 9-2: STAFF DEVELOPMENT PROGRAMME

Course	Training Schedule	Duration Of Programme	For Awareness/ Orientation and for Training of Staff	Department
ESPPF Policy Contents of ESPPF How DPN will implement the ESPPF	Workshop	1/2 day or 1 day	All Senior staff (Chief Engineer, Additional Chief Engineer, Superintending Engineer, Executive Engineer and Proposed ESPPF Team at Circle office	All
ESPPF Policy Project cycle E&S assessment and Management process	Workshop	2 days	Proposed ESPPF Team and relevant staff	ESMU Engg. Dept. Planning Dept. Legal Dept.
RFCTLARRA, 2013 SIA R & R Planning Public consultation	Workshop	2 days	Interface with State Govt. Agencies like SIA, R & R Commissioner and External Expert	Fin. Dept.
ESPPF Project cycle EA&SA process Env. & Soc. issue identification Public consultation Risk Assessment & Management EAMP &CPTD	Training Programme	3 days	Proposed ESPPF Team and relevant staff	ESMU/Circle office Site/Field Officials

## 10. Grievance Redressal Mechanism (GRM)

- GRM is an integral and important mechanism for addressing/resolving the concern and grievances in a transparent and swift manner. Many minor concerns of peoples are addressed during public consultation process initiated at the beginning of the project and broadly outlined in Annexure-23. For handling grievance, DPN shall establish Grievance Redress Committee (GRC) at two places, one at the project/scheme level and another at Head Quarter (HQ) level. The GRCs shall include members from DPN, Local Administration, Village Council Members, Affected Persons representative and reputed persons from the society and representative from the autonomous districts council in case of tribal districts selected/decided on nomination basis under the chairmanship of project head. The GRC is aimed to provide a trusted way to voice and resolve environment & social concerns of the project, and to address affected person/community concerns in a time bound manner without impacting project implementation. The composition of GRC shall be disclosed in villages/their councils office and concerned district headquarter for wider coverage.
- The complainant will also be allowed to submit its complaint to local project official who will pass it to GRC immediately but not more than 5 days of receiving such complaint. The first meeting of GRC will be organized within 15 days of its constitution/disclosure to formulate procedure and frequency of meeting. However, GRC meeting shall be convened within 15 days of receiving a grievance for its solution. GRC endeavor will be to pronounce its decision/ may also refer it to GRC at HQ for solution within 30-45 days of receiving grievances. In case complainant/ appellant is not satisfied with the decision of GRC they can approach DPN HQ Level Committee /District Collector or Court of law for solution.
- The Field /Site Office shall keep records of all grievances received including: contact details of complainant, date that the complaint was received, nature of grievance, agreed corrective actions and the date these were effected, and final outcome.
- The HQ level GRC shall function under the chairmanship of Chief Engineer who will nominate other members of GRC including one representative from corporate ESMU who is conversant with the environment & social issues. The composition of HQ level GRC shall be communicated to all project head who is also the chairman of project level GRC. The meeting of HQ GRC shall be convened within 7-10 days of receiving the reference from project GRC or complainant directly and pronounce its decision within next 15 days. The flow chart showing Grievance Redressal Mechanism is presented in **Figure 10.1**.

Complainant/Appellant

On the spot/minor
Grievance resolution

Grievance Redressal
Committee

Grievance resolution

HQ GRC

Court of
Law

Figure 10.1: FLOW CHART SHOWING GRIEVANCE REDRESSAL MECHANISM

Complainant/Appellant can approach only the Court of Law directly during ongoing Grievance Redressal process.

The above referred GRCs are meant to act as supplement/ complement and in no way substitute the legal systems, especially embedded within RFCTLARR Act 2013, The Electricity Act, 2003, and Right to Information Act.

## 11. Monitoring & Evaluation

Vigorous and continuous monitoring of all its activities including environment and social aspects and its mitigation measures would be the key success of DPN's project completion. Regular monitoring of activities will be carried out by different department at field and will be reviewed by the Nodal Officer (ESMU) on monthly basis. Secretary Power of GoN will review ongoing activities on quarterly including environment and social issues and corrective measures if required are implemented at site.

For environmental and social components of a project, environmental and social monitoring plan is developed, based on baseline data and impacts predicted during the environmental and social assessment process. The concerned forest department staffs, as part of their duties monitor impacts on ecological resources through which the transmission line traverses. DPN in coordination with forest/revenue officials will monitor timely implementation of various activities such as compensatory afforestation, ROW maintenance, prevention of fire hazards, natural regeneration of vegetation etc. The environmental and social monitoring plan for each project will be integrated with construction, operation and maintenance and shall be monitored by the ESMU on a monthly basis. The higher management shall apprise through on monthly/quarterly basis.

Since regular and effective monitoring of implementation of EAMP/CPTD for Transmission/Distribution Line and SIMP for substations are crucial for desired result, DPN shall designate one Officer each for Environment and Social related aspects who will be made responsible for all the activities related to implementation/monitoring of the EAMP and CPTD. Further, for effective monitoring/implementation of mitigation measures, help of District Magistrate (DM) / Deputy Commissioner (DC) and other officials of local administration is solicited wherever required. Participation of PAPs in the monitoring of EAMP/CPTD/SIMP is also ensured through regular consultation and their active participation. Major monitoring indicator identified for effective monitoring is presented in **Table 11.1**.

**TABLE 11.1: MONITORING INDICATOR** 

Sl. No.	Project Activity/ Stage	Monitoring Indicator	Frequency	Responsibility
1	Pre-	Tower Location and Line	Once - at time of	DPN
	Construction	alignment w.r.t. Distances from;	detailed siting and	
		<ul> <li>Set back from nearest</li> </ul>	alignment survey and	
		dwellings or social institutions	design	

Sl. No.	Project Activity/	Monitoring Indicator	Frequency	Responsibility
2.	Planning/ Approval /Construction	<ul> <li>Water bodies</li> <li>Agricultural land</li> <li>Ecological protected area</li> <li>Reserved forests</li> <li>Elephant corridors/Bird's Migratory Paths</li> <li>Flood Zone</li> <li>Exclusion of PCB in transformer</li> <li>Exclusion of CFC in electrical or other equipment</li> <li>EMF strength</li> <li>Noise level from Substation</li> <li>Sewage disposal system</li> <li>Oil spill containment provision &amp; spill cleanup</li> <li>Government Clearances</li> <li>Fire prevention and fire protection equipment monitoring</li> <li>Crop/tree disturbance during construction</li> </ul>	Once – As part of tender specification Once – As part of tender specification Once – part of detailed alignment survey Once – built in design criteria and specified in tender Once – in tender specification Once – Built in product specification Once for each subproject Once – in tender specification Periodically when required	DPN
		Noise during construction  Availability of land for Substation (New)  ✓ Method of acquisition  ✓ SIA start/ disclosure date  ✓ Expert group recommendation  ✓ No. of PAPs  ✓ Date of Award  ➢ Compensation  ➢ R & R  ✓ Payment of Compensation  ✓ Implementation of R&R plan (SIMP)	Once – during construction machinery specification or SOS Periodic monitoring as per provisions RFCTLARRA, 2013	DPN assigned contractor  GoN and DPN

Sl. No.	Project Activity/ Stage	Monitoring Indicator	Frequency	Responsibility
	7	Compensation for temporary loss of, trees/ crops. Monitoring of CPTD  Number of APs  Date of issuance of Notice  Determination of compensation  Compensation Amount  Compensation paid	Once a month/quarter – Based on consultation with PAP	DPN
		Air borne dust emissions during construction	Every two weeks	DPN assigned contractor
		Vegetation marking and clearance	Every two weeks – strictly limited to target vegetation	DPN assigned contractor
		Trimming and cutting of trees in ROW	Once per site – Identification of presence of target species with height following vegetation clearance plan	DPN assigned contractor
		Disposal of cleared vegetation	Once per site – as approved by statutory authorities	DPN assigned contractor
		Health & safety of workers	Once in quarter	DPN assigned contractor
		Disposal of excavated soil	Every 2 weeks	DPN assigned contractor
3	Operation and	Effectiveness of Training programs and plan	Once a year	DPN
	Maintenance	Implementation of SIMP (other development works, infrastructure facilities etc.) within 15-18 months of possession of land.	Periodic monitoring as per provisions RFCTLARRA, 2013	DPN(being a member of State R & R committee)
		Implementation of CPTD	Periodically when required	DPN
		Compliance with transmission tower setback conditions	Once in quarter	DPN
		Maintenance of ground clearance to comply with limits of EMF	Once	DPN
		Noise levels at boundary nearest to substations	Once a year	DPN

# 12. Budget

Adequate financial provision is required to meet the management measures to be undertaken to mitigate the impacts as underlined in ESPPF. Based on past experience of implementation of similar projects, DPN estimates about 5-10 % overall project towards such measures for which necessary budget provisions shall be made during planning stage itself.

## 13. Stakeholders Consultation

110 Consultation is an integral part of development of any policy framework. Accordingly from the beginning this aspect is implemented in development of ESPPF. Apart from meeting with individuals, many consultations with other stockholders and utility were organized. Details of which are as follows;

Sl. No.	Date	Venue of Consultation	Participants	No. of Person of Attended
1.	9 <sup>th</sup> & 10 <sup>th</sup> Jan.'14	POWERGRID HVDC Office, Guwahati	Representatives from 6 State Utilities, POWERGRID & World Bank	26
2.	11 <sup>th</sup> Dec.'14	Longtho, Mukokchung	Residents of Longtho village	9
3.	12 <sup>th</sup> Dec.' 14	Longleng	Residents of Longleng town	13
4	12 <sup>th</sup> Dec' 14	DPN Office, Kohima	Representatives of DPN, POWERGRID & World Bank	10
5.	24 <sup>th</sup> Mar'15	Hotel Brahmaputra Ashok, Guwahati	Representatives from 6 State Utilities, POWERGRID & World Bank	40

The above consultations culminated to state level consultation held at Kohima on 22 nd May

2015. In order to obtain valuable feedback and inputs from stakeholders, the Draft ESPPF along with Executive Summary




was uploaded well in advance on the DPN website and hard copy of documents were also made available in Department of Power, Government of Nagaland (DPN) Office for reference purpose. The stakeholders and the



general public were informed regarding the details of date, venue

and timing of consultations through public notice in Nagaland Post & Morung Express on  $15^{th}$  May'15.

Besides these, separate invitations were sent to selected government departments of the State, Academia/Institutions, prominent NGOs, media and Project Affected Persons.



The workshop was organized at Secretariat Conference Hall, Kohima participated by 44 people from diversified fields including General Public, NGOs and representatives of Media (both print and electronic), Academia & Institutions, Govt. officials/ Local administrations such as Forest., District Administration etc. Representatives from the DPN, POWERGRID & World Bank were also present and coordinated the activities of workshop and documentation. The Consultation program was presided and coordinated by Sh. K. I. Yanger, IAS, Secretary to Govt of Nagaland, Department of Power, Nagaland.





The workshop was started with keynote address by Sh. Yanger who highlighted the proposed project under NERPSIP and informed the audience that as part of this project Rs. 729.42 Crores would be invested to strengthen the power infrastructure in the State. He pointed out that such a project would be very beneficial for the state as the World Bank and Government of India has agreed to share the cost in 50: 50. This is especially significant when there is shortage of such capital investments. He also explained in details about the importance of this project in fulfilling the



Government of India's overall policy of making electricity available 24x7. The Secretary also informed that the Department of Power is committed for sustainable development and the ESPPF has been developed within the regulatory and policy framework and World Bank policies. He pointed out that the present consultations are being held for the gaining the inputs form all stakeholders on the draft ESPPF before it is formalized and adopted by

the state. He informed that this is a very good opportunity for presenting their points of view and contributing to the development of the state.

115 Mr. K.Miachieo, Chief Engineer (Transmission & Generation) informed about the present power scenario of the state and the constraints faced on account of the inadequate transmission



infrastructure for overall development of the state. He pointed out that the project would help improve the quality of power as well as providing uninterrupted power supply in the state. He stressed that DPN recognizes the importance of protection of the environment and stressed on striking a balance between the protection of environment and sustainable development. He further elaborated on the scheme proposed under

NERPSIP and the arrangement regarding the compensation and damages which would be borne by Government of India. He also pointed out that implementations of schemes with proposed investments are expected to facilitate power delivery to remote/virgin areas, to enhance the capacity & reliability of the system, to improve voltage profile & will reduce losses and ultimately enhance satisfaction level of consumers which in turn will spur growth & overall development in the whole State. He also informed the audience about the salient features of the project and need for development of ESPPF.

This was followed by technical session by Dr. R K Srivastava, Additional General Manager, Environment & Social Management Deptt., POWERGRID. He made a structured presentation briefly explaining major features of ESPPF. During his presentation he highlighted the potential environment and



social issues/concerns associated with T & D Projects and how these can be mitigated through integration of suitable management measures into the project cycle. He also elucidated details about the various provisions of the environmental, health & safety safeguard measures suggested in the ESPPF and significance of these measures especially in the environmentally and socially sensitive areas in the state. The provisions which have been incorporated in the document were explained to the audience in details. The institutional support for implementation of ESPPF, Grievance Redressal Mechanism (GRM) and the capacity building efforts for proper implementation of ESPPF were also highlighted during the presentation.

117 The technical session was followed by a session by Mr. Amol Gupta, Energy Sector



Specialist and Mr. Gaurav Joshi, Environmental Specialist both form the World Bank. In their deliberation which pointing out he salient features of the project they pointed out that the project has reached an important milestone in its lifecycle. The observation of the stakeholders on the ESPPF would be very important to implement the project in accordance with the principles of

the ESPPF and they look forward to the deliberations on the ESPPF.

This was followed by the interactive session. The discussion, feedback and suggestions have been summarized below;

Mr. R.Singh, Dy. Conservator Forest, pointed out that the compensatory afforestation would be primarily applicable for forests which are not owned by the private individuals. In such private forest the compensatory afforestation would not be applicable. It was pointed out that appreciating the situation in Nagaland, DPN has committed for voluntary afforestation program to plant 3 trees for 1 tree felled at a mutually selected place at the cost of IA/DPN.

120 Dr. P N Gully, Vice Chairman, Wo Holo Wokha wanted to know why DPN cannot implement the project on its own. Why is PGCIL the implementing agency. It was clarified that due to the immense experience of PGCIL in undertaking transmission projects in the country and abroad Ministry of Power has asked PGCIL to implement Tranche- I



of the project. This would also be an opportunity for DPN to build on their capacities and then DPN can execute Tranche - 2 and 3.

Ms. W Sangla, Correspondent, Nagaland Post enquired how the free prior and informed consultation (FPIC) is being carried out. She also pointed out that it would be important that some



case studies highlighting success stories are also discussed. She further added that it is important to preserve the cultural identity as it was linked to the land. She was assured that an elaborate method of consultation was carried out by PGCIL during the IEAR stage. During that time consultations are primarily held at the village with the project affected persons and they can also register their concerns at that point of time. This consultation is for understanding and finalizing the

policy. She further inquired about the status of the implementation of the RFCTLARRA 2013 particularly about providing jobs in this project. Dr. Shrivastava informed that the new RFCTLARRA 2013 is not is applicable to the state of Nagaland and once it is made applicable in the state the provisions of R&R including providing of jobs and other R&R measures shall be implemented whenever involuntary land acquisition is carried out under the provisions of the new land acquisition act.

122 Representatives from Nagaland Electricity Regulatory Commission suggested that the ESPPF

to be elaborated and pointed out some factual correction. He stressed that transmission lines should not pass through any of the environmentally sensitive areas mentioned in ESPPF. Due diligence needs to be maintained during the planning and designing of the line. He also wanted to know why the compensation cannot be given for the towers as the land is more or less permanently lost. Dr. Srivastava informed that utmost care is taken to avoid any such sensitive areas through



use of latest GIS technology during alignment of the lines. Regarding compensation of the land for the tower footing and ROW he was informed that Government of India in consultation with states is drafting new guidelines to address such issues and it would be notified shortly. He further enquired about the rate of compensation and that they should be made aware of their rights. The entitlement package detailed in the ESPPF was read out and it was informed that as part of the land purchase process the owner is made aware of the rightful value of the land before the negotiations.

- The members of the civil society inquired about the utility of the Doyang Hydro-electric project and the benefit to the state was getting from it. On this issue, Chief Engineer Sh. Miachieo explained the mechanism of the sharing of power among the state. He also pointed out that most of the rivers in Nagaland are rain fed unlike the once in Arunachal Pradesh. So the production of electricity during the summer months drastically reduces and some time it becomes nil. In such time Nagaland benefits in having power sharing agreement with the other states.
- 124 The Secretary (Power) in his closing remarks thanked everybody for their valuable suggestion on the ESPPF and thus contributing to the project. He appreciated the interest shown by all the participants during the consultative process.
- The workshop concluded with a vote of thanks by Mr. Khose Sale, SE (E) to all the participants for their involvement, interaction and contribution throughout the day and assured that process of consultation will continue during different stage of project implementation.



The information about the public consultations was widely published in the local newspapers and electronic media indicating the importance of the NERPSIP to the region and in improving the power supply scenario to the State of Nagaland



in particular. The coverage also mentioned that a positive coverage for developing ESPPF of this category was being done for the first time with involvement of all

**Power dept prepares ESPP** to regulate power projects The North Eastern Region Power System Improve-ment Project held a con-cultation workshop on the with the objective to sup-ply quality power to all cat-egories of consumers, both in urban and rural areas by sultation workshop on the newly developed Environ-ment and Social Policy and constructing transmission and distribution lines, sub stations, maintain trans mission and distribution rocedures Framework ESPPF) organised by the mission and distribution lines to minimize power supply interruptions and revenue collection. agaland state Power De-artment on May 22 at the ecretariat Conference It will be incorporated in oject cycles to make sure The consultation held that the operation mitigates adverse environmental and social impacts. Under the ESPP Framework, the guid-ing principles of avoidance, minimization and mitiga-tion will be carried in all its projects from the beg of the project conc ization and plannin oidable negative pacts in its projects.
The Department of by studying different alter

stakeholders and the community. This was a welcome process

which could be replicated by the state government in future also including in other projects.

# Comprehensive Details of Nagaland and its Environmental & Social Sensitivities

The environmental and social conditions in the state which can have any interaction with the project activities due to the construction operation and maintenance have been identified. These important aspects have been described in the sections below.

# 1.1 HISTORY

The Naga's have distinct traditional customs and have always wanted the governance to be in accordance to the traditional definition. After the independence of India in 1947, the area remained a part of the province of Assam. The 13<sup>th</sup> Amendment Bill of the Constitution and the Nagaland State Bill was formally adopted in September, 1962 leading to the formation of the sate of Nagaland. The 13<sup>th</sup> Constitution Amendment added one Article to the constitution of India which was termed as Article 371A. This ensured the creation of the Nagaland state and made certain special provisions for the protection of the customary laws and religious beliefs of the Naga people. It was laid down that no Act of Parliament in respect of - religious or social practices, customary law and procedure, administration of civil and criminal justice involving decisions according to Naga customary law, ownership and transfer of land and its resources would be applicable unless it is approved by the state legislature.

#### 1.2 GOVERNANCE & ADMINISTRATION

Nagaland is safeguarded by Article 371A of the Indian Constitution which states that no Act of Parliament in respect of

- religious or social practices of the Nagas;
- Naga customary law procedure;
- administration of civil and criminal justice; and
- ownership of land and its resources shall apply to the state of Nagaland unless approved by the state legislature.

#### **Districts & Headquarters**

There are 11 districts in Nagaland. These are: Dimapur, Kiphire, Kohima, Longleng, Mokokchung, Mon, Peren, Phek, Tuensang, Wokha and Zunheboto. The state capital is Kohima. Following **Table Error! No text of specified style in document.**-1 depicts administrative setup of Nagaland.

TABLE ERROR! NO TEXT OF SPECIFIED STYLE IN DOCUMENT.-1: ADMINISTRATIVE SETUP IN NAGALAND

SI. No.	District	District Headquarters	Blocks
1	Mon	Mon	Chen, Aboi, Angjangyang, Mon, Phomching, Tizit, Tobu, Wakching
2	Mokokchung	Mokokchung	Changtongya, Chuchuyimlang, Kubolong, Longchem, Mangkolemba, Ongpangkong South, Ongpangkong North, Tsurangkong, Tuli
3	Zunheboto	Zunheboto	Akuluto, Akuhaito, Ghathashi, Sataka, Suruhoto, Satoi, Tokiye, Zunheboto
4	Wokha	Wokha	Bhandari, Chukintong, Changpang, Sanis, Ralan, Wokha, Wozhuro-
5	Dimapur	Dimapur	Dhansiripar, Aghunaqa, Chumukedima, Kuhuboto, Medziphema, Niuland
6	Phek	Phek	Kikruma, Meluri, Pfutsero, Phek, Sekruzu
7	Tuensang	Tuensang	Tuensang, Chare, Chessore, Kiphrie, Longkhim, Longleng, Noklak, Noksen, Pungru, Samator, Sitimi, Tamlu, Thonoknyu
8	Longleng	Longleng	Longleng, Sakshi, Tamlu
9	Kiphire	Kiphire	Khonsa, Kiphire, Longmatra Pungro, Sitimi
10	Kohima	Kohima	Chiephobozou, Jalukie, Jakhama Kohima, Peren, Tenning, Tseminyu
11	Peren	Peren	Athibung, Jalukie, Peren Tening

# **Village Councils**

Most of the villages in Nagaland, are like little republics governed by their democratically elected Village Councils. The village councils determine the need for housing, sustenance and allotment of land management of community forests etc. It also lays down rules for the

management of the community forests. The rights of the Village Council are absolute and their decisions are seldom questioned by the members of the community.

The Village Council is the overall authority for the administration of justice within the village. It's powers and duties as enshrined in the said Act, provide for the following:

- 1. To formulate Village Development Schemes to supervise proper maintenance of water supply, roads, forest, education and other welfare activities.
- 2. To help various Govt. Agencies in carrying out development works in the village.
- 3. To take development works on its own initiative or on request by the Govt.
- 4. To borrow money from the Govt., Banks or financial institutions for application in the development and welfare work of the village and to repay the same with or without interest as the case may be.
- 5. To apply for and receive grant-in-aid, donations, subsidies from the Govt. Or any agency.
- 6. To provide security for due repayment of loan received by any permanent resident of the village from the Govt., Bank or Financial Institution;
- 7. To lend money from its funds to deserving permanent residents of the village and to obtain repayment thereof with or without interest.
- 8. To forfeit the security of the individual borrower on his default in repayment of loan advanced to him or on his commission of a breach of any of the terms of loan agreement entered into by him with the Council and to dispose of such security by public auction or by private sale.
- 9. To enter into any loan agreement with the Govt., Bank and Financial Institutions or a permanent resident of the village
- 10. To realize registration fees for each litigation within its jurisdiction;
- 11. To raise fund for utility service within the village by passing a resolution subject to the approval of the state Govt.; Provided that all monetary transactions shall be conducted through a scheduled bank or the Nagaland State Coop. Bank;

- 12. To constitute a Village Development Board (VDB);
- 13. To empower certain Acts in the event of epidemic.

# 1.3 DEMOGRAPHIC PROFILE

According to census 2011, Nagaland has population of 19.80 Lakhs, a decrease from figure of 19.90 Lakh in 2001 census. Total male and female are 10,25,707 and 9,54,895 respectively. The population of Nagaland forms 0.16 percent of India in 2011.Literacy rate in Nagaland has seen upward trend with the literacy rate improving from 66.59 in 2001 to 79.55 percent in 2011 as per the census. The male literacy stands at 82.75 percent while female literacy is at 70.01 percent. Population density in Nagaland is 119 per sq km which is lower than national average 382 per sq km. Also sex Ratio in this state is 931 i.e. for each 1000 male, which is below national average of 940 as per census 2011.Nagaland has also witnessed rapid urbanisation in the last decade with, 28.86% people living in urban areas. According to the Census figures most of urbanisation has taken place in the last decade.

The Naga people are a conglomeration of several tribes, have similar cultures and traditions. As of 2012, the state of Nagaland officially recognises 17 Naga tribes. Prominent Naga tribes include Angami, Ao, Chakhesang, Chang, Khiamniungan, Konyak, Liangmai, Lotha, Pochury, Rongmei, Zeme. The Naga tribes constitute 98.2% of the population. In addition, some other Naga tribes occupy territory in the contiguous adjoining states of Manipur, Assam, and Arunachal Pradesh, India; and across the border in Burma. The Naga speak various distinct Tibeto-Burman languages, including Lotha, Angami, Pochuri, Ao, Poula (Poumai Naga), Inpui, Rongmei (Ruangmei), Tangkhul, Thangal, Maram, and Zeme. In addition, they have developed Nagamese Creole, which they use between tribes and villages, which each have their own dialect of language.

TABLE ERROR! NO TEXT OF SPECIFIED STYLE IN DOCUMENT.-2: DEMOGRAPHIC PROFILE OF NAGALAND

Sr. No.	District	Population	Male	Female	Sex Ratio	Literacy (%)	Population Density
1	Dimapur	378811	197394	181417	919	84.79	409
2	Kohima	267988	138966	129022	928	85.23	183
3	Mon	250260	131753	118507	899	56.99	140
4	Tuensang	196596	101933	94663	929	73.08	78

Sr. No.	District	Population	Male	Female	Sex Ratio	Literacy (%)	Population Density
5	Mokokchung	194622	101092	93530	925	91.62	121
6	Wokha	166343	84505	81838	968	87.69	102
7	Phek	163418	83743	79675	951	78.05	81
8	Zunheboto	140757	71217	69540	976	85.26	112
9	Peren	95219	49714	45505	915	77.95	58
10	Kiphire	74004	37830	36174	956	69.54	65
11	Longleng	50484	26502	23982	905	72.17	90

Source: Census of India 2011

#### 1.4 **LAND AGRICULTURE & FOREST**

Geographically, the state largely has vast undulating terrain and hilly landscape and some low lying areas giving rise to a very conducive climate with presence of perennial water and moisture for truly rich variety of flora and fauna and also agriculture. About 70% of the population depends on agriculture. Rice is the staple food and occupies about 70% of the total cultivated area, consisting about 75% of the total food grain production<sup>1</sup>. Other important crops include corn, millets, pulses, tobacco, oilseeds, sugarcane and potato. According to the 2004 State Human Development Report for Nagaland, 90 percent of area under agricultural cultivation in Nagaland is under Jhum cultivation. In this state 6.3 lakh ha of land is used for shifting cultivation involving 1, 16,046 families<sup>2</sup>.

Traditionally and up to the present, the land of most Naga tribes is classified broadly into primary or agricultural land and reserved land. The reserved land consists of (i) land kept for public purposes including forest land under the control of the village council. (ii) Clan or khel land used by clan members (iii) Inherited or acquired privately owned land.

Since the topography is interlocked with mountains in Nagaland, cultivable land is the most valued form of property for its economic, political and symbolic significance. It is a productive, wealth-creating and livelihood sustaining asset. Naga society is based on patrilineal descent; hence children take their social identity from their father and are placed

<sup>&</sup>lt;sup>1</sup>http://www.agringl.nic.in/

<sup>&</sup>lt;sup>2</sup> Shifting cultivation in North East India by R.S Tripathi and S.K Banik

in his agnatic group and familial unit. A female child's membership of her father's agnatic unit is neither permanent nor complete. In Naga societies, property is inherited by the male heirs and transmitted through them. They have legal rights in ancestral property. The women have no share in such inheritance although acquired properties can be gifted to daughters also. Forest Land can also belong to individual, clan or village.

# 1.5 ENVIRONMENTAL BASELINE

Nagaland, though a small state in terms of area, has a rich and varied heritage of biodiversity owing to its varying physiographic and geo-climatic conditions favourable for luxuriant growth of vegetation. It varies from tropical rain forest to alpine vegetation and from evergreen forest to sub-tropical climatic region. Nagaland is located in one of the 25 hotspots of the world in terms of biodiversity. The state supports approximately 2,431 species belonging to 963 genera and 186 families under angiosperms. Gymnosperms also register their presence with 9 species, under 6 genera from 5 families. The faunal diversity in the state is also rich with rare birds and animals. There are about 32 species of mammalian fauna, 65 species of avian fauna, 42 fish species belonging to 10 families and 24 genera, and 9 species of reptilian fauna. A few areas of the state are still pristine and harbour a wide variety of endemic species of plants, animals and micro-organisms. However, in recent times, the biodiversity of the state is facing serious threats due to increasing population, pressure on agriculture to bring more areas under cultivation and other developmental activities.

There are 4 major river systems in the state, namely Doyang, Dhansiri, Dikhu and Tizu. Of these, the first flows towards the west through the Assam plains to join the mighty Brahmaputra; while Tizu river system flows towards the east and southeast and pours into the Irrawadi in Myanmar. The predominant source of water in the State is surface water, in rivers, streams, ponds and natural springs and subsurface water occurring as ground water. Nagaland being a special tribal state, authority over land and its resources is largely vested with the communities and the government totally depends on their permission. Attempts at convincing the communities to share the water resources have been met with limited success. Local conflicts and quarrels over water is a rising phenomenon across the State.

#### 1.6 FOREST

Forest cover constitutes 78.68 % of the total area of this State. The recorded forest area of Nagaland is 9,222 sq. km. The forest cover map and district wise forest cover of Nagaland is presented in **Figure Error! No text of specified style in document.**-1 and

**Table Error! No text of specified style in document.**-3. Forest of Nagaland is classified into six forest type group viz. Tropical Wet Evergreen, Tropical Semi-evergreen, Sub-Tropical Broad-leaf Wet Hill, Subtropical Pine, Montane Wet Temperate and Temperate forest where about 50% of forests are Tropical Moist Deciduous (47.43%) followed by Tropical Broad leaf Hill forest (15.56%)<sup>3</sup>. Tuensang district has largest area of Very Dense forest while Mon District has the least density of forest and most of it is open forest.

<sup>3</sup> State Forest Report, 2013



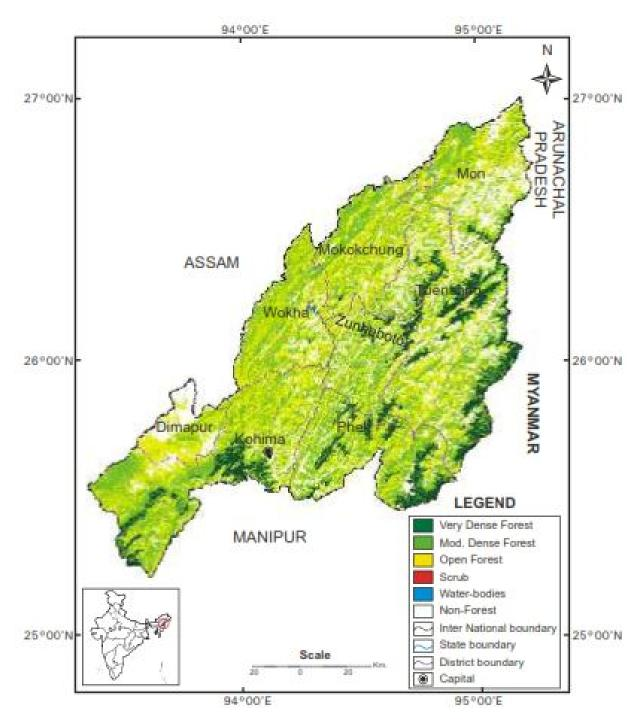


TABLE ERROR! NO TEXT OF SPECIFIED STYLE IN DOCUMENT.-3: DISTRICT WISE FOREST COVER IN NAGALAND

District	Geographica I Area (sq. km.)	Very Dense Forest (sq. km.)	Moderately Dense Forest (sq. km.)	Open Forest (sq. km.)	Total (sq. km.)	Percent of Geographic Area (%)
Area in sq. km.						
Dimapur	758	0	75	325	427	56.33
Kohima	3283	289	1136	1472	2897	88.24
Peren*						
Mokokchung	1615	6	519	835	1360	84.21
Mon	1786	32	451	720	1203	67.36
Phek	2026	276	652	764	1692	83.51
Tuensang						
Kiphire*	4228	609	1027	1490	3126	73.94
Longleng*						
Wokha	1628	1	491	862	1354	83.17
Zunheboto	1255	85	385	515	985	78.49
<b>Grand Total</b>	16579	1298	4736	7010	13044	78.68

Source: State Forest Report, 2013; \* These districts are recently carved out

Above 90% of the forest of Nagaland is governed by private (individual or communities). These forests are mainly individual forest, village forest, group of village forests, restricted forest, sacred forests etc. Village committee or village council manages and protects these forests. Sometime forest committee is formed within the village council to manage village forests. These committees mainly regulate tree cutting, indiscriminate cattle grazing and any others prohibited work as laid down by the committee.

# 1.7 PROTECTED AREA NETWORK

Four protected forests (viz. Intanki National Park, Singphan Wildlife Sanctuary, Fakim Wildlife Sanctuary and Puliebadze Wildlife) are situated in Nagaland (**Table Error! No text of specified style in document.**-4). Also there are nine Important Bird Area (IBA) sites in this state. In Peren district, the Intanki National Park reserves diverse range of flora and fauna. Elephant, Hoolock Gibbon, Mithun, Sambar, Barking Deer, Goral, Flying Squirrel, Wild Dog, Leopard, Sloth Bear, White-winged Duck, Rufous-necked Hornbill, Grey Sibia etc. can be

found at this National Park. Fakim Wildlife Sanctuary and Puliebadze Wildlife Sanctuary both are IBA site and known for large range of avifauna species. Rangapahar Wildlife Sanctuary in Dimapur district is known for Deer habitats. Important bird species in Nagaland includes Blythe's Tragopan, Dark-rumped Swift, Chevron-breasted Babbler, Striped Laughingthrush, Brown-capped Laughingthrush, Streak-throated Barwing, Grey Sibia, White-naped Yuhina, Hume's Pheasant, Rufous-necked Hornbill, Beautiful Sibia, Pale-capped Pigeon, Wood Snipe, Chevron-breasted Babbler etc. These birds are found not only in protected area and reserve forest but also in village forests.

TABLE ERROR! NO TEXT OF SPECIFIED STYLE IN DOCUMENT.-4: PROTECTED FOREST IN NAGALAND

SI. No.	Protected Forest	Area (sq. km.)	District	Habitats
1	Intanki National Park	202.02	Peren District	White-winged Duck, Rufous- necked Hornbill, Grey Sibia, common pheasant and black star
2	Fakim Wildlife Sanctuary	6.41	Kiphire	Blyth's Tragopan, Hume's Pheasant, Rufous-necked Hornbill, Grey Sibia
3	Puliebadze- Dzukou-Zapfu	9.23	Kohima	Blyth's Tragopan, Dark-rumped Swift, Chevron-breasted Babbler, Striped Laughingthrush, Brown- capped Laughingthrush, Streak- throated Barwing, Grey Sibia, White-napedYuhina
4	Singphan WLS	23.57	Mon	Sambar Deer, Spotted Deer and Barking Deer.

# 1.8 INTERNATIONAL BIRD AREAS

Nagaland has nine Important Bird Areas (IBA) (refer **Table Error! No text of specified style in document.**-5). Many of these IBA are in reserve and community forests.

TABLE ERROR! NO TEXT OF SPECIFIED STYLE IN DOCUMENT.-5: IMPORTANT BIRD AREA IN NAGALAND

IBA Site Identification	IBA Site	IBA Criteraia
IN-NL-01	Fakim Wildlife Sanctuary and Saramati Area	A1, A2
IN-NL-02	Intanki National Park	A1, A3
IN-NL-03	Khonoma Nature Conservation and Tragopan Sanctuary	A1, A2

IBA Site Identification	IBA Site	IBA Criteraia
IN-NL-04	Mount Paona	A1, A2
IN-NL-05	Mount Zanibu	A1, A2
IN-NL-06	Mount Ziphu	A1, A2
IN-NL-07	Pfutsero-Chizami	A1, A2
IN-NL-08	Puliebadze Wildlife Sanctuary	A1, A2
IN-NL-09	Satoi Range	A1, A2

Source: http://ibcn.in/wp-content/uploads/2011/12/33-793\_812-Nagaland.pdf

# 1.9 WETLAND

Wetland plays an important role in preserving biodiversity and wildlife and also support livelihood of indigenous people. Nagaland has a total of 421 wetlands. These have been identified in the National Wetland Atlas of Nagaland. The important wetlands in the state are:

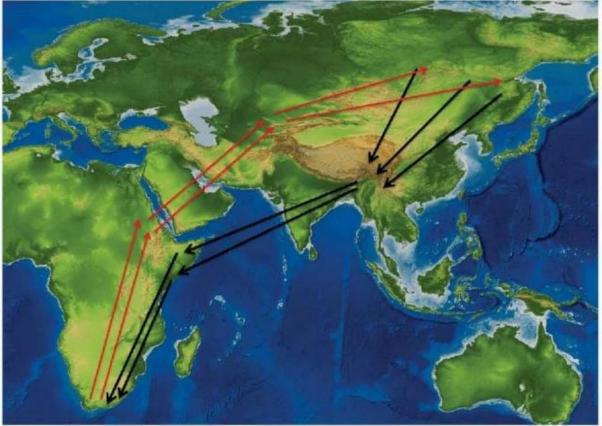
- Doyang Lake located at a distance of 30 km from Wokha town and around 110 km away from Kohima. This man-made wetland is formed by putting a dam across the Doyang river under the NEEPCO-Hydro-Electric project. The Lake covers an area of 15.2 sq km and shows significant changes in the water spread area.
- **Chathe Reservoir** located about 20 km away from Dimapur town. It is constructed as a water supply project to Dimapur town by the Dept. of Public Health Engineering. This wetland covers 601 hectares.
- **Shilloi Lake** located about 270 km away from Kohima and about 190 km from Phek towards the India- Myanmar border. This Natural lake is just 0.11 sq km in area.
- Part of Tizu River located about 230 km from Kohima near India- Myanmar border.
   This river and its tributaries serve as one of the major source of irrigation and is one of the main fishing potential zone in the State.

# 1.10 WILDLIFE HABITATS / CORRIDORS

Amur falcon, a small raptor of the falcon family, is a small autumn passage migrant to Indian subcontinent (**Figure Error! No text of specified style in document.**-2). Nagaland in

northeast India serves as a major stopover site for this species where it congregates in large numbers. The falcons descend to forested patches along the banks of the Doyang reservoir in Nagaland to roost at night. However no project (tranch 1) is planned in this area.

FIGURE ERROR! NO TEXT OF SPECIFIED STYLE IN DOCUMENT.-2: AMUR FALCON MIGRATORY PATH



http://www.nagalandconservation.in/amur-falcon-conservation/

# PREAMBLE

This proposal covers the <u>Detailed Project Report for NER Power System</u> <u>Improvement Project - Tranche -I : Nagaland</u>.

The estimated cost of the project based on October 2013 price level is as follows:

Considering 50% funding from World Bank and 50% funding as Grant from DONER/GOI

(Rupees in Crores)

	TRANSMISSION SYSTEM (Part A)	DISTRIBUTION SYSTEM (Part B)	TOTAL
NER POWER SYSTEM II NAGALAND	MPROVEMENT F	PROJECT – TR	ANCHE -I:
TRANSMISSION / DISTRIBUTION SYSTEM COST	461.37	100.63	562.00
CONTINGENCIES	13.84	3.02	16.86
IDC	31.52	6.87	38.39
CONSULTANCY FEES	64.07	13.98	78.05
TOTAL	570.80	124.51	695.31

# ABSTRACT COST ESTIMATE (BASE COST)

# NER POWER SYSTEM IMPROVEMENT PROJECT - TRANCHE - I NAGALAND STATE - PART -A - TRANSMISSION / SUB TRANSMISSION SYSTEM

# (DEPOSIT WORK FOR DONER)

CAR	(Cost updated to OCTOBER 2013 price lev	AMOUNT
Sr.	DESCRIPTION	(Rs. in Crs.
No.		
	Preliminary Survey & Soil Investigation (Annex 1.1)	1.54
В	Land Acquisition for Substation and R & R Compensation (Annex 1.1)	2 90
С	Cost of Compensation for Transmission Lines (Annex 1.1)	5.53
	i) Compensation towards Crop, Tree & PTCC	79.59
	ii) Compensation towards Forest	10.00
D	Civil Works (Annex 1.1)	14 25
	i) Infrastructure for substations	8 14
	ii) Non Residential Buildings	46.10
	iii) Colony for Trans. Lines & Substations	45.10
Ε	Equipment (Supply & Erection) Cost	198.74
	a) Trans.Lines (Annex1.2)	94.10
	b) Sub-Stations (Annex1 3)	• • 10.48
	c) Voice & Data Connectivity (Annex 1.4)	461.37
F	Sub Total A to E	13.84
G	Contingencies (@3% of F)	,
)	TOTAL COST EXCL. CONSULTANCY FEES	475.21
. 1	POWERGRID CONSULTANCY FEES @12% & SERVICE TAX THEREON	64.07
1		539.28
J	TOTAL PROJECT COST INCL CONSULTANCY FEES	
1		31.52
K	Interest During Construction(IDC)*	570.80
	GRAND TOTAL  1. The Project is proposed to be partly funded by the World Bank (50%) and the balance through the Project is proposed to be partly funded by the World Bank (50%) and the balance through the Project is proposed to be partly funded by the World Bank (50%) and the balance through the Project is proposed to be partly funded by the World Bank (50%) and the balance through the Project is proposed to be partly funded by the World Bank (50%) and the balance through the Project is proposed to be partly funded by the World Bank (50%) and the balance through the World Bank (50%) and the balance t	ligh Grant from GOI(50%). Hence IDC has been
Note*	The Project is proposed to be partly funded by the World Bark (30%) and the Bark (30	
	calculated for loan portion (50% of biblest oost into some	
1		Rs.13.84 Crores
	2. The above cost is influsive of Voice & Data Connectivity amounting to Rs	KS. 13.04 CIOIES
1	3. The above cost includes :	2 2 2 2 Centar
	is Lead Acquisition for Substation and R & R Compensation	Rs.2 90 Crores
	ii) The above cost is inclusive of Compensation towards Forest:	Rs.79.59 Crores

# ABSTRACT COST ESTIMÁTE (BASE COST)

# NER POWER SYSTEM IMPROVEMENT PROJECT - TRANCHE - I NAGALAND - PART B - DISTRIBUTION SYSTEM

(DEPOSIT WORK FOR DONER)

A STATE OF	(Cost updated to NOV 2013 Indices)	AMOUNT
Sr.	DESCRIPTION	(Rs. in Crs.)
10.		
	a m. t. O and Soil Investigation	0,04
A	Preliminary Survey & Soil Investigation  Land Acquisition for Substation and R & R Compensation	5.00
В		
С	Cost of Compensation for Transmission Lines	0.38
	i) Compensation towards Crop, Tree & PTCC	1.52
	ii) Compensation towards Forest	
D	Civil Works	4.64
	i) Infrastructure for substations	
	ii) Non Residential Buildings	
	iii) Colony for Trans. Lines & Substations	
	. a m Near Cost	
E	Equipment (Supply & Erection) Cost	10.53
	a) Trans.Lines (Annex1.2 B)	70.95
	b) Sub-Stations (Annex1.3 B)	7.57
	c) Voice & Data Connectivity (Annex 1.4 B)	100.63
F	Sub Total ( A to E)	3.00
G	Contingencies (@3%of F)	\$.04
G		103.6
Н	TOTAL COST EXCL. CONSULTANCY FEES	
•		13.9
1	POWERGRID CONSULTANCY FEES @12% & SERVICE TAX THEREON	
•		117.6
J	TOTAL PROJECT COST INCL CONSULTANCY FEES	
1072		6.8
K	Interest During Construction(IDC)*	e 124.5
	CDAND TOTAL	
	GRAND TOTAL  1. The Project is proposed to be partly funded by the World Bank (50%) and the balance through Grant from GO  1. The Project is proposed to be partly funded by the World Bank (50%) and the balance through Grant from GO	Mence
lote*	The Project is proposed to be partly funded by the World Bark (30%) for including fees ) only IDC has been calculated for loan portion (50% of project cost incl consultancy fees ) only	
		Rs. 7.57
	2. The above cost is INclusive of Voice & Data Connectivity amounting to	
	3 The shave cost includes:	Rs. 5.00
	i) Land Acquisition for S/S and R & R Compensation	Rs. 1.52
	ii) Compensation towards Forest	

### SOCIAL MANAGEMENT FRAMEWORK (SMF)

# Part A: Acquisition of Lands and Structures.

1. The availability of land for substations is a potential social issue as fresh lands will be required for construction of substations. DPN shall secure/acquire the required land either through direct purchase on willing buyer & willing seller basis on negotiated rate or through donation as the new land acquisition act i.e RFCTLARRA, 2013 is not presently applicable in the State for purposes of private land acquisition as the State Legislative Assembly has not yet adopted the resolution regarding applicability of new act as per provision under article 371 A of the constitution of India.. However, as per past experience it has been noticed that the process of adoption of central act takes time due to involvement of elaborate consultation for arriving consensus. DPN taking note of that has taken a conscious decision that private land shall be secured through donations and/ or direct purchases on negotiated rate on willing buyer and willing seller basis till the new act is adopted by their State Assembly. The present land availability status of substations involved in tranche-1 is provided inTable –1.

Table - 1: Land Availability Status for Substation

S. N.	Name of the substation	Scope of work	Land Status
A.	Transmission Substations		
1.	132/33 KV Longnak	New	Fresh Land is not needed for
2.	132/33 KV Longleng	New	augmentation of substations except
3.	132/33 KV New Secretariat	New	Wokha as additional land is already
	Complex Kohima		available with the Utility DPN.
4.	132/33 KV Pfutsero	New	However, fresh land to be acquired
5.	132/33 KVZunheboto	New	for all new substations. DPN, has
6.	132/33 KV Wokha	Augmentation	already identified land for these
7.	132/33 KV Mokokchung (State)	Augmentation	substations and land shall be secured
8.	220 KV Mokokchung (PGCIL)	Augmentation	either through direct purchase on
9.	132/33 KV Tuensung	Augmentation	willing buyer & willing seller basis
10.	220/132/33 KV New Kohima	Augmentation	on negotiated rate or through
	D'at de d'es Coleman		donation.
	Distribution Substations	T	
1	33/11 kV substation (10Nos.)	New	Land available for only 2 substations
			i.e. Longleng, Mukokchong. For
			remaining 8 substations, DPN has
			identified land and shall secured the
			required land either through direct
			purchase on willing buyer & willing
			seller basis on negotiated rate or
			through donation

- 2. As per the provisions of ESPPF land for substations can be secured through following three methods:
  - i) Purchase of land on willing buyer & Willing Seller basis on negotiated rate;
  - ii) Voluntary Donation; and
  - iii) Involuntary Acquisition. .
- 3. In case of procurement of land through private purchase, DPN shall ensure that compensation/rate for land is not less than the rate provided in the new land acquisition act, 2013. The finalization of land price/negotiation shall be through a committee. In order to comply with this provision DPN may organize an awareness camp where provisions of new act in respect of basis/modalities of compensation calculation shall be explained to land owners with specific State provision if any.
- 4. In case of voluntary donation of land the following shall be ensured:
  - The land user(s) will not be subjected to undue pressure for parting of land;
  - All out efforts shall be made to avoid any physical relocation/displacement due to loss of land;
  - The DPN shall facilitate in extending 'gratitude' to the land donor(s) in lieu of the 'contribution' if so agreed. The same shall be documented in the shape of MoU between donor and utility and subsequently title of land transferred in the name of DPN
  - All land donations (as well as purchases) will be subject to a review/ approval from a
    broad based committee comprising representatives of different sections including those
    from the IA and GoN.
- 5. In case of land acquired through involuntary acquisition, provisions of RFCTLARRA, 2013 shall be adopted. RFCTLARRA, 2013 has replaced the old Land Acquisition Act, 1894 and has come into force from 1st January 2014. The new act i.e. RFCTLARRA, 2013 authorizes State Govt. (i.e. GoN) or its authorized Government agency to complete the whole process of acquisition of private land by following the laid down procedures in the act/rules which include detailed Social Impact Assessment (SIA) and preparation/disclosure of Social Impact Assessment Plan (SIMP). Responsibility for SIA and R&R rests with the government of Nagaland and DPN's responsibility is limited to identification and selection of suitable land based on technical requirement and ensuring budget allocation.
- 6. The provisions of new RFCTLARR Act, 2013 has brought about synergies with the World Bank policy and practices. These imply provisions like Social Impact Assessment; R&R Provisions and Entitlements; Focus on those losing livelihoods; Census surveys and R&R Plan; Providing options and choices; Replacement cost of Land and Assets (Net of Taxes);

Additional provisions for disadvantaged groups; Full payment of compensation and R&R prior to taking over of land and assets and Consultations & Disclosures, Post implementation social audit and impact evaluation etc that are also key to the World Bank Involuntary Resettlement Policy.

#### Safeguards against land acquisition:

7. The act has many provisions which will safeguard against indiscriminate acquisition of farm land and associated impacts like project specific SIA to conclude whether the proposed acquisition serves the public purpose; estimation of affected families and families likely to be displaced; extent of lands, public and private, houses, settlements and other CPRs likely to be affected; whether the extent of land proposed is absolutely bare minimum requirement; whether other alternative sites were considered and found not feasible and whether the social benefits outweigh social costs. Act has special provisions for land inhabited by SCs, STs; provisions restricting acquisition of land in excess of requirement. It discourages acquisition of multi-crop and irrigated land, and makes consent of land owners mandatory for private & PPP projects.

#### **Entitlements:**

8. The entitlements with regard to compensation and assistances towards land acquisition or loss of any assets or livelihood for all categories of people being affected due to land acquisition is briefly outlined in **Table – 2**.

TABLE-2. MINIMUM COMPENSATION & R&R ENTITLEMENTS FOR LAND ACQUISITION

	Provisions  Determination of Compensation:
	•
• Land Owners: includes any person- 1.	4 3 4 3 4 4 1 1
owner of the land or building or part thereof, in the records of the authority concerned;  or  ii) any person who is granted forest rights under the Scheduled Tribes and Other Traditional Forest Dwellers (Recognition of Forest Rights) Act, 2006 or under any other law for the time being in force;  or  iii) who is entitled to be granted Patta rights on the land under any law of the State including assigned lands:  or  iv) any person who has been declared	as specified in the Indian Stamp Act, 1899  or  the average of the sale price for similar type of land situated in the village or vicinity,  or  consented amount of compensation as agreed in case of acquisition of lands for private companies or for public private partnership project.  whichever is higher  Market value x Multiplier* between 1 to 2 in rural areas only (No multiplier in urban areas).  Value of the assets attached to land:  Building/Trees/Wells/Crop etc. as valued by relevant govt. authority;  Land compensation = 1+2  3. Solatium: 100% of total compensation
Authority;	Total Compensation : 1+2+3

(\*) Precise scale shall be determined by the State Govt.

The indicative values of multiplier factor based on distance from urban areas as provided in the act.

Radial Distance from Urban area (Km)	Multiplier Factor
0-10	1.00
10-20	1.20
20-30	1.40
30-40	1.80
40-50	2.00

# B. R&R Package

Elements of Rehabilitation and Resettlement Entitlements for all the affected families (both land owners and the families whose livelihood is primarily dependent on land acquired) in addition to compensation provided above

Sl.	Elements of Res It	Provision
1.	Subsistence grant/allowance for displaced families	Rs. 3000 per month per family for 12 months
2.	The affected families shall be entitled to:	<ul> <li>a. Where jobs are created through the project, mandatory employment for one member per affected family;</li> <li>or</li> <li>b. Rupees 5 lakhs per family;</li> </ul>

		c. Rupees 2000 per month per family as annuity for 20 years, with appropriate index for inflation;	
		The option of availing (a) or (b) or (c) shall be that of the affected family	
3.	Housing units for displacement:  i) If a house is lost in rural areas:  ii)If a house is lost in urban areas	<ul> <li>i. A constructed house shall be provided as per the Indira Awas Yojana specifications.</li> <li>ii. A constructed house shall be provided, which will be not less than 50 sq. mts. in plinth area.</li> <li>In either case the equivalent cost of the house may also be provided in lieu of the house as per the preference of the project affected family.</li> <li>The stamp duty and other fees payable for registration of the house allotted to the affected families shall be borne by the Requiring Body.</li> </ul>	
4.	Transportation cost for displaced families	Rs 50,000/- per affected family	
5.	Resettlement Allowance (for displaced families)	Onetime Rs 50,000/- per affected family	
6.	Cattle shed/ petty shop cost	Onetime financial assistance as appropriate for construction as decided by St. Govt. subject to minimum of Rs.25,000/-	
7.	Artisan/small traders/others (in case of displacement)	Onetime financial assistance as appropriate as decided by State Govt. subject to minimum of Rs.25,000/-	

#### **Special Provisions for SCs/STs**

In addition to the R&R package, SC/ST families will be entitled to the following additional benefits:

- 1. One time financial assistance of Rs. 50,000 per family;
- 2. Families settled outside the district shall be entitled to an additional 25% R&R benefits;
- 3. Payment of one third of the compensation amount at very outset;
- 4. Preference in relocation and resettlement in area in same compact block;
- 5. Free land for community and social gatherings;
- 6. In case of displacement, a Development Plan is to be prepared
- 7. Continuation of reservation and other Schedule V and Schedule VI area benefits from displaced area to resettlement area.

#### **Social Impact Management Plan (SIMP):**

#### **Establishment of Institutions**

- 9. The following bodies are to be established permanently in the state (to cater to all projects proposed in future):
- **➤** The State Social Impact Assessment Unit;
  - ✓ Selecting the SIA team for each project from the individuals and institutions registered/empanelled in the State Database
  - ✓ To develop Project specific ToR
  - ✓ Ensuring no conflicts of interest involving the team members
- > Land Acquisition Rehabilitation and Resettlement Authority;
  - ✓ Appointment of Presiding Officer
- > The office of the Commissioner Rehabilitation & Resettlement;
  - ✓ Appointment of Commissioner Rehabilitation and Resettlement
  - ✓ Appointment of Project Specific Administrator for Rehabilitation and Resettlement
- **➤** The State Level Monitoring Committee;
- > User-friendly website as a public platform to disclose entire work flow of each acquisition case;
- > Formulation of Expert group to study SIA report and recommendation
  - ✓ Commissioner, R&R to appoint the members of the Expert Group
  - ✓ Names of group members to be publically disclosed
- 10. On confirmation of the scheme and finalization of land after exploring alternative site, the DPN would submit a proposal for acquisition of private selected land detailing the extent of land and its exact location. After due process of approval the government shall notify the affected area where selected land is situated for conducting detailed social assessment.

#### **Social Impact Assessments**

■ A detailed Social Impact Assessment (SIA) studies shall be undertaken by an Independent Agency/Institution on a project specific TOR. The SIA agency shall first consult the concerned Panchayat, Municipality, District/Village Council at village level or ward level in the affected area to carry out SIA study. SIA shall assess the purpose of acquisition and estimate the affected families, gender, social group carry out analysis regarding impact on community properties, assets and infrastructure particularly roads, public transport, drainage, sanitation, sources of drinking water, sources of water for cattle, community ponds grazing land, plantations, public utilities electricity supply and health care facilities. The SIA agency shall also prepare a Social Impact Management Plan (SIMP) listing ameliorative measures

required for addressing the likely impact vis-à-vis intended benefit of the project. The SIA report and SIMP shall be subject to public hearing in the affected area after giving adequate publicity for the venue, time etc to ascertain the views of affected families/communities which shall be included in the SIA. The final SIA report shall be published including its translation in local language and shall also be made available to Panchyats, District/Village Councils & Deputy Collector/District Magistrate office for wider circulation. Explicit consent will be required in the case of lands in respect of tribal areas from ADC and the Village Councils. The process flowchart of SIA is presented in **Fig-1**.

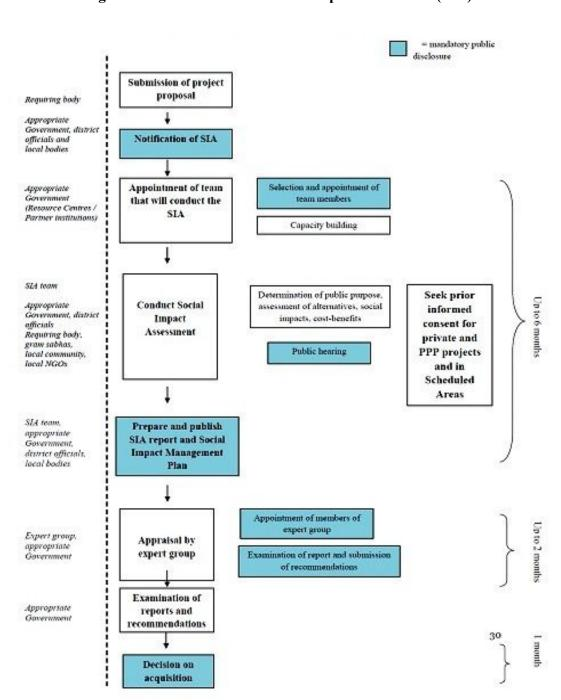


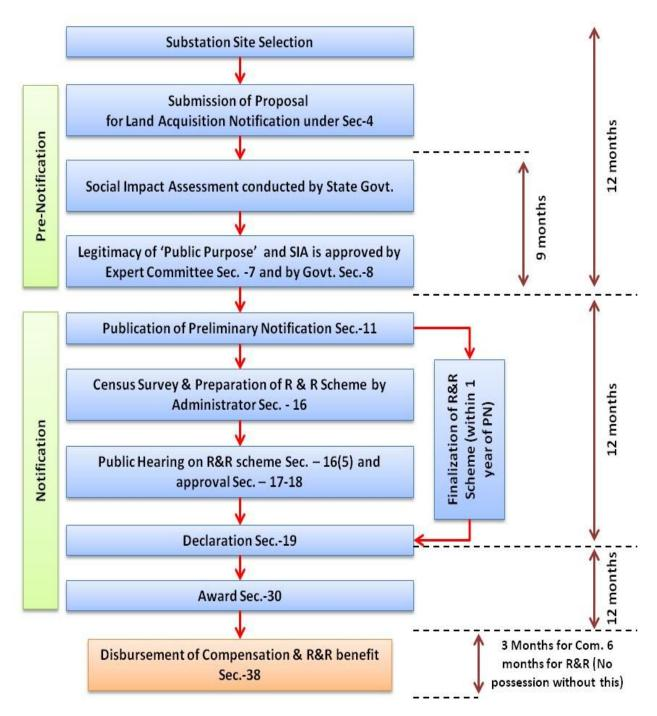
Fig-1 Process Flow chart of Social Impact assessment (SIA)

#### Compensation and Rehabilitation and Resettlement (R&R):

- Based on the SIMP, the Collector shall discuss the Package in a meeting with the Rehabilitation and Resettlement committee at project level, and submit the Package to Commissioner Rehabilitation and Resettlement along with his/her remarks.
- The Commissioner Rehabilitation and Resettlement shall, after due vetting, accords approval to the scheme and make it available in public domain.
- After approval of R & R plan by Commissioner R & R, the Collector shall issue two awards one for land compensation based on procedures described in act & State's rules and second for R & R as per approved SIMP.
- The Collector shall take possession of land after ensuring that full payment of compensation as well as rehabilitation and resettlement entitlements are paid or tendered to the entitled persons within a period of three months for the compensation and a period of six months for the monetary part of rehabilitation and resettlement entitlements as approved and commencing from the date of the award.
- The Collector shall be responsible for ensuring that the rehabilitation and resettlement process is completed in all its aspects before displacing the affected families.
- The Collector shall, as far as possible. not displace any family which has already been displaced by the appropriate Government for the purpose of acquisition under the provisions of this Act, and if so displaced, shall pay an additional compensation equivalent to that of the compensation determined under this Act for the second or successive displacements.

The complete activity flow chart is described in **Fig -2**. It may take about three years to complete the processes. It is also mandatory that no construction can start without the full payment of the compensations.

FIGURE 2: ACTIVITY CHART OF RFCTLARRA, 2013



#### **PART B:**

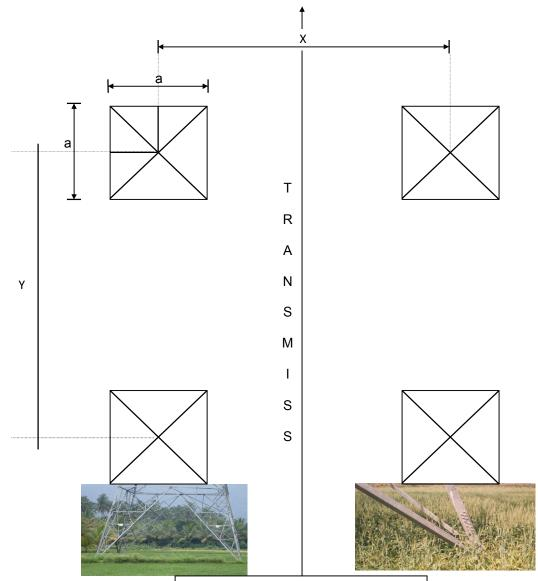
# Compensation Plan for Temporary Damages (CPTD) towards Erection of Tower/ Poles for Transmission/ Distribution Lines

- 1. Land requirements for erecting tower/ poles for transmission/ distribution lines are just minimal. All it requires is to place the foot, four of which warrants an area of 4-6 sq- ft. Lands in respect of the right of way are not acquired as agricultural activities can continue beneath the tower. Further, line alignments are done in such a way so as to avoid settlements and / or structures. Due to inherent flexibility in locating the poles, DPN's avoids habituated area completely hence no relocation of population on account of TL/DL lines are envisaged. Thus, the actual impact is restricted to 4 legs of the tower. Agriculture can continue, as clearly depicted in the **Figure-3**. As per existing law, land for tower/pole and right of way is not acquired and agricultural activities are allowed to continue after construction activity. However, DPN pays compensation to the affected persons/ community for all damages including cost of land below tower to its owner without acquiring it. Thus, compensations are made for following::
- (i) land cost of tower footings;
- (ii) standing crops;
- (iii) trees, if any;
- (iv) other assets like well and
- (v) any other damages/ effects.

Capturing all these, the Implementing agency (IA) will prepare a Compensatory Plan for Temporary Damage (CPTD). The content/coverage of a typical CPTD is placed at the end.

- 2. **Process**. DPN through its "Bee" line survey (i.e. a desk review) on Survey of India (SOI) map (topo-sheets) preferably on 1:50,000 Scale, the Forest Atlas and or Google Earth map examine various route options at least 3 (Three) alternatives referring 'Bee' line as a guiding one between two or multiple origins of proposed transmission/distribution line avoiding/minimizing environmentally and socially sensitive areas based on base line data/information.
- 3. Taking reference to this desk review, a reconnaissance survey in-house or through other agency/ or walk-over survey is undertaken with hand-held GPS for on-site verifications to confirm findings of desk review survey or otherwise. During Recce or W/O survey it may also be possible to identify other better option of route following the criteria of avoidance & minimization, if so the same, after having collected/updated information/data may be considered as another alternative.
- 4. A Social (and Environmental) Assessment is conducted in respect of each of the chosen lines of alignment. The process involved extensive consultations with land owners/farmers and different stakeholders.

FIGURE-3 TYPICAL PLAN OF TRANSMISSION LINE TOWER FOOTINGS



**ACTUAL POSITION ON GROUND** 

#### **INDICATIVE MEASURES**

X & Y = 10-15 METERS

a = 300- 450 mm

- 5. During the process public views and necessary inputs about surroundings/ villages/crops etc. are also necessary and noted for screening/scoping. After comparison and analysis of all E & S parameters so gathered for all alternatives and considering other significant economic benefit associated with the project/subproject, the most optimum route having minimum environment & social impact is selected for further investigation.
- 6. Site office will consults with state forest departments if the line is passing through forest areas. Revenue authorities will be consulted for their views on revenue/other lands. Experts' assistance will be taken, as appropriate, on valuing crops, trees and other assets.
- 7. Social Assessment concludes with: (i) selection of an optimum line; and (ii) a Social Management Plan viz., CPTD. All these are disclosed widely among the stakeholders as well as on the internet and evince a feedback. Due approval will be sought from District/ Village Councils. In case the scheme/project is implemented in predominantly tribal area a separate and comprehensive analysis in respect of likely impact both positive and negative shall be carried out and will be incorporated in the CPTD.
- 8. Responsibility for the conduction of SA, preparation of CPTD rests with the IA The ultimate authority for vetting the affected persons and the nature and extent of compensations rests with the Collector. The entitlement matrix for planning compensation for possible impact is as follows:

#### **Entitlement Matrix for CPTD**

S. No	Issue/Impact	Beneficiary	<b>Entitlement Options</b>
1.	Land area below tower base.	Owner	100% land cost at market value as ascertained by revenue authorities or based on negotiated settlement without actual acquisition/title transfer.
2.	Loss/damage to crops and trees in line corridor	Owner/Tenant/ sharecropper/ leaseholder	Compensation to actual cultivator at market rate for crops and 8 years income for fruit bearing trees*. APs will be given advance notice to harvest their crops.  All timber* will be allowed to retain by the owner.
3.	Other damages (if applicable)	All APs	Actual cost as assessed by the concerned authority.
4.	Loss of structure		
(i)	House	Titleholders	Cash compensation at replacement cost (without deduction for salvaged material) plus Rs. 25,000/- assistance (based on prevailing GOI norms for weaker section housing) for construction of house plus transition benefits as per category-5 below.
(ii)	Shop/ Institutions/ Cattle shed	Individual/ Titleholders	Cash compensation plus Rs. 10000/- for construction of working shed/shop plus transition benefits as per category-5 below

S. No	Issue/Impact	Beneficiary	<b>Entitlement Options</b>
5.	Losses during transition under (i) & (ii) above for Shifting / Transport	Family/unit	Provision of transport or equivalent cash for shifting of material/ cattle from existing place to alternate place
6	Tribal/ Vulnerable APs	Vulnerable APs1	One time additional lump sum assistance not exceeding 25% of total compensation on recommendation of State Authority/ADC/VC.

<sup>\*</sup> Assistance/help of Forest department for timber yielding trees and Horticulture department for fruit bearing trees shall be taken for assessing the true value.

- 9. A notice under Indian Telegraph Act/Electricity Act, 2003 is served to the landowners informing that the proposed transmission line is being routed through the property of the individual concerned. The notice shall contain the particulars of the land, ownership details and the details of the trees/crops inevitability likely to be damaged during the course of the construction of the proposed transmission line and acknowledgement received from land owner. A copy of said notice is further issued to the Revenue Officer, who has been authorized by the Nagaland Govt. for the purpose of assessment/valuation and disbursement of compensation to the affected parties.
- 10. The revenue officer shall further issue a notice of intimation to the concerned landowner and inspect the site to verify the documents related to the proof of ownership and a detailed Mouja list is prepared for the identified trees and crops inevitability damaged during the course of the construction. For assessing the true value of timber yielding trees help of forest officials is taken and for fruit bearing trees help of Horticulture department is taken.
- 11. The Mouja list shall contain the land owner details type of tree/crop, its present age, variety, yielding pattern etc. and the same is prepared at site in the presence of the land owner. These Mouja lists are further compiled and a random verification is conducted by the concerned District Collector or his authorized representative in order to ascertain the assessment carried out by the revenue office is genuine and correct. After this process the District collector issues a tree cutting permit to DPN to enable removal / damage to the standing tree/crop identified in the line corridor.
- 12. Once the tree/crop is removed / damaged, DPN shall issue a tree cutting/crop damaged notice to the land owner with a copy to the Revenue Officer to process the compensation payment. Based on the above the compensation payment is generated by means of a computerized programme developed by the National Informatics Center exclusively for this purpose. The

<sup>&</sup>lt;sup>1</sup> Vulnerable APs include scheduled tribes residing in scheduled areas/ physically handicapped/ disabled families etc.

detailed Valuation statement thus generated using this programme is verified at various levels and approval of payment of compensation is accorded by the concerned District Collectors.

13. On approval of compensation, the revenue officer shall further intimate the amount payable to the different landowners and DPN arranges the payment by way of Demand Draft to the affected parties. The payment is further disbursed at the local village office after due verification of the documents in presence of other witnesses.

# Content of Compensation Plan For Temporary Damages (CPTD)

**Section - I: Project Description:** Brief description of the background, benefits of the project, objective of compensation plan.

**Section – II: Project Impacts:** Minimization of impacts, description of alternative studies made for proposed route of transmission line including systematic analysis of different alternative studied with reference to particular environmental & social parameters like involvement of forest, protected areas, significant economic benefit associated with the project and without the project etc. and reason for selection of proposed route, analysis of impacts including numbers of affected persons/household, land use traversed etc.

.

Section – III: Socio-economic and Environmental Analysis for CPTD: Description of the physical, physiographical, socio-economic condition of the project area including other demographic features of the project area, Preliminary Social assessment, Impact due to project location and design and Critical social review criteria

**Section -IV: Compensation Framework:** Description of compensation plan, Procedure for tree/crops/land compensation.

**Section – V: Stakeholders Participation & Compensation:** Public Consultation during Preliminary Survey and peoples reaction/suggestion if any, Plan for further consultation during implementation

Section – VI: Institutional Arrangements for Implementation and Monitoring: Describing the implementation schedule, Grievances Redressal Mechanism, Disclosure, Evaluation and monitoring plan. Budget provision for compensation

#### **PART-C:**

# **Tribal People Development Framework**

The preliminary assessments made during the project preparation have established that there are tribal people in the project area. It is also ascertained that they do have a collective attachment to the project area particularly in the scheduled area and that they may get affected by the project interventions. Accordingly, to ensure focused and exclusive attention towards such tribals it is envisaged to develop a "Tribal People Development Plan" (TPDP). Since proposed investment programs involve many sub-projects/schemes linear in nature running in different geographical area of state due to which precise information about the tribal people likely to be impacted is not yet firmed up. In order to overcome this limitation, a Tribal People Development Framework (TPDF) is developed which sets out approach and methodology for the preparation of a TPDP.

#### **TPDF Objectives and Policies**

- 1. The objectives of the TPDF are to ensure that if indigenous peoples<sup>2</sup> (referred to as tribal in India) tribal are affected by a project/scheme they:
  - i) are adequately and fully consulted;
  - ii) receive benefits and compensation equal to that of the mainstream population:
  - iii)are provided with special assistance as per laws and policies because of their vulnerabilities vis-à-vis the mainstream population; and
  - iv) receive adequate protection against project adverse impacts on their culture identities.

There are several policies which provide a legal framework for ensuring dedicate attention to the tribals. Article 366(25) of the Indian constitution refers to Scheduled Tribes (STs) as those communities who are scheduled in accordance with Article 342 of the Constitution. According to Article 342 of the Constitution, STs are the tribes or tribal communities or part of or groups within these tribes and tribal communities which have been declared as such by the President through a public notification. Identification of tribes is a State subject. Thus, classification of a tribe would depend on the status of that tribe in the respective State.

<sup>&</sup>lt;sup>2</sup> \* Indigenous People (IP) referred as tribal in India are the distinct groups identified based on their social, cultural, economic, and political traditions and institutions, which are distinct from the mainstream or dominant society and culture. Tribal with similar cultural characteristics are known as 'Adivasi' in Hindi and are recognized as Schedule Tribes (STs) as per the Indian Constitution.

As per OP-4.10 definition these are Members of a distinct indigenous cultural group, Collective attachment to geographically distinct habitats or ancestral territories in the project area and to the natural resources in these habitats and territories, Customary cultural, economic, social, or political institutions that are separate from those of the dominant society or culture, An indigenous language, often different from the official language of the country or region

Further the Fifth and Sixth Schedule of the constitution provides special provision for tribals in selected regions of the country.

2. The World Bank's Operational Policy on Indigenous Peoples (OP 4.10) aims at ensuring that the development process fosters full respect for the dignity, human rights and cultures of indigenous peoples, thereby contributing to the Bank's mission of poverty reduction and sustainable development. It also recognizes that the identities, cultures, lands and resources of indigenous peoples are uniquely intertwined and especially vulnerable to changes caused by development programs hence require special measures to ensure that they are included in and benefit from these programs as appropriate.

#### **Identification of Indigenous Peoples**

- 3. The term "Indigenous Peoples" is used in a generic sense to refer to a distinct, vulnerable, social and cultural group possessing the following characteristics in varying degrees:
  - (a) Self-identification as members of a distinct indigenous cultural group and recognition of this identity by others;
  - (b) Collective attachment to geographically distinct habitats or ancestral territories in the project area and to the natural resources in these habitats and territories;
  - (c) Customary cultural, economic, social, or political institutions that are separate from those of the dominant society and culture; and
  - (d) An indigenous language, often different from the official language of the country or region.

#### **Tribal People Development Framework (TPDF)**

- 4. The TPDF seeks to ensure that tribal communities are informed, consulted, and mobilized to participate in the subproject preparation. The Framework is intended to guide selection and preparation of additional subprojects under the Project where impacts on tribal people are identified to ensure better distribution of the Project benefits and promote development of the indigenous peoples in the Project areas. The framework is prepared in accordance with both the Indian Constitution provisions, RFCTLARRA, 2013 and World Bank's OP-4.10 and serves the following purposes:
  - (a) Identification of the tribal people likely to be impacted by the project interventions;
  - (b) Assess the nature and extent of impacts likely to occur as a result of the project interventions:
  - (c) Prepare a plan (TPDP) outlining measures towards avoiding/ minimizing the negative impacts as well as enhance positive impacts;

- (d) Outlines an approach for the conduction of social assessment for ensuring free, prior, and informed consultation with the affected tribal communities at each stage of project preparation and implementation;
- (e) Putting in place an implementation arrangement of the TPDP, its disclosure and mechanisms to address any grievances.

#### **TPDF – Land Acquisition and Resettlement**

- 5. Whenever after initial screening it is found that some land belonging to tribal community /communities is being needed to be involuntary acquired for setting up of a substation demonstrating/substantiating such acquisition is done only as a last resort by completing the technical investigation including assessment of alternatives and detailed surveys. The detailed report along with land requirement is submitted to the Government of Nagaland (GoN) for further processing as per provisions of RFCTLARRA, 2013. GoN then initiates a SIA through an Independent Agency with a project specific terms of reference. The SIA agency shall first consult the concerned Panchayat, Municipality, District/Village Council at village level or ward level in the affected area to carry out SIA study. SIA shall assess the purpose of acquisition and estimate the affected families, gender, social group carry out analysis regarding impact on community properties, assets and infrastructure particularly roads, public transport, drainage, sanitation, sources of drinking water, sources of water for cattle, community ponds grazing land, plantations, public utilities electricity supply and health care facilities. The SIA agency shall also prepare a Social Impact Management Plan (SIMP) listing ameliorative measures required for addressing the likely impact vis-à-vis intended benefit of the project. The SIA report and SIMP shall be subject to public hearing in the affected area after giving adequate publicity for the venue, time etc to ascertain the views of affected families/communities which shall be included in the SIA. The final SIA report shall be published including its translation in local language and shall also be made available to Panchyats, District/Village Councils & Deputy Collector/District Magistrate office for wider circulation. Detailing of the same is provided below:
  - (i) the prior consent of the concerned Gram Sabha or the Panchayats or the autonomous District Councils at the appropriate level in Scheduled Areas under the Fifth Schedule to the Constitution, as the case may be, shall be obtained in all cases of land acquisition in such areas, before issue of a notification under this Act, or any other Central Act or a State Act for the time being in force.
  - (ii) Provided that the consent of the Panchayats or the Autonomous Districts Councils shall be obtained in cases where the Gram Sabha does not exist or has not been constituted.
  - (iii) In the case of a project involving land acquisition on behalf of a Requiring Body which

involves involuntary displacement of the Scheduled Castes or the Scheduled Tribes families, a Development Plan shall be prepared in such a form as may be prescribed. laying down the details of procedure for settling land rights due, but not settled and restoring titles of the Scheduled Tribes as well as the Scheduled Castes on the alienated land by undertaking a special drive together with land acquisition. This plan is targeted at both SCs and STs, but, for the current purpose, it is referred to as Tribal People Development Plan (TPDP) and contents of such a Development Plan are provided at the end.

- (iv) the TPDP also contain a program for development of alternate fuel, fodder and non-timber forest produce resources on non-forest lands within a period of five years sufficient to meet the requirements of tribal communities as well as the Scheduled Castes.
- (v) In the case of land being acquired from the members of the Scheduled Castes or the Scheduled Tribes, at least one-third of the compensation amount due shall be paid to the affected families initially as first instalment and the rest shall be paid after taking over of the possession of the land.
- (vi) The affected families of the Scheduled Tribes shall be resettled preferably in the same Scheduled Area in a compact block so that they can retain their ethnic, linguistic and cultural identity.
- (vii) The resettlement areas predominantly inhabited by the Scheduled Castes and the Scheduled Tribes shall get land, to such extent as may be decided by the appropriate Government free of cost for community and social gatherings.
- (viii) Any alienation of tribal lands or lands belonging to members of the Scheduled Castes in disregard of the laws and regulations for the time being in force shall be treated as Null and void. and in the case of acquisition of such lands, the rehabilitation and resettlement benefits shall be made available to the original tribal land owners or land owners belonging to the Scheduled Castes.
- (ix) The affected Scheduled Tribes. other traditional forest dwellers and the Scheduled Castes having fishing rights in a river or pond or dam in the affected area shall be given fishing rights in the reservoir area of the irrigation or hydel projects.
- (x) Where the affected families belonging to the Scheduled Castes and the Scheduled Tribes are relocated outside of the district. then they shall be paid an additional 25% rehabilitation and resettlement benefits to which they are entitled in monetary terms along with a one-time entitlement of Rs. 50,000/-.
- (xi) All benefits, including the reservation benefits available to the Scheduled Tribes and the Scheduled Castes in the affected areas shall continue in the resettlement area.
- (xii) Whenever the affected families belonging to the Scheduled Tribes who are residing in the Scheduled Areas referred to in the Fifth Schedule or the tribal areas referred to in the Sixth Schedule to the Constitution are relocated outside those areas, than, all the statutory

safeguards. entitlements and benefits being enjoyed by them under this Act shall be extended to the area to which they are resettled regardless of whether the resettlement area is a scheduled Area referred to in the said Fifth Schedule or a tribal area referred to in the said Sixth Schedule, or not.

(xiii) Where the community rights have been settled under the provisions of the Scheduled 'tribes and Other Traditional Forest Dwellers (Recognition of Forest Rights) Act, 2006. The same shall be quantified in monetary amount and be paid to the individual conceded who has been displaced.

Following entitlement matrix shall be the basis for providing compensation and compatible R&R measures for tribal peoples:

#### MINIMUM COMPENSATION & R&R ENTITLEMENTS FOR LAND ACQUISITION

A. Comprehensive Compensation Package		
Eligibility for Entitlement	Provisions	
The affected families	<b>Determination of Compensation:</b>	
• Land Owners: includes any	1. Market value of the land	
i) whose name is recorded as (he owner of the land or building or part thereof, in the records of the authority concerned;  or  ii) any person who is granted forest rights under the Scheduled Tribes and Other Traditional Forest Dwellers (Recognition of Forest Rights) Act, 2006 or under any other	<ul> <li>as specified in the Indian Stamp Act, 1899         or</li> <li>the average of the sale price for similar type of land situated in the village or vicinity,         or</li> <li>consented amount of compensation as agreed in case of acquisition of lands for private companies or for public private partnership project.</li> <li>whichever is higher</li> <li>Market value x Multiplier* between 1 to 2 in rural areas only (No multiplier in urban areas).</li> </ul>	
law for the time being in force;	2. Value of the assets attached to land:	
iii)who is entitled to be granted Patta rights on the land under any law of the State including assigned lands:	Building/Trees/Wells/Crop etc. as valued by relevant govt. authority;	
or	Land compensation = 1+2	
iv)any person who has been declared	3. Solatium: 100% of total compensation	
as such by an order of the court or Authority;	Total Compensation : 1+2+3	

(\*) Precise scale shall be determined by the State Govt.

The indicative values of multiplier factor based on distance from urban areas as provided in the act.

Radial Distance from Urban area (Km)	Multiplier Factor
0-10	1.00
10-20	1.20
20-30	1.40
30-40	1.80
40-50	2.00

### B. R&R Package

Elements of Rehabilitation and Resettlement Entitlements for all the affected families (both land owners and the families whose livelihood is primarily dependent on land acquired) in addition to compensation provided above

Sl. No.	Elements of R& R Entitlements	Provision
1.	Subsistence grant/allowance for displaced families	Rs. 3000 per month per family for 12 months
2.	The affected families shall be entitled to:	d. Where jobs are created through the project, mandatory employment for one member per affected family;  or  e. Rupees 5 lakhs per family;  or  f. Rupees 2000 per month per family as annuity for 20 years, with appropriate index for inflation;  The option of availing (a) or (b) or (c) shall be that of the affected family
3.	Housing units for displacement:  iii) If a house is lost in rural areas:  iv) If a house is lost in urban areas	<ul> <li>iii. A constructed house shall be provided as per the Indira Awas Yojana specifications.</li> <li>iv. A constructed house shall be provided, which will be not less than 50 sq. mts. in plinth area.</li> <li>In either case the equivalent cost of the house may also be provided in lieu of the house as per the preference of the project affected family.</li> <li>The stamp duty and other fees payable for registration of the house allotted to the affected families shall be borne by the Requiring Body.</li> </ul>
4.	Transportation cost for displaced families	Rs 50,000/- per affected family
5.	Resettlement Allowance (for displaced families)	Onetime Rs 50,000/- per affected family
6.	Cattle shed/ petty shop cost	Onetime financial assistance as appropriate for construction as decided by St. Govt. subject to minimum of Rs.25,000/-
7.	Artisan/small traders/others (in case of displacement)	Onetime financial assistance as appropriate as decided by St. Govt. subject to minimum of Rs.25,000/-

#### **Special Provisions for SCs/STs**

In addition to the R&R package, SC/ST families will be entitled to the following additional benefits:

- 8. One time financial assistance of Rs. 50,000 per family;
- 9. Families settled outside the district shall be entitled to an additional 25% R&R benefits;
- 10. Payment of one third of the compensation amount at very outset;
- 11. Preference in relocation and resettlement in area in same compact block;
- 12. Free land for community and social gatherings;
- 13. In case of displacement, a Development Plan is to be prepared
- 14. Continuation of reservation and other Schedule V and Schedule VI area benefits from displaced area to resettlement area.

### **Consultations and Participation Framework**

- 6. The World Bank OP 4.10 on Indigenous Peoples too emphasizes "a process of free, prior, and informed consultation with the affected tribal People's communities at each stage of the project, and particularly during project preparation, to fully identify their views and ascertain their broad community support for the project. To ensure peoples participation in the planning phase and aiming at promotion of public understanding and fruitful solutions of developmental problems various sections of project affected persons and other stakeholders were and will be engaged in consultations throughout the project planning and implementation stages. In this project, however, it will go beyond consultations, as it is mandatory for the project to seek consent for all plans (SIMP and CPTD) from the Tribal Councils.
- 7. Public participation, consultation and information dissemination begins with initial phases of project preparation. Public consultation activities and information dissemination to PAPs and local authorities continues as the project preparation activities proceed in a project. Through respective local governments and civil society, PAPs are regularly provided with information on the project and the resettlement process prior to and during the project preparation and implementation stages. Information dissemination and consultations shall be a continuous process during preparation, implementation, Monitoring and Evaluation. The information dissemination and consultation with PAPs shall include but not be limited to the following:
  - (i) project description and its likely impacts,
  - (ii) objective of the surveys
  - (iii) entitlement provisions for different impacts.
  - (iv) Mechanisms and procedures for public participation and consultation
  - (v) Resettlement options
  - (vi) Grievance redress mechanisms and procedures
  - (vii) Tentative implementation schedule
  - (viii) Role and responsibilities of different actors
  - (ix) Preferences for mode of compensating for affected fixed assets
  - (x) Household consultations for skill improvement training, use of compensation amount and livelihood restoration
- 8. A detailed consultation and communication procedure placed at Annexure-23 shall be used for each sub-project as part of the TPDP. Some of the methods that can be used for the purpose of communication will include provisions of information boards, pamphlets distribution, wall paintings, drum beating, organizing meetings with key informants and village committees and opinion gathering through post cards, phones and Short Messaging services (SMSes). The GRM as detailed out in main document shall also be applicable without any discrimination for TPDF. The following information shall be included in the TPDP:

- > Description followed by analysis of the social structure of the population.
- > Inventory of the resources and analysis of the sources of income of the population
- > Information about the systems of production practiced by tribals
- > Relationship of tribal groups to the proposed project
- Examination of land tenure issues including lands under customary rule and assurance of continued use of these resources by the groups involved.
- > Strategy for local participation including mechanisms defined with the assistance and in consultation with tribal peoples for their participation in decision making process throughout project planning, implementation and evaluation cycle.
- > Summary of Public Consultation process.
- > Identification of development interventions or mitigation activities including measures to enhance tribal participation in the activities proposed under the project
- > An implementation schedule with benchmarks to assess progress
- > Monitoring and evaluation, including specific indicators
- > Detailed cost estimates/budget and financing plan and sources of funds for the TPDP covering planned activities.
- > Organisation support/ institutional capacity like the government institutions responsible for tribal development
- > Maps

#### **Tribal Land Acquisition Process:**

9. Land acquisition processes that need to be completed in a sequence has already been discussed in main ESPP report and Annexure-4. However, special provisions as applicable to the lands acquisition in Tribal /scheduled areas are enumerated below:

S. No.	Aspects	Actions	Special provisions for tribal /Scheduled Areas	
1.	Preliminary Investigation for determination of Social Impact and public purpose.	Notification for the commencement of Social Impact assessment study to be made available in local language to concerned Panchayat/Municipality and to offices of district collector/subdivisional magistrate/tehsil (hereinafter referred to as local bodies)	As far as possible, no acquisition of land shall be made in the Scheduled Areas  Where such acquisition does take place it shall be done only as a demonstrable last resort	
		Consultation with the concerned Panchayat, Municipality or Municipal Corporation, as the case may be and carry out a social impact assessment (SIA) study  SIA study to be made public in	Land for traditional tribal institutions and burial and cremation grounds taken into consideration while conducting the SIA	
		manner specified in the Act Preparation of Social Impact Management Plan (SIMP)	In case of a project involving land acquisition /involuntary displacement of the Scheduled Castes or the Scheduled Tribes families, a Development Plan shall be prepared laying down the details of procedure for	

			settling land rights due but not settled and restoring titles of the scheduled Tribes as well as the Scheduled Castes on the alienated land by undertaking a special drive together with land acquisition  The Development Plan shall also contain a programme for development of alternate fuel, fodder and non-timber forest produce resources on non-forest lands within a period of five years sufficient to meet the requirements of tribal communities as well as the Scheduled Castes.
		Public hearing for Social Impact Assessment (when prepared under section-4 of the act)	
2	Appraisal of SIA by expert group	SIA report is evaluated by an independent multi-disciplinary Expert Group, as may be constituted by appropriate Govt.  Recommendations of the expert group made available to the local bodies and in the affected areas in local language  The appropriate govt. would recommend the such area for	
		acquisition after examining the expert group report (and report from the collector if any)	
3	Publication of preliminary notification	Notification (hereinafter referred to as preliminary notification) to that effect along with details of the land to be acquired in rural and urban areas shall be published (Notification to be issued within 12 months from DoA of SIA)  Immediately after issuance of the	-
		notification, the concerned Gram Sabhas at the village level, municipalities in case of municipal areas and the Autonomous Councils	

in case of the areas referred to in the Sixth Schedule to the Constitution, shall be informed of the contents of the notification issued under the said sub-section in all cases of land acquisition at a meeting called especially for this purpose.  After issuance of notice, the Collector shall, before the issue of a declaration under section 19, undertake and complete the exercise of updating of land records as prescribed within a period of two months.  Preliminary survey of land Payment for damage (if any) during survey  Upon the publication of the Collector, the Administrator for Resettlement Scheme by the Administrator shall, based on the survey and census prepare a draft Rehabilitation and Resettlement Scheme (including time limit)  The Administrator shall, based on the survey and census prepare a draft Rehabilitation and Resettlement Scheme (including time limit)  The affected families of the Scheduled Tribes shall be resettled preferably in the same Scheduled Tribes and cultural identity.  The resettlement areas predominantly inhabited by the Scheduled Tribes shall goduct a survey and undertake a census prepare a draft Rehabilitation and Resettlement Scheme (including time limit)  The affected families of the Scheduled Tribes shall be resettled preferably in the same Scheduled Tribes shall god the same shall conduct a start of the Scheduled Tribes and cultural identity.  The resettlement areas predominantly inhabited by the Scheduled Tribes, other traditional forest dwellers and the Scheduled Tribes, other traditional forest dwellers and the Scheduled Tribes, other traditional forest dwellers and the Scheduled Castes and the Scheduled Castes and the Scheduled Tribes, other traditional forest dwellers and the Scheduled Tribes, other traditional forest dwellers and the Scheduled Castes and the Scheduled Tribes, other traditional forest dwellers and the Scheduled Tribes, other traditional forest dwellers and the Scheduled Tribes, other traditional forest dwellers and the Scheduled Tribes, other traditional for				
shall be informed of the contents of the notification issued under the said sub-section in all cases of land acquisition at a meeting called especially for this purpose.  After issuance of notice, the Collector shall, before the issue of a declaration under section 19, undertake and complete the exercise of updating of land records as prescribed within a period of two months.  Preliminary survey of land Payment for damage (if any) during survey  Upon the publication of the preliminary notification by the Administrator and Resettlement Scheme by the Administrator Fine Administrator for Rehabilitation and Resettlement Scheme (including time limit)  The Administrator shall, based on the survey and undertake a census of the affected families  The Administrator shall, based on the survey and undertake a census of the affected families  The Administrator shall, based on the survey and undertake a census of the affected families  The Administrator shall, based on the survey and undertake a census of the affected families  The Administrator shall, based on the survey and census prepare a draft Rehabilitation and Resettlement Scheme (including time limit)  The affected families  The resettlement areas predominantly inhabited by the Scheduled Tribes shall get land, to such extent as may be decided by the appropriate Government free of cost for community and social gatherings.  The affected Scheduled Tribes, other traditional forest dwellers and the Scheduled Castes and the Scheduled Tribes of the scheduled Tribes shall get land, to such extent as may be decided by the appropriate Government free of cost for community and social gatherings.  The affected Scheduled Tribes of the scheduled Trib			in case of the areas referred to in the	
the notification issued under the said sub-section in all cases of land acquisition at a meeting called especially for this purpose.  After issuance of notice, the Collector shall, before the issue of a declaration under section 19, undertake and complete the exercise of updating of land records as prescribed within a period of two months.  Preliminary survey of land Payment for damage (if any) during survey  Upon the publication of the preliminary notification by the Collector, the Administrator for Rehabilitation and Resettlement shall conduct a survey and undertake a census of the affected families  The Administrator shall, based on the survey and census prepare a draft Rehabilitation and Resettlement Scheme (including time limit)  The Administrator shall, based on the survey and census prepare a draft Rehabilitation and Resettlement Scheme (including time limit)  The Administrator shall, based on the survey and census prepare a draft Rehabilitation and Resettlement Scheme (including time limit)  The Administrator shall, based on the survey and census prepare a draft when the scheduled Area in a compact block so that they can retain the Scheduled Area in a compact block so that they can retain the Scheduled Castes and the S			Sixth Schedule to the Constitution,	
sub-section in all cases of land acquisition at a meeting called especially for this purpose.  After issuance of notice, the Collector shall, before the issue of a declaration under section 19, undertake and complete the exercise of updating of land records as prescribed within a period of two months.  Preliminary survey of land Payment for damage (if any) during survey  Upon the publication of the preliminary notification by the Collector, the Administrator for Rehabilitation and Resettlement Scheme by the Administrator  Administrator  Administrator  Administrator shall, based on the survey and census of the affected families  The Administrator shall, based on the survey and census prepare a draft Rehabilitation and Resettlement Scheduled Tribes shall be resettled preferably in the same Scheduled Area in a compact the scheduled Tribes and the Scheduled Area in a compact to such extent as may be decided by the appropriate Government free of cost for community and social gatherings.  The affected Scheduled Tribes and the Scheduled Tribes shall be to such extent as may be decided by the appropriate Government free of cost for community and social gatherings.  The affected Scheduled Tribes other traditional forest dwelters and the Scheduled Castes and the Scheduled Castes and the Scheduled Tribes other traditional forest dwelters and the Scheduled Castes and the Scheduled Tribes other traditional forest dwelters and the Scheduled Castes and the Scheduled Tribes other traditional forest dwelters and the Scheduled Castes and the Scheduled Tribes other traditional forest dwelters and the Scheduled Tribes other t				
acquisition at a meeting called especially for this purpose.  After issuance of notice, the Collector shall, before the issue of a declaration under section 19, undertake and complete the exercise of updating of land records as prescribed within a period of two months.  Preliminary survey of land Payment for damage (if any) during survey  Upon the publication of the preliminary notification by the Collector, the Administrator for Rehabilitation and Resettlement shall conduct a survey and undertake a census of the affected families  The Administrator shall, based on the survey and census prepare a draft Rehabilitation and Resettlement Scheme (including time limit)  The Afferise shall be said to such extent as may be decided by the appropriate Government free of cost for community and social gatherings.  The affected Scheduled Tribes shall gel land, to such extent as may be decided by the appropriate Government free of cost for community and social gatherings.  The affected Scheduled Tribes and the Scheduled Castes and the Scheduled				
especially for this purpose.  After issuance of notice, the Collector shall, before the issue of a declaration under section 19, undertake and complete the exercise of updating of land records as prescribed within a period of two months.  Preliminary survey of land Payment for damage (if any) during survey  Upon the publication of the preliminary notification by the Collector, the Administrator for Rehabilitation and Resettlement Scheme by the Administrator shall conduct a survey and undertake a census of the affected families  The Administrator shall, based on the survey and census prepare a draft Rehabilitation and Resettlement Scheme (including time limit)  The affected families of the Scheduled Tribes shall be resettled preferably in the same Scheduled Area in a compact to such extent as may be decided by the appropriate Government free of cost for community and social gatherings.  The affected Scheduled Tribes, other traditional forest dwellers and the Scheduled Tribes and the Scheduled Tribes and cultural identity.  The resettlement areas prodominantly inhabited by the Scheduled Tribes and cultural identity.  The affected Scheduled Tribes, other traditional forest dwellers and the Scheduled Tribes and the Scheduled Tribes and the Scheduled Tribes and cultural identity.  The affected Scheduled Tribes, other traditional forest dwellers and the Scheduled Tribes and the Scheduled Tribes, other traditional forest dwellers				
After issuance of notice, the Collector shall, before the survey and undertake and complete the exercise of updating of land records as prescribed within a period of two months.  Preliminary survey of land Payment for damage (if any) during survey  4 Preparation of Rehabilitation and Resettlement Scheme by the Administrator  Administrator for Rehabilitation and Resettlement shall conduct a survey and undertake a census of the affected families  The Administrator shall, based on the survey and census prepare a draft Rehabilitation and Resettlement Scheme (including time limit)  After issuance of notice, the consultance of two months.  Preliminary survey of land Payment for damage (if any) during survey  Administrator for Rehabilitation and Resettlement shall conduct a survey and undertake a census of the affected families of the resettled preferably in the same Scheduled Tribes shall be resettled preferably in the same Scheduled Castes and the Scheduled Castes and the Scheduled Tribes shall get land, to such extent as may be decided by the appropriate Government free of cost for community and social gatherings.  The affected Scheduled Tribes, other traditional forest dwellers and the Scheduled Castes having fishing rights in a river or pond or dam in the affected area shall be given fishing rights in the reservoir area of the irrigation or hydel projects.  The draft Rehabilitation and Resettlement scheme referred to in sub-section (2) shall be made known locally by wide publicity in the affected area and discussed in the concerned Gram Sabhas or			1 1	
Collector shall, before the issue of a declaration under section 19, undertake and complete the exercise of updating of land records as prescribed within a period of two months.  Preliminary survey of land Payment for damage (if any) during survey  4 Preparation of Rehabilitation and Resettlement Scheme by the Administrator  The Administrator  Administrator  The Administrator shall, based on the survey and census prepare a draft Rehabilitation and Resettlement Scheme (including time limit)  The Administrator shall, based on the survey and census prepare a draft Rehabilitation and Resettlement Scheme (including time limit)  The affected families of the Scheduled Tribes shall be resettled preferably in the same Scheduled Area in a compact block so that they can retain their ethnic, linguistic and cultural identity.  The resettlement areas predominantly inhabited by the Scheduled Castes and the Scheduled Tribes, other traditional forest dwellers and the Scheduled Tribes of community and social gatherings.  The affected Scheduled Tribes, other traditional forest dwellers and the Scheduled Castes having fishing rights in a river or pond or dam in the affected area shall be given fishing rights in the reservoir area of the irrigation or hydel projects.  The draft Rehabilitation and Resettlement scheme referred to in sub-section (2) shall be made known locally by wide publicity in the affected area and discussed in the concerned Gram Sabhas or				
declaration under section 19, undertake and complete the exercise of updating of land records as prescribed within a period of two months.  Preliminary survey of land Payment for damage (if any) during survey  Upon the publication of the preliminary notification by the Collector, the Administrator of Rehabilitation and Resettlement shall conduct a survey and undertake a census of the affected families  The Administrator shall, based on the survey and census prepare a draft Rehabilitation and Resettlement Scheme (including time limit)  The Administrator Scheme (including time limit)  The affected families of the resettled preferably in the same Scheduled Tribes shall be resettled preferably in the same Scheduled Castes and the Scheduled Castes and the Scheduled Tribes shall get land, to such extent as may be decided by the appropriate Government free of cost for community and social gatherings.  The affected Scheduled Tribes shall get land, to such extent as may be decided by the appropriate Government free of cost for community and social gatherings.  The affected Scheduled Tribes shall get land, to such extent as may be decided by the appropriate Government free of cost for community and social gatherings.  The affected Scheduled Castes having fishing rights in a river or pond or dam in the affected area shall be given fishing rights in the reservoir area of the irrigation or hydel projects.				
undertake and complete the exercise of updating of land records as prescribed within a period of two months.  Preliminary survey of land Payment for damage (if any) during survey  4 Preparation of Rehabilitation and Resettlement Scheme by the Administrator  Resettlement Scheme by the Administrator shall conduct a survey and undertake a census of the affected families  The Administrator shall, based on the survey and census prepare a draft Rehabilitation and Resettlement Scheme (including time limit)  The Administrator shall, based on the survey and census prepare a draft Rehabilitation and Resettlement Scheme (including time limit)  The administrator shall, based on the survey and census prepare a draft Rehabilitation and Resettlement Scheme (including time limit)  The affected families of the Scheduled Tribes shall be resettled preferably in the same Scheduled Area in a compact block so that they can retain their ethnic, linguistic and cultural identity.  The resettlement areas predominantly inhabited by the Scheduled Tribes shall get land, to such extent as may be decided by the appropriate Government free of cost for community and social gatherings.  The affected Scheduled Tribes other traditional forest dwellers and the Scheduled Castes having fishing rights in a river or pond or dam in the affected area shall be given fishing rights in the reservoir area of the irrigation or hydel projects.			•	
of updating of land records as prescribed within a period of two months.  Preliminary survey of land Payment for damage (if any) during survey  4 Preparation of Rehabilitation and Resettlement Scheme by the Administrator of Rehabilitation and Resettlement Scheme by the Administrator and Resettlement Scheme by the Administrator shall, based on the survey and census prepare a draft Rehabilitation and Resettlement Scheme (including time limit)  The Administrator shall, based on the survey and census prepare a draft Rehabilitation and Resettlement Scheme (including time limit)  The resettled preferably in the same Scheduled Area in a compact block so that they can retain their ethnic, linguistic and cultural identity.  The resettlement areas predominantly inhabited by the Scheduled Castes and the Scheduled Tribes shall get land, to such extent as may be decided by the appropriate Government free of cost for community and social gatherings.  The affected Scheduled Tribes, other traditional forest dwellers and the Scheduled Castes having lishing rights in a rive or pond or dam in the affected area shall be given fishing rights in the reservoir area of the irrigation or hydel projects.  The draft Rehabilitation and Resettlement scheme referred to in sub-section (2) shall be made known locally by wide publicity in the affected area and discussed in the concerned Gram Sabhas or				
prescribed within a period of two months.  Preliminary survey of land Payment for damage (if any) during survey  4 Preparation of Rehabilitation and Resettlement Scheme by the Administrator  Resttlement Scheme by the Administrator shall, based on the survey and census prepare a draft Rehabilitation and Resettlement Scheduled Tribes shall be same Resettlement Scheme (including time limit)  Preliminary notification by the Collector, the Administrator for Rehabilitation and Resettlement Scheme (including time limit)  The affected families of the Scheduled Tribes shall be resettled preferably in the same Scheduled Area in a compact block so that they can retain their ethnic, linguistic and cultural identity.  The resettlement areas predominantly inhabited by the Scheduled Castes and the Scheduled Castes and the Scheduled Tribes shall get land, to such extent as may be decided by the appropriate Government free of cost for community and social gatherings.  The affected Scheduled Tribes, other traditional forest dwellers and the Scheduled Castes and the Scheduled Castes and the Scheduled Castes and the Scheduled Castes and the Scheduled Tribes, other traditional forest dwellers and the Scheduled Castes and t				
## Administrator  4 Preparation of Rehabilitation and Resettlement Scheme by the Administrator of the Administrator and Resettlement Scheme by the Administrator and Resettlement Scheme by the Administrator of the survey and census prepare a draft Rehabilitation and Resettlement Scheme (including time limit)  ### The Administrator shall, based on the survey and census prepare a draft Rehabilitation and Resettlement Scheme (including time limit)  ### The Administrator shall, based on the survey and census prepare a draft Rehabilitation and Resettlement Scheme (including time limit)  ### The Administrator shall, based on the survey and census prepare a draft Rehabilitation and Resettlement Scheme (including time limit)  ### The resettlement areas predominantly inhabited by the Scheduled Tribes shall get land, to such extent as may be decided by the appropriate Government free of cost for community and social gatherings.  ### The affected Scheduled Tribes, other traditional forest dwellers and the Scheduled Castes and the Scheduled Tribes, other traditional forest dwellers and the Scheduled Tribes and the Scheduled Tribes and the Sc				
Preliminary survey of land Payment for damage (if any) during survey  4 Preparation of Rehabilitation and Collector, the Administrator for Resettlement Scheme by the Administrator  The Administrator shall, based on the survey and census prepare a draft Rehabilitation and Resettlement Scheme (including time limit)  The Administrator shall, based on the survey and census prepare a draft Rehabilitation and Resettlement Scheme (including time limit)  The resettlement areas predominantly inhabited by the Scheduled Castes and the Scheduled Tribes shall be scheduled Area in a compact block so that they can retain their ethnic, linguistic and cultural identity.  The resettlement areas predominantly inhabited by the Scheduled Castes and the Scheduled Tribes shall get land, to such extent as may be decided by the appropriate Government free of cost for community and social gatherings.  The affected Scheduled Tribes, other traditional forest dwellers and the Scheduled Castes having fishing rights in a river or pond or dam in the affected area shall be given fishing rights in the reservoir area of the irrigation or hydel projects.			-	
Payment for damage (if any) during survey  4 Preparation of Rehabilitation and Resettlement Scheme by the Administrator of Rehabilitation and Resettlement shall conduct a survey and undertake a census of the affected families  The Administrator survey and census prepare a draft Rehabilitation and Resettlement Scheme (including time limit)  The Administrator shall, based on the survey and census prepare a draft Rehabilitation and Resettlement Scheme (including time limit)  The affected families  The affected families of the Scheduled Tribes shall be resettled preferably in the same Scheduled Area in a compact block so that they can retain their ethnic, linguistic and cultural identity.  The resettlement areas predominantly inhabited by the Scheduled Castes and the Scheduled Tribes shall get land, to such extent as may be decided by the appropriate Government free of cost for community and social gatherings.  The affected Scheduled Tribes, other traditional forest dwellers and the Scheduled Castes having fishing rights in a river or pond or dam in the affected area shall be given fishing rights in the reservoir area of the irrigation or hydel projects.  The draft Rehabilitation and Resettlement scheme referred to in sub-section (2) shall be made known locally by wide publicity in the affected area and discussed in the concerned Gram Sabhas or				
4 Preparation of Rehabilitation and Resettlement Scheme by the Administrator  Administrator shall, based on the survey and census prepare a draft Rehabilitation and Resettlement Scheme (including time limit)  Administrator  Administrator shall, based on the survey and census prepare a draft Rehabilitation and Resettlement Scheme (including time limit)  Administrator  Administrator shall, based on the survey and census prepare a draft Rehabilitation and Resettlement Scheme (including time limit)  Administrator  Administrator  Administrator  Administrator shall, based on the scheduled Tribes shall be Scheduled Tribes shall be Scheduled Tribes shall get land, to such extent as may be decided by the appropriate Government free of cost for community and social gatherings.  The affected Scheduled Tribes, other traditional forest dwellers and the Scheduled Castes having fishing rights in a river or pond or dam in the affected area shall be given fishing rights in the reservoir area of the irrigation or hydel projects.  The draft Rehabilitation and Resettlement scheme referred to in sub-section (2) shall be made known locally by wide publicity in the affected area and discussed in the concerned Gram Sabhas or				
Preparation of Rehabilitation and Resettlement Scheme by the Administrator and Resettlement Scheme by the Administrator and Resettlement Scheme by the Administrator shall, based on the survey and census of the affected families and Resettlement Scheme (including time limit)  The Administrator shall, based on the survey and census prepare a draft Rehabilitation and Resettlement Scheme (including time limit)  The affected families of the Scheduled Tribes shall be resettled preferably in the same block so that they can retain their ethnic, linguistic and cultural identity.  The resettlement areas predominantly inhabited by the Scheduled Tribes shall get land, to such extent as may be decided by the appropriate Government free of cost for community and social gatherings.  The affected Scheduled Tribes, other traditional forest dwellers and the Scheduled Castes having fishing rights in a river or pond or dam in the affected area shall be given fishing rights in the reservoir area of the irrigation or hydel projects.  The draft Rehabilitation and Resettlement scheme referred to in sub-section (2) shall be made known locally by wide publicity in the affected area and discussed in the concerned Gram Sabbas or				
Rehabilitation and Resettlement Scheme by the Administrator  Resettlement Scheme by the Administrator accessed of the affected families  The Administrator shall, based on the survey and census prepare a draft Rehabilitation and Resettlement Scheduled Tribes shall be resettled preferably in the same Scheduled Area in a compact block so that they can retain their ethnic, linguistic and cultural identity.  The resettlement areas predominantly inhabited by the Scheduled Tribes shall be feeded by the appropriate Government free of cost for community and social gatherings.  The affected Scheduled Tribes shall be decided by the appropriate Government free of cost for community and social gatherings.  The affected Scheduled Tribes of the interest of the scheduled Tribes of the interest of the scheduled Tribes of the scheduled Tribes of the interest of the in	4	Preparation of	J	
and Resettlement Scheme by the Administrator for Rehabilitation and Resettlement shall conduct a survey and undertake a census of the affected families  The Administrator shall, based on the survey and census prepare a draft Rehabilitation and Resettlement Scheme (including time limit)  The Administrator shall, based on the survey and census prepare a draft Rehabilitation and Resettlement Scheme (including time limit)  The Administrator shall, based on the survey and census prepare a draft Rehabilitation and Resettlement Scheme (including time limit)  The Administrator shall, based on the survey and census prepare a draft Rehabilitation and Resettlement Scheme (including time limit)  The affected families of the Scheduled Area in a compact block so that they can retain their ethnic, linguistic and cultural identity.  The resettlement areas predominantly inhabited by the Scheduled Tribes shall get land, to such extent as may be decided by the appropriate Government free of cost for community and social gatherings.  The affected Scheduled Tribes, other traditional forest dwellers and the Scheduled Castes having fishing rights in a river or pond or dam in the affected area shall be given fishing rights in the reservoir area of the irrigation or hydel projects.  The draft Rehabilitation and Resettlement scheme referred to in sub-section (2) shall be made known locally by wide publicity in the affected area and discussed in the concerned Gram Sabhas or				
Resettlement Scheme by the Administrator  Rehabilitation and Resettlement shall conduct a survey and undertake a census of the affected families  The Administrator shall, based on the survey and census prepare a draft Rehabilitation and Resettlement Scheme (including time limit)  The Administrator shall, based on the survey and census prepare a draft Rehabilitation and Resettlement Scheme (including time limit)  The affected families of the Scheduled Tribes shall be resettled preferably in the same block so that they can retain their ethnic, linguistic and cultural identity.  The resettlement areas predominantly inhabited by the Scheduled Castes and the Scheduled Tribes shall get land, to such extent as may be decided by the appropriate Government free of cost for community and social gatherings.  The affected Scheduled Tribes, other traditional forest dwellers and the Scheduled Castes having fishing rights in a river or pond or dam in the affected area shall be given fishing rights in the reservoir area of the irrigation or hydel projects.  The draft Rehabilitation and Resettlement scheme referred to in sub-section (2) shall be made known locally by wide publicity in the affected area and discussed in the concerned Gram Sabhas or				
Scheme by the Administrator    Scheme by the Administrator   The Administrator   The Administrator shall, based on the survey and census prepare a draft Rehabilitation and Resettlement Scheme (including time limit)   The affected families of the scheduled Area in a compact block so that they can retain their ethnic, linguistic and cultural identity.			,	
Administrator    a census of the affected families   The Administrator shall, based on the survey and census prepare a draft Rehabilitation and Resettlement Scheme (including time limit)   The affected families of the Scheduled Tribes shall be resettled preferably in the same Scheduled Area in a compact block so that they can retain their ethnic, linguistic and cultural identity.    The resettlement areas predominantly inhabited by the Scheduled Castes and the Scheduled Tribes shall get land, to such extent as may be decided by the appropriate Government free of cost for community and social gatherings.    The affected Scheduled Tribes, other traditional forest dwellers and the Scheduled Castes having fishing rights in a river or pond or dam in the affected area shall be given fishing rights in the reservoir area of the irrigation or hydel projects.    The draft Rehabilitation and Resettlement scheme referred to in sub-section (2) shall be made known locally by wide publicity in the affected area and discussed in the concerned Gram Sabhas or				
The Administrator shall, based on the survey and census prepare a draft Rehabilitation and Resettlement Scheme (including time limit)  The resettled preferably in the same Scheduled Area in a compact block so that they can retain their ethnic, linguistic and cultural identity.  The resettlement areas predominantly inhabited by the Scheduled Castes and the Scheduled Tribes shall get land, to such extent as may be decided by the appropriate Government free of cost for community and social gatherings.  The affected Scheduled Tribes, other traditional forest dwellers and the Scheduled Castes having fishing rights in a river or pond or dam in the affected area shall be given fishing rights in the reservoir area of the irrigation or hydel projects.  The draft Rehabilitation and Resettlement scheme referred to in sub-section (2) shall be made known locally by wide publicity in the affected area and discussed in the concerned Gram Sabhas or			_	
the survey and census prepare a draft Rehabilitation and Resettlement Scheme (including time limit)  Scheduled Area in a compact block so that they can retain their ethnic, linguistic and cultural identity.  The resettlement areas predominantly inhabited by the Scheduled Tribes shall get land, to such extent as may be decided by the appropriate Government free of cost for community and social gatherings.  The affected Scheduled Tribes, other traditional forest dwellers and the Scheduled Castes having fishing rights in a river or pond or dam in the affected area shall be given fishing rights in the reservoir area of the irrigation or hydel projects.  The draft Rehabilitation and Resettlement scheme referred to in sub-section (2) shall be made known locally by wide publicity in the affected area and discussed in the concerned Gram Sabhas or				The affected families of the
Resettlement scheme (including time limit)  Scheduled Area in a compact block so that they can retain their ethnic, linguistic and cultural identity.  The resettlement areas predominantly inhabited by the Scheduled Tribes shall get land, to such extent as may be decided by the appropriate Government free of cost for community and social gatherings.  The affected Scheduled Tribes, other traditional forest dwellers and the Scheduled Castes having fishing rights in a river or pond or dam in the affected area shall be given fishing rights in the reservoir area of the irrigation or hydel projects.  The draft Rehabilitation and Resettlement scheme referred to in sub-section (2) shall be made known locally by wide publicity in the affected area and discussed in the concerned Gram Sabhas or			1	
time limit)  block so that they can retain their ethnic, linguistic and cultural identity.  The resettlement areas predominantly inhabited by the Scheduled Castes and the Scheduled Tribes shall get land, to such extent as may be decided by the appropriate Government free of cost for community and social gatherings.  The affected Scheduled Tribes, other traditional forest dwellers and the Scheduled Castes having fishing rights in a river or pond or dam in the affected area shall be given fishing rights in the reservoir area of the irrigation or hydel projects.  The draft Rehabilitation and Resettlement scheme referred to in sub-section (2) shall be made known locally by wide publicity in the affected area and discussed in the concerned Gram Sabhas or			draft Rehabilitation and	resettled preferably in the same
their ethnic, linguistic and cultural identity.  The resettlement areas predominantly inhabited by the Scheduled Castes and the Scheduled Tribes shall get land, to such extent as may be decided by the appropriate Government free of cost for community and social gatherings.  The affected Scheduled Tribes, other traditional forest dwellers and the Scheduled Castes having fishing rights in a river or pond or dam in the affected area shall be given fishing rights in the reservoir area of the irrigation or hydel projects.  The draft Rehabilitation and Resettlement scheme referred to in sub-section (2) shall be made known locally by wide publicity in the affected area and discussed in the concerned Gram Sabhas or			Resettlement Scheme (including	Scheduled Area in a compact
cultural identity.  The resettlement areas predominantly inhabited by the Scheduled Castes and the Scheduled Tribes shall get land, to such extent as may be decided by the appropriate Government free of cost for community and social gatherings.  The affected Scheduled Tribes, other traditional forest dwellers and the Scheduled Castes having fishing rights in a river or pond or dam in the affected area shall be given fishing rights in the reservoir area of the irrigation or hydel projects.  The draft Rehabilitation and Resettlement scheme referred to in sub-section (2) shall be made known locally by wide publicity in the affected area and discussed in the concerned Gram Sabhas or			time limit)	block so that they can retain
The resettlement areas predominantly inhabited by the Scheduled Castes and the Scheduled Tribes shall get land, to such extent as may be decided by the appropriate Government free of cost for community and social gatherings.  The affected Scheduled Tribes, other traditional forest dwellers and the Scheduled Castes having fishing rights in a river or pond or dam in the affected area shall be given fishing rights in the reservoir area of the irrigation or hydel projects.  The draft Rehabilitation and Resettlement scheme referred to in sub-section (2) shall be made known locally by wide publicity in the affected area and discussed in the concerned Gram Sabhas or				their ethnic, linguistic and
predominantly inhabited by the Scheduled Castes and the Scheduled Tribes shall get land, to such extent as may be decided by the appropriate Government free of cost for community and social gatherings.  The affected Scheduled Tribes, other traditional forest dwellers and the Scheduled Castes having fishing rights in a river or pond or dam in the affected area shall be given fishing rights in the reservoir area of the irrigation or hydel projects.  The draft Rehabilitation and Resettlement scheme referred to in sub-section (2) shall be made known locally by wide publicity in the affected area and discussed in the concerned Gram Sabhas or				cultural identity.
predominantly inhabited by the Scheduled Castes and the Scheduled Tribes shall get land, to such extent as may be decided by the appropriate Government free of cost for community and social gatherings.  The affected Scheduled Tribes, other traditional forest dwellers and the Scheduled Castes having fishing rights in a river or pond or dam in the affected area shall be given fishing rights in the reservoir area of the irrigation or hydel projects.  The draft Rehabilitation and Resettlement scheme referred to in sub-section (2) shall be made known locally by wide publicity in the affected area and discussed in the concerned Gram Sabhas or				
Scheduled Castes and the Scheduled Tribes shall get land, to such extent as may be decided by the appropriate Government free of cost for community and social gatherings.  The affected Scheduled Tribes, other traditional forest dwellers and the Scheduled Castes having fishing rights in a river or pond or dam in the affected area shall be given fishing rights in the reservoir area of the irrigation or hydel projects.  The draft Rehabilitation and Resettlement scheme referred to in sub-section (2) shall be made known locally by wide publicity in the affected area and discussed in the concerned Gram Sabhas or				
Scheduled Tribes shall get land, to such extent as may be decided by the appropriate Government free of cost for community and social gatherings.  The affected Scheduled Tribes, other traditional forest dwellers and the Scheduled Castes having fishing rights in a river or pond or dam in the affected area shall be given fishing rights in the reservoir area of the irrigation or hydel projects.  The draft Rehabilitation and Resettlement scheme referred to in sub-section (2) shall be made known locally by wide publicity in the affected area and discussed in the concerned Gram Sabhas or				
to such extent as may be decided by the appropriate Government free of cost for community and social gatherings.  The affected Scheduled Tribes, other traditional forest dwellers and the Scheduled Castes having fishing rights in a river or pond or dam in the affected area shall be given fishing rights in the reservoir area of the irrigation or hydel projects.  The draft Rehabilitation and Resettlement scheme referred to in sub-section (2) shall be made known locally by wide publicity in the affected area and discussed in the concerned Gram Sabhas or				
decided by the appropriate Government free of cost for community and social gatherings.  The affected Scheduled Tribes, other traditional forest dwellers and the Scheduled Castes having fishing rights in a river or pond or dam in the affected area shall be given fishing rights in the reservoir area of the irrigation or hydel projects.  The draft Rehabilitation and Resettlement scheme referred to in sub-section (2) shall be made known locally by wide publicity in the affected area and discussed in the concerned Gram Sabhas or				
Government free of cost for community and social gatherings.  The affected Scheduled Tribes, other traditional forest dwellers and the Scheduled Castes having fishing rights in a river or pond or dam in the affected area shall be given fishing rights in the reservoir area of the irrigation or hydel projects.  The draft Rehabilitation and Resettlement scheme referred to in sub-section (2) shall be made known locally by wide publicity in the affected area and discussed in the concerned Gram Sabhas or				
community and social gatherings.  The affected Scheduled Tribes, other traditional forest dwellers and the Scheduled Castes having fishing rights in a river or pond or dam in the affected area shall be given fishing rights in the reservoir area of the irrigation or hydel projects.  The draft Rehabilitation and Resettlement scheme referred to in sub-section (2) shall be made known locally by wide publicity in the affected area and discussed in the concerned Gram Sabhas or				
gatherings.  The affected Scheduled Tribes, other traditional forest dwellers and the Scheduled Castes having fishing rights in a river or pond or dam in the affected area shall be given fishing rights in the reservoir area of the irrigation or hydel projects.  The draft Rehabilitation and Resettlement scheme referred to in sub-section (2) shall be made known locally by wide publicity in the affected area and discussed in the concerned Gram Sabhas or				
The affected Scheduled Tribes, other traditional forest dwellers and the Scheduled Castes having fishing rights in a river or pond or dam in the affected area shall be given fishing rights in the reservoir area of the irrigation or hydel projects.  The draft Rehabilitation and Resettlement scheme referred to in sub-section (2) shall be made known locally by wide publicity in the affected area and discussed in the concerned Gram Sabhas or				_
other traditional forest dwellers and the Scheduled Castes having fishing rights in a river or pond or dam in the affected area shall be given fishing rights in the reservoir area of the irrigation or hydel projects.  The draft Rehabilitation and Resettlement scheme referred to in sub-section (2) shall be made known locally by wide publicity in the affected area and discussed in the concerned Gram Sabhas or				gatherings.
other traditional forest dwellers and the Scheduled Castes having fishing rights in a river or pond or dam in the affected area shall be given fishing rights in the reservoir area of the irrigation or hydel projects.  The draft Rehabilitation and Resettlement scheme referred to in sub-section (2) shall be made known locally by wide publicity in the affected area and discussed in the concerned Gram Sabhas or				The affected Scheduled Tribes
and the Scheduled Castes having fishing rights in a river or pond or dam in the affected area shall be given fishing rights in the reservoir area of the irrigation or hydel projects.  The draft Rehabilitation and Resettlement scheme referred to in sub-section (2) shall be made known locally by wide publicity in the affected area and discussed in the concerned Gram Sabhas or				· ·
having fishing rights in a river or pond or dam in the affected area shall be given fishing rights in the reservoir area of the irrigation or hydel projects.  The draft Rehabilitation and Resettlement scheme referred to in sub-section (2) shall be made known locally by wide publicity in the affected area and discussed in the concerned Gram Sabhas or				
or pond or dam in the affected area shall be given fishing rights in the reservoir area of the irrigation or hydel projects.  The draft Rehabilitation and Resettlement scheme referred to in sub-section (2) shall be made known locally by wide publicity in the affected area and discussed in the concerned Gram Sabhas or				
area shall be given fishing rights in the reservoir area of the irrigation or hydel projects.  The draft Rehabilitation and Resettlement scheme referred to in sub-section (2) shall be made known locally by wide publicity in the affected area and discussed in the concerned Gram Sabhas or				
rights in the reservoir area of the irrigation or hydel projects.  The draft Rehabilitation and Resettlement scheme referred to in sub-section (2) shall be made known locally by wide publicity in the affected area and discussed in the concerned Gram Sabhas or				-
the irrigation or hydel projects.  The draft Rehabilitation and Resettlement scheme referred to in sub-section (2) shall be made known locally by wide publicity in the affected area and discussed in the concerned Gram Sabhas or				
The draft Rehabilitation and Resettlement scheme referred to in sub-section (2) shall be made known locally by wide publicity in the affected area and discussed in the concerned Gram Sabhas or				=
Resettlement scheme referred to in sub-section (2) shall be made known locally by wide publicity in the affected area and discussed in the concerned Gram Sabhas or			The draft Rehabilitation and	<i>y</i> -
sub-section (2) shall be made known locally by wide publicity in the affected area and discussed in the concerned Gram Sabhas or				
known locally by wide publicity in the affected area and discussed in the concerned Gram Sabhas or				
in the affected area and discussed in the concerned Gram Sabhas or			\ /	
Municipalities				
			Municipalities	

		prescribed, after giving adequate publicity about the date, time and venue for the public hearing at the affected area:	consultation with the Gram Sabha in Scheduled Areas shall be in accordance with the
		The Administrator shall, on completion of public hearing submit the draft Scheme for Rehabilitation and Resettlement along with a specific report on the claims and objections raised in the public	
		hearing to the Collector.  The Collector shall review the draft Scheme submitted by the Administrator with the Rehabilitation and Resettlement Committee at the Rehabilitation	
		project level constituted under section 45:  The Collector shall submit the draft Rehabilitation and Resettlement Scheme with his suggestions to the Commissioner Rehabilitation and Resettlement for approval of the	
		Approved Rehabilitation and Resettlement Scheme to be made public  Publication of declaration	
		and summary of Rehabilitation and Resettlement.	
5	Land to be marked out, measured and planned including marking of specific areas	The Collector shall thereupon cause the land to be marked out and measured, and a plan to be made of the same.	
6	Notice to persons interested and making of statements	The Collector to publish the public notice on his website and cause public notice to be given at convenient places, to stating that the Government intends to take possession of the land, and that claims to compensations and rehabilitation and resettlement for all interests in such land may be made to him	
		The collector may require a statement containing the name of every person possessing any interest in the land and nature of interest for	

		three years preceding the date of statement	
7	Enquiry and land acquisition award by Collector	the Collector shall proceed to enquire into the objections (if any) which any person interested has stated  The Collector shall make an award	
		within a period of twelve months from the date of publication of the declaration under section 19	
8	Determination of amount of compensation	Determination of market value of the land by the collector	In case of land being acquired from members of the Scheduled Castes or the Scheduled Tribes, at least one-third of the compensation amount due shall be paid to the affected families initially as first installment and the rest shall be paid after taking over of the possession of the land.
		The market value is multiplied by a factor as described in the first schedule of the Act  Determination of value of things	
		attached to land or building  Determination of value of things	
9	Rehabilitation and Resettlement Award for affected families	The Collector shall pass Rehabilitation and Resettlement Awards for each affected family in tenms of the entitlements provided in the Second Schedule	Castes and the Scheduled
			Where the community rights have been settled under the provisions of the Scheduled Tribes and Other Traditional Forest Dwellers (Recognition of Forest Rights) Act, 2006, the same shall be quantified in monetary amount and be paid to the individual concerned who has been displaced due to the acquisition of land in proportion with his share in such community rights.
		Provision of infrastructural amenities in resettlement area	All benefits, including the reservation benefits available to the Scheduled Tribes and the

Scheduled Castes in the
affected areas shall continue in
the resettlement area
Whenever the affected families
belonging to the Scheduled
Tribes who are residing in the
Scheduled Areas referred to in
the Fifth Schedule or the tribal
areas referred to in the Sixth
Schedule to the Constitution
are relocated outside those
areas, than, all the statutory
safeguards. Entitlements and
benefits being enjoyed by them
under this Act shall be extended
to the area to which they are
resettled regardless of whether
the resettlement area is a
Scheduled Area referred to in
the said Fifth Schedule or a
tribal area referred to in the
said Sixth Schedule or not.

# SALIENT FEATURES OF THE RIGHT TO FAIR COMPENSATION AND TRANSPARENCY IN LAND ACQUISITION, RESETTLEMENT AND REHABILITATION ACT, 2013 (RFCTLARRA, 2013)

### Scope of the RFCTLARRA, 2013: Both LA and R&R Provisions will apply when:

- 1. Government acquires land for its own use, hold and control
- 2. Government acquires land with the ultimate purpose to transfer it for the use of private companies for stated public purpose
- 3. Government acquires land for Public Private Partnership Projects

# Note I: Public purpose for 2. & 3. above, once stated, cannot be changed Note II:

- □ Land Acquisition under 2. can take place provided that the consent of 80% of the affected families is obtained.
- □ Land Acquisition under 3. can take place provided consent of 70 % of affected families is obtained.

## Only R&R provisions will apply when:

 Private companies purchase land for a project, and the same exceeds the area thresholds set by the State Governments for such purchase

### Salient Features of RFCTLARRA, 2013

#### **Definition of Public Purpose**

- 1. Land for strategic purposes relating to armed forces, national security or defense, police, safety of the people;
- 2. Land for infrastructure:(i)items listed in circular of Government of India, Department of Economic Affairs (Infrastructure Section) number 13/6/2009-INF dated the 27th March, 2012 excluding private hospitals, private educational institutions and private hotels (ii)projects involving agro-processing, supply of inputs to agriculture, warehousing, cold storage facilities, marketing infrastructure for agriculture and allied activities such dairy, fisheries, and meat processing as set up or owned by the appropriate(iii)project for industrial corridors or mining activities, national investment and manufacturing zones as designated in the national manufacturing Policy;(iv)project for water harvesting and water conservation structures, sanitation;(v)project for Government administered and government aided educational and research schemes or institutions;(vi)project for sports, health care, tourism, transportation, space programme, (vii) Any

infrastructure facility as may be notified in this regard by the Central Government and after tabling of such notification in Parliament;

- 3. Land for the project affected people
- 4. Land for planned development or improvement of village or urban sites or for residential purpose to weaker sections;
- 5. Land for persons residing in areas affected by natural calamities or displaced

## **Urgency Clause:**

## The Urgency Clause can only be invoked in the following cases:

- 1. National defense and security purposes
- 2. Resettlement & Rehabilitation needs in the event of natural calamities such as floods or earthquakes

In case there is doubled is placement of any individual they will receive an additional compensation of up to 75% of the compensation already provided for under the new law.

#### **Definition of 'Affected Families'**

#### Land Owners:

- **1.** Family or company whose land/other immovable properties have been acquired;
- 2. Those who are assigned land by the Governments under various schemes;
- 3. Right holders under the Forest Rights Act, 2006

#### • Livelihood Losers:

- 1. Over the last three years, a family whose livelihood is primarily dependent on the land being acquired, including agriculture labourers, tenants or sharecroppers
- 2. Over the last three years, families which are dependent on forests or waterbodies for their livelihoods when these are acquired; including forest gatherers, hunters, fisher folk and boatmen
- 3. Over the last three years, any family whose livelihood is dependent primarily on the land being acquired in the urban areas or any family who is residing on the land being acquired in the urban areas

## **Safeguarding Food Security**

- 1. Multi-crop irrigated land will not be acquired except as a demonstrably last resort measure, which in no case should lead to acquisition of more than such limits as have been set by the State Government under this law.
- 2. Wherever multi-crop irrigated land is acquired an equivalent area of cultivable wasteland shall be developed for agricultural purposes (or an amount equivalent to the value of the land acquired shall be deposited with the appropriate Government for investment in agriculture for enhancing food-security).
- 3. States are also required to set a limit on the area of agricultural land that can be acquired in any given district.

# 1. and 2. above shall not apply in the case of linear projects (such as railways, highways, major district roads, power lines, and irrigation canals)

### **Minimum Compensation for Land Acquisition**

A Comprehensive Compensation Package (First Schedule)

#### 1. Market value of the land:

- a) the minimum land value, if any, specified in the Indian Stamp Act, 1899 for the registration of sale deeds in the area, where the land is situated; or
- b) the average of the sale price for similar type of land situated in the immediate areas adjoining the land being acquired, ascertained from fifty per cent of the sale deeds registered during the preceding three years, where higher price has been paid; or whichever is higher: provided that the market value so calculated for rural areas shall be multiplied by a multiplier factor of up to 'two'.
- **2. Value of the assets attached to land:** Building/Trees/Wells/Crop etc as valued by relevant govt. authority;

## Total compensation = 1+2.,

- 3. Solatium: 100% of total compensation
- **4.** Where land is acquired for urbanisation, 20% of the developed land will be reserved and offered to land owning project affected families, in proportion to their land acquired and at a price equal to cost of acquisition and the cost of development.
  - In case the project affected family wishes to avail of this offer, an equivalent amount will be deducted from the land acquisition compensation package payable to it.

**5**. The Company for whom land is being acquired may offer shares limited to 25% of the Compensation amount.

In case the project affected family wishes to avail of this offer, an equivalent amount will be deducted from the land acquisition compensation package payable to it.

### **Minimum Compensation for Land**

### **Illustrative Sliding Scale:**

The multiplier factor will gradually rise from 1 to 2 as we move away from Urban locations into Rural areas

The Precise slabs will be left to respective St. Govts.

#### **Illustrative Sliding Scale**

(Precise Scale to be determined by each State Government)

Radial Distance from	Multiplier Factor		
Urban area (in Km)			
0 -10	1.00		
10-20	1.20		
20-30	1.40		
30-40	1.80		
40-50	2.00		

#### MINIMUM R&R ENTITLEMENTS

#### A Comprehensive R&R Package (Second Schedule)

- 1. Subsistence allowance at Rs. 3000 per month per family for 12 months;
- 2. The affected families shall be entitled to:
- (a) Where jobs are created through the project, mandatory employment for one member per affected family **or**
- (b) Rupees 5 lakhs per family; or
- (c) Rupees 2000 per month per family as annuity for 20 years, with appropriate index for inflation:
  - The option of availing (a) or (b) or (c) shall be that of the affected family
- 3. If a house is lost in rural areas, a constructed house shall be provided as per the Indira Awas Yojana specifications.
  - If a house is lost in urban areas, a constructed house shall be provided, which will be not less than 50sqmts in plinth area.
  - In either case the equivalent cost of the house may also be provided in lieu of the house as per the preference of the project affected family;

- 4. One acre of land to each family in the command area, if land is acquired for an irrigation project if possible BUT the same shall be in lieu of Compensation;
- 5. Rs 50,000 for transportation;
- 6. A one-time "Resettlement Allowance" of Rs 50,000;

#### **Special Provisions for SCs/STs**

In addition to the R&R package, SC/ST families will be entitled to the following additional benefits:

- 1. Land to be given to each family in every project even in the case of irrigation projects;
- 2. One time financial assistance of Rs. 50,000 per family;
- 3. Families settled outside the district shall be entitled to an additional 25% R&R benefits;
- 4. Payment of one third of the compensation amount at very outset;
- 5. Preference in relocation and resettlement in area in same compact block;
- 6. Free land for community and social gatherings;
- 7. In case of displacement, a Development Plan is to be prepared
- 8. Continuation of reservation and other Schedule V and Schedule VI area benefits from displaced area to resettlement area.

# **Enhanced role for Panchayati Raj Insitutions especially Gram sabhas**

SIA in consultation with PRIs:

The Social Impact Assessment (SIA) has to be carried out in consultation with the representatives of the Panchayati Raj Institutions (PRI)

### **SIA Reports To Be Shared:**

Reports prepared under the Social Impact Assessment are to be shared with these individuals in their local language along with a summary.

#### **Representation in Expert Group:**

The Expert Group has to have two members belonging to the Panchayati Raj Institutions. This is a powerful body that has the power to reject a project. Hearings in All Gram Sabhas: In case where an affected area involves more than one Gram Panchayat or Municipality, public hearings shall be conducted in every Gram Sabha where more than twenty five per cent of land belonging to that Gram Sabha is being acquired. Consent of Gram Sabha: The Consent of Gram Sabha is mandatory for acquisitions in Scheduled Areas under the Fifth Schedule referred to in the Constitution Representation of Panchayat Chairpersons on R&R Committee at

Project Level: The Rehabilitation and Resettlement Committee at Project Level has to have the Chairpersons of the Panchayats located in the affected area or their nominees as representatives. Panchayat Ghars have to be provided as per the list of Infrastructural amenities given in the Third Schedule.

### **Special Provisions for Farmers:**

Acquisition only if necessary: The Collector has to make sure that no other unutilised lands are available before he moves to acquire farm land. Enhanced Compensation: All farmers in rural areas will get up to 4 times the highest sales prices in a given area. Strict Restrictions on Multi-Crop Acquisition: The acquisition of agricultural land and multi-crop land has to be carried out as a last resort. Consent: shall be prior-consent required from 70 per cent of land losers and those working on government assigned lands only in the case of Public-Private Partnership projects and 80 per cent in the case of private companies. This consent also includes consent to the amount of compensation that shall be paid. Return of Unutilized land: Land not used can now be returned to the original owners if the State so decides. Share in Sale of Acquired Land Increased: The share that has to be distributed amongst farmers in the increased land value (when the acquired land is sold off to another party) has been set at 40%.Income Tax Exemption: All amounts accruing under this act have been exempted from Income tax and from Stamp duty.

# **Special Safeguards for Farmers:**

#### Damage to crops to be included in price:

The final award has to include damage to any standing crops which might have been harmed due to the process of acquisition (including the preliminary inspection).

Share in Developed Land: In case their land is acquired for urbanization purposes twenty per cent of the developed land will be reserved and offered to these farmers in proportion to the area of their land acquired and at a price equal to the cost of acquisition and the cost of development.

Fishing Rights: In the case of irrigation or hydel projects, affected families may be allowed fishing rights in the reservoirs, in such manner as may be prescribed by the appropriate Government.

#### **Reduced Role for Collector**

There has been a significant reduction of the powers that the Collector enjoyed under the 1894 Act: Under the 1894 Act, the Collector had complete authority to decide what activity constituted 'public purpose'. Under the new law he has been completely stripped of this function. Public purpose must fall strictly within the

parameters prescribed under this law. The Collector cannot add or subtract to the list given. Under the 1894 Act, the Collector could decide what quantum of compensation could be paid to those displaced. Under the new law, there is a formula that does not require the Collector to exercise any discretion. All he has to do is make sure that the rate is calculated as directed. Under the 1894 Act; the Collector could decide when to take possession. He could dispossess any family by giving a moment's notice. Now possession can only be taken once all the requirements under the law relating to the payment of compensation, rehabilitation and resettlement have been discharged. Under the 1894 Act, the Collector had sweeping powers to invoke the urgency clause. What constituted an urgent situation was entirely af unction of the Collector's interpretation. This loop hole has been plugged conclusively by limiting urgency to only two cases-natural disasters and national defence. The Collector can no longer acquire land citing 'urgent' reasons.

## **Benefits for Tenants and Sharecroppers:**

The Law also covers all **Tenants** who may not own any land but are engaged in any form of tenancy or holding a usufructury right and;

**Share-croppers Artisans** who have been working in the affected area for three years prior to the acquisition and whose primary source of livelihood stands affected by the acquisition of land. They will receive not just the Rehabilitation and Resettlement Benefits but also a share in the compensation to be provided.

## **Infrastructural Amenities under R&R (Third Schedule)**

### 25 infrastructural amenities to be provided in the Resettlement area, including:

- Schools and playgrounds;
- Health Centres:
- Roads and electric connections;
- Assured sources of safe drinking water for each family as per Govt. norms;
- Panchayat Ghars as appropriate;
- Anganwadi"s providing child and mother supplemental nutritional services as per Govt. norms;
- Places of worship and burial and/or cremation ground depending on the caste-communities at the site and their practices;
- Village level Post Offices, as appropriate, with facilities for opening saving accounts;
- Fair price shops and seed-cum-fertilizer storage facilities if needed

# **Retrospective Effect Clause**

## **Retrospective operation:**

- Where no award under Section 11 of the 1894 Act has been made, the new law will apply with regard to compensation;
- Where an award has been made but the affected individuals have not accepted compensation or have not yet given up possession, and the proceedings have been pending for 5years or more, provisions of the new law will apply.
- Where a majority of individuals in an affected area have not received compensation then the new law will apply.

### **Compliance with other Laws**

## The Provisions of the New Law shall be fully compliant with other laws such as:

- The Panchayats (Extension to the Scheduled Areas) Act, 1996;
- The Scheduled Tribes and Other Traditional Forest Dwellers (Recognition of Forest Rights) Act, 2006;
- Land Transfer Regulations in Schedule V Areas. *In fact, while the above legislations provide for 'consultation' with Gram Sabhas, the new law goes one step ahead and provides for 'consent'.*

## Safeguards against indiscriminate acquisition

**Social Impact Assessment** made mandatory except for Irrigation Projects. To be concluded in 6 months;

- Draft Notification to include:
  - Summary of SIA
  - o Particulars of Administrator for R&R who prepares R&R scheme
- **Draft Declaration** to include:
  - Summary of R&R package
- **No Change of Purpose:** No change from the purposes specified in the Land Use Plan submitted at the time of land acquisition will be allowed.
- **Change of Ownership:** No change of ownership without specific permission of Appropriate Government is allowed;
- Land not Used: Land that is not used within 5 years in accordance with the purposes for which it was acquired at the time of acquisition, shall be transferred to the State Government"s Land Bank OR to the original land owner.

• **Sharing appreciated value:** Upon every transfer of land without development, 40% of the appreciated land value shall be mandatorily shared with the original owner whose land has been acquired

## **Transparency Provisions**

## **Social Impact Assessment**

- Gram Sabha to be consulted
- Summary of SIA notified along with Draft Notification
- SIA document made available for public scrutiny

#### **R&R Scheme**

- Summary notified along with Draft declaration
- Made available for public scrutiny
- Individual Awards passed
- Public Disclosure
  - All documents mandatorily to be made available in the public domain and on the website

#### **Penalties:**

# Stringent and Comprehensive Penalties Regime for Companies and Government:

- Punishment for false information, mala fide action, etc.
- Penalty for contravention of provisions of Act.

#### Awards:

### **Collector passes 2 types of Awards:**

#### 1. Award for Land Acquisition

 Award made in respect of every affected family whose land is being acquired (this will include landless tenants as well) and containing details of LA compensation as listed in the First Schedule;

#### 2. Award for R&R

Award made in respect of every affected family, regardless of whether they
may be losing land or not, containing details of R&R entitlements as listed in
the Second Schedule.

#### **Timelines:**

1. Compensation will be given within a period of **three months** from the date of the award;

- 2. Monetary R&R entitlements will be provided within a period of **six months** from the date of the award;
- 3. Infrastructure R&R entitlements will be provided within a period of **eighteen months** from the date of the award;
- 4. No involuntary displacement will take place without completion of R&R;
- 5. In irrigation or hydel projects, R&R shall be completed **six months** prior to submergence

#### Impact of the new law on Existing Legislations related to Land Acquisition

- 1. There are 13 Acts of the Central Government in force that allow for land acquisition. These are listed in the Fourth Schedule of the Act (and include legislations relating to National Defence, National Highways, Railways etc). The new law does not apply to the activities covered under these Acts.
- 2. However, within one year, the provisions of the new Law which relate to compensation, rehabilitation and resettlement will be applied to the 13 Acts by a notification of the Central Government.

### Flexibility given to States:

- 1. The sliding scale on the basis of which compensation is to be calculated (2-4 times market value) has been left to the discretion of the State Governments
- 2. Thresholds for multi-crop irrigated lands
- 3. Thresholds at which R&R provisions apply to private purchases
- 4. States are encouraged to adopt the option of "lease" instead of acquisition.
- 5. States are also empowered by this law to provide for benefits and safeguards that go over and above the provisions of this law.

#### **SALIENT FEATURES OF THE ELECTRICITY ACT, 2003**

**Objective:** An Act to consolidate the laws relating to generation, transmission, distribution, trading and use of electricity and generally for taking measures conducive to development of electricity industry, promoting competition therein, protecting interest of consumers and supply of electricity to all areas, rationalization of electricity tariff, ensuring transparent policies regarding subsidies, promotion of efficient and environmentally benign policies, constitution of Central Electricity Authority, Regulatory Commissions and establishment of Appellate Tribunal and for matters connected therewith or incidental thereto

**PART-I:** This part deals with the jurisdiction of the law and important definitions

**PART-II:** This part deals about National Policy and Plan to be prepared by Central Govt. in consultation with state Govt. National Policy and National Electricity plan needs to be published in Gazette / News paper once in 5 years.

**PART-III:** This part deals about generation of electricity

- 1. Generating company and requirement for setting up of generating station
- 2. Hydro-electric generation
- 3. Captive generation
- 4. Duties of generating companies
- 5. Directions to generating companies

**PART-IV:** This part deals licensing for transmission of electricity, distribution and undertaking trading in electricity.

- 1. Authorised persons to transmit, supply, etc. electricity
- 2. Power to exempt
- 3. Grant of license
- 4. Procedure for grant of license
- 5. Conditions of license
- 6. Licensee not to do certain things
- 7. Amendment If license
- 8. Revocation of license

- 9. Sale of utilities of licensees
- 10. Vesting of utility in purchaser
- 11. Provisions where no purchase takes place
- 12. Directions to licensees
- 13. Suspension of distribution license and sale of utility

**PART V:** This part deals transmission of electricity including inter-state, regional and inter-regional transmission system.

- 1. Inter-State, regional and inter-regional transmission
- 2. National Load Despatch Centre
- 3. Constitution of Regional Load Despatch Centre
- 4. Functions of Regional Load Despatch Centre
- 5. Compliance of directions
- 6. Intra-State transmission
- 7. Transmission within a State
- 8. Constitution of State Load Despatch Centres
- 9. Functions of State Load Despatch Centres
- 10. Compliance of directions
- 11. Grid Standards
- 12. Intervening transmission facilities
- 13. Charges for intervening transmission facilities
- 14. Directions by Appropriate Government
- 15. Central Transmission Utility and functions
- 16. State Transmission Utility and functions
- 17. Duties of transmission licensees
- 18. Other business of transmission licensee

PART-VI: This deals with provisions of distribution of electricity with respect to distribution licensee

- 1. Duties of distribution licensee and open access
- 2. Duty to supply on request

- 3. Exceptions from duty to supply electricity
- 4. Power to recover charges
- 5. Power to recover expenditure
- 6. Power to require security
- 7. Additional terms of supply
- 8. Agreements with respect to supply or purchase of electricity
- 9. The Electricity Supply Code
- 10. Other businesses of distribution licensees
- 11. Provisions with respect to electricity trader
- 12. Control of transmission and use of electricity
- 13. Use, etc. of meters
- 14. Disconnection of supply in default of payment
- 15. Standards of performance of licensee
- 16. Different standards of performance by licensee
- 17. Information with respect to levels of performance
- 18. Market domination

**PART-VII:** This chapter deals about terms and conditions for the determination of tariff.

- 1. Tariff regulations
- 2. Determination of tariff
- 3. Determination of tariff by bidding process
- 4. Procedure for tariff order
- 5. Provision of subsidy by State Government
- 6. Development of market

**PART-VIII:** This part deals work of licensees includes provision as to opening up of streets, railways etc., overhead lines, notice to telegraph authority.

- 1. Provision as to opening up of streets, railways, etc
- 2. Overhead lines
- 3. Notice to telegraph authority

PART-IX: This part deals about constitution and functions of Central Electricity Authority

**PART-X:** This part deals about Regulatory Commissions and its constitution, power and functions of central commission

PART-XI: This part deals about appellate tribunal for electricity

**PART XII:** This part deals about investigation, enforcement of assessment for electricity consumed by consumer by State Govt. or board or licensee.

**PART XIII:** This part deals about reorganization of Electricity Board

**PART XIV:** This part deals mainly about offences and penalties for misusing/theft of electricity.

**PART XV:** This part deals constitution of special courts for the purpose of providing speedy trial of offences referred to in sections 135 to 139

**PART XVI:** This part deals mainly resolution of dispute by arbitration under this Act.

**PART XVII:** This part deals mainly protection of railways, highways, airports and canals, docks, wharfs and piers, protection of telegraphic, telephonic and electric signalling lines, amendment of sections 40 and 41 of Act 1 of 1894

**PART XVIII:** This part mainly deals miscellaneous matter includes following:

- 1. Coordination Forum
- 2. Exemption of electric lines or electrical plants from attachment in certain cases
- 3. Protection of action taken in good faith
- 4. Members, officers, etc., of Appellate Tribunal, Appropriate Commission to be public servants
- 5. Recovery of penalty payable under this Act
- 6. Services of notices, orders or documents

- 7. Transitional provisions
- 8. Inconsistency in laws
- 9. Act to have overriding effect
- 10. Provisions of this Act to be in addition to and not in derogation of other laws
- 11. Power of Central Government to make rules
- 12. Powers of Authority to make regulations
- 13. Powers of Central Commission to make regulations
- 14. Rules and regulations to be laid before Parliament
- 15. Powers of State Governments to make rules
- 16. Powers of State Commissions to make regulations
- 17. Rules and regulations to be laid before State Legislature
- 18. Power to remove difficulties
- 19. Provisions of Act not to apply in certain cases
- 20. Repeal and saving

The Electricity Act, 2003 does not explicitly deal with environmental/social implications of activities related to power transmission/distribution project other than, section 68 (5 & 6) and or Section 67 of the Electricity Act 2003 which provides the basis for compensation to be paid for any damages.

However, the applicable legal provisions under Section 68 of EA, 2003

- i) Prior approval of the Govt. of Nagaland (GoN) u/s 68(1) of EA, 2003 is a mandatory requirement to undertake any new transmission project (66kV & upward)
- ii) For distribution project, Sec-68(1) shall apply to 33kV and downward system under Section 164 EA Act, 2003

# TREE / CROP/ TOWER FOOTING COMPENSATION PROCESS (OTHER THAN FOREST LAND COMPENSATION)

As per the provisions of Electricity Act, 2003 and Indian Telegraph Act1885, land for tower and right of way is not acquired and agricultural activities are allowed to continue. However, the acts also stipulate that licensee shall pay full compensation to all interested for any damages sustained during the execution of said work. Accordingly, DPN pays compensation to land owners towards damages if any during implementation of transmission project as well as during operation and maintenance phase.

DPN follows the principle of avoidance, minimization and mitigation in the construction of line in agricultural field having crop due to inherent flexibility in phasing the construction activity and tries to defer construction in cropped area to facilitate crop harvesting. However, if it is unavoidable and is likely to affect project schedule, compensation is given at market rate for standing crops. All efforts are also taken to minimize the crop damage to the extent possible in such cases.

As regards trees coming in the Right of Way (RoW) following procedure is adopted for enumeration: All the trees which are coming within the clearance belt of ROW on either side of the center line are identified and marked/numbered from one AP (Affected Person) to the other and documented. Type, Girth (Measured 1 m. above ground level), approximate height o the tree is also noted for each tree. Trees belonging to Govt., Forest, Highways and other local bodies may be separately noted down or timely follow up with the concerned authorities for inspection and removal. Fruit Bearing trees and other hybrid trees which are not of tall growing nature are not marked for cutting since these trees can be crossed using standard tower extensions if required.

DPN also pay compensation to affected land owners for utilization of their land for tower footing. To arrive compensation rate mechanism of negotiated settlement is followed. The association of local authorities like Dy. Commissioner/Addl. Dy. Commissioner (Revenue) of concerned district and concerned Circle officers is also ensured during such negotiation. The circle value for the land price fixation as per the Department of Registration for different categories of land for the villages along the transmission line corridor will be obtained from the district registrars. This guidance value will be referred to by the negotiation committee. Once the negotiated rate is finalised & consent is received from land owners, the same is approved by Dy. Commissioner of concerned district for payment of compensation to land owners by DPN. All efforts are made to release such payment before construction activities.

A notice under Electricity Act, 2003/ Indian Telegraph Act, 1885 is served to the landowners informing that the proposed transmission line is being routed through the property of the individual concerned. The notice shall contain the particulars of the land, ownership details and the details of the trees/crops/land inevitability likely to be damaged during the course of the construction of the

proposed transmission line and acknowledgement received from land owners. A copy of said notice is further issued to the Revenue Officer/SDM, who has been authorized by the Government of Nagaland for the purpose of assessment/valuation and disbursement of compensation to the affected parties.

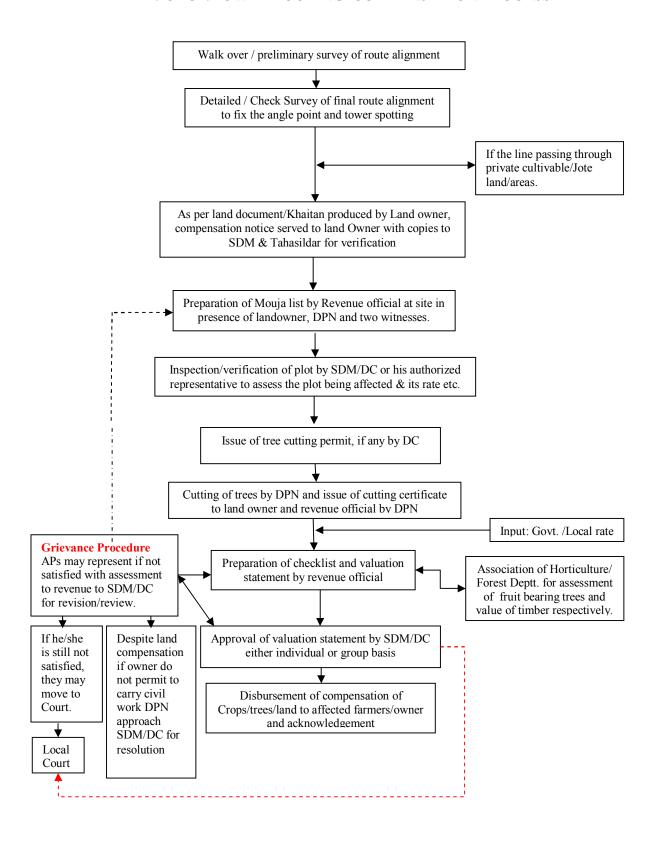
The revenue officer shall further issue a notice of intimation to the concerned land owner and inspect the site to verify the documents related to the proof of ownership and a detailed Mouja list is prepared for the identified trees/ crops/ land for tower footing inevitability damaged during the course of the construction. For assessing the true value of timber yielding trees help of forest officials is taken and for fruit bearing trees help of Horticulture department is taken.

The Mouja list shall contain the land owner details including extent land area utilization for tower footing, type of tree/crop, its present age, variety, yielding pattern etc. and the same is prepared at site in the presence of the land owner. These Mouja lists are further compiled and a random verification is conducted by the concerned DC or his authorized representative in order to ascertain the assessment carried out by the revenue office is genuine and correct. After this process the District Collector/ a tree cutting permit to DPN to enable removal / damage to the standing tree/crop identified in the line corridor. Similarly on the basis of enqiry reort received from concerned Tehsildar, SDM issue land valuation certificate to DPN for payment of compensaton to land owner.

Once the tree/crop is removed / damaged, DPN shall issue a tree cutting/crop damaged notice to the land owner with a copy to the Revenue Officer to process the compensation payment. Based on the above the compensation payment is generated. The detailed Valuation statement thus generated using this programme is verified at various levels and approval of payment of compensation is accorded by the concerned District Collectors.

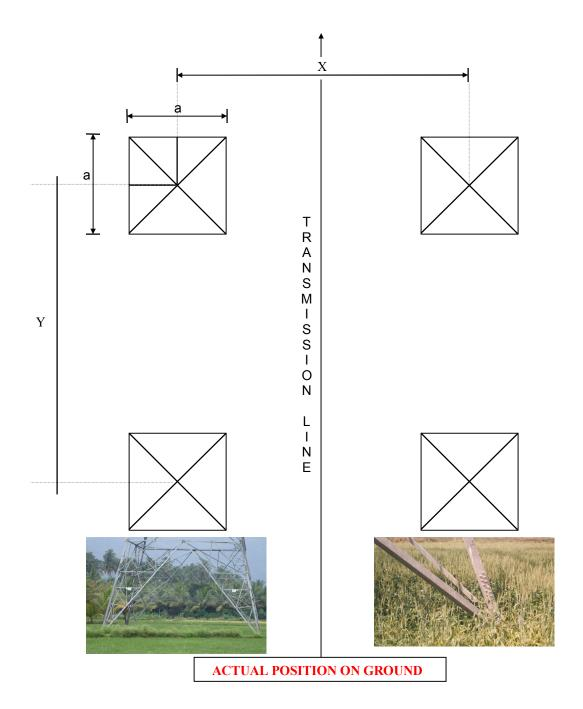
On approval of compensation, the revenue officer shall further intimate the amount payable to the different landowners and DPN arranges the payment by way of Demand Draft to the affected parties. The payment is further disbursed at the local village office after due verification of the documents in presence of other witnesses.

#### TREE / CROP/TOWER FOOTING COMPENSATION PROCESS



# Annexure-6 a

## TYPICAL PLAN OF TRANSMISSION LINE TOWER FOOTINGS



## **INDICATIVE MEASURES**

X & Y = 5-10 METERS

a = 200-300 mm

## **HEALTH AND SAFETY CHECKLIST**

# Safety Related Check List during Construction of Transmission Lines/Distribution Lines

Region: Date of Safety Au	Jdit:
Name of Transmission/Distribution Line:	
Loc. No:	
Name of Contractor:	
Contractor License / Registration No.:	Validity
Name of Sub Contractor :	
Sub-Contractor License / Registration No	Validity

#### I. DURING TOWER FOUNDATION:

SN	Description of Activity	Feed back	Remarks		
i) <b>E</b>	Excavation:				
1.	Dumping of Excavated soil. (Minimum 1.5 Mts. or half the depth of the pit which ever is more)	Yes / No.			
2.	Whether angle of repose of soil as per design in the foundation is maintained or not.	Yes / No.			
3.	De watering arrangement is available ( If necessary)	Yes / No.			
4.	Working area has been protected properly to avoid against fall of passerby or animal in the excavated pit.	Yes / No.			
5	Shoring & Shuttering to protect the loose rock / soil against fall exists.	Yes / No.			
6	Arrangement of illumination at construction site is available. (if required )	Yes / No.			
7	Check proper/adequate arrangement is made for extension of electric supply. (Proper size of cable, Use of fuse, No loose connection for De-watering Pumps/ Illumination / Electric compressors etc. if applicable).	Yes / No.			
8	Check for damage / Uneven settlement of foundation.	Yes / No.			
9	Ensure Life saver arrangements have been made during construction of well foundation in river bed. (Where necessary)	Yes / No.			
10	Check that the adequate arrangement is made for the storage of blasting material at safe place. (if required)	Yes / No.			
11	Check that the blasting materials is handled with due care at site. ( If required )	Yes / No.			
12	Check that during blasting operation, Labour / Workmen / Passerby are at safe places and arrangement is made to inform public by caution markings (Red Flag) / Public Notices.	Yes / No.			

SN	Description of Activity	Feed back	Remarks
13	Check that the Blaster is holding the proper license issued by	Yes / No.	
	the appropriate authority. as per the Indian Explosive Act.	Yes / No.	
14	Check that the length of the fuse wire used during blasting operation is adequate.	Yes / No.	
15	Ensure Laying of temporary cable used for operation of		
13	Machines used during construction should not cause any danger for electrocution of workmen.	Yes / No.	
16	Check that PPEs i.e. Safety helmets, Safety Shoes, is used by		
	blaster and their gang members during blasting.	Yes / No.	
17	Ensure that Shuttering and timbering has been made as	Yes / No.	
	detailed in I:S: 3764.	100 / 1101	
18	Ensure that before undertaking excavation, the soil has been tested and in case of availability of any explosive / dangerous gas, necessary arrangement must be made to remove / dilute such gases.	Yes / No.	
19	The positions of underground installations such as sewers, water pipes and electrical cables have been verified and in case of their existence, they must be isolated.	Yes / No.	
20	Arrangement shall be made to prevent external vibrations due to rail / road traffic (If required).	Yes / No.	
21	Safety is ensured during the construction of Tr. Lines for buildings, structures etc. which are coming in the vicinity of the excavated area from collapse. (If required)	Yes / No.	
22	Check that sufficient strong ladder of suitable length is available for ingress / outgress of persons in the pit	Yes / No.	
23	Lone worker should not be allowed to work in the excavated area beyond shoulder level.	Yes / No.	
24	Check for any possibility of seepage of water from nearby pond / river should be estimated and taken care of.	Yes / No.	
25	After excavation the work has been completed speedily and back filling done at the earliest.	Yes / No.	
ii) C	asting of Foundation / Concreting :		
1	Check construction materials are stacked at safe place and also does not cause any danger. (Away from pit by 1.5 Mtrs.  Or half the depth of pit, which ever is more.)	Yes / No.	
2	Check arrangement of illumination at Construction Site. (If required).	Yes / No.	
3	Ensure life saver arrangements have been made during construction of Well foundation in River Bed.	Yes / No.	
4	Check that the Concreting Mixer machine is placed at a safe place. (Not very near to pit.)	Yes / No.	
5	Check proper / adequate arrangement is made for extension of electric supply. (Proper size of cable, Use of fuse, No loose connection for De watering Pumps / Illumination / Electric compressors etc. if applicable).	Yes / No.	
6	Check that laying of temporary cables used during construction activities should not cause any danger for electrocution to workmen.	Yes / No.	
7	Inspection of excavations shall be made by a Competent Person every day. In case, possible cave in or slide is apparent, all working in the excavation shall be seized until the necessary precautions have been taken to safeguard the possible cave in or slide.	Yes / No.	

SN	Description of Activity	Feed back	Remarks
8	Jacks and vertical supports shall be positioned in such a manner that the vertical loads are distributed equally and do not exceed the capacity of the jacks and the jacks are placed away from pit edge etc.	Yes / No.	
9	Proper Jacking arrangement is made to take the entire load of template.	Yes / No.	
10	In case of long template in stub setting, more jacks have been provided and check that the Jacks are placed on levelled and hard surface to avoid the unbalancing and fallen.	Yes / No.	
11	Wire mesh rolls shall be secured in order to prevent dangerous recoiling action.	Yes / No.	
12	Lone worker should not be allowed to work in the excavated area.	Yes / No.	
13	Check that sufficient strong ladder of suitable length is available for ingress / outgress of persons in the pit	Yes / No.	

## II. TOWER ERECTION:

SN	Description of Activity	Feed back	Remarks
1	Check proper communication facility is available at site during	Yes / No.	
	Tower erection. (If required)		
2.	Check damages or uneven settlement of foundation.	Yes / No.	
3.	Ensure the derrick used before tower erection has been	Yes / No.	
	checked for adequate strength/ size. Ensure for copy of test		
	certificate for all the lifting machines and tackles.		
4.	Ensure that the pulleys used before tower erection has been	Yes / No.	
	checked for adequate strength / proper size (diameter). Also in		
	case of open type pulleys proper locking arrangements like		
	providing of Safety Pin is made. Ensure for copy of test		
	certificate for all the lifting machines and tackles.		
5.	Ensure that the ropes used before tower erection has been	Yes / No.	
	checked for adequate strength / physical condition (Free from		
	break of strands and knots etc.		
6.	Check that the lifting tools and tackles i.e. Winch Machine,	Yes / No.	
	Chain Pulley Block, Trifor, D - Shackle etc. are in healthy		
	condition and has been tested periodically. (Attach copy of		
	test certificate).		
7.	Ensure that permission has been obtained from Aviation	Yes / No.	
_	Authority for erection of special towers. (Where necessary).		
8.	Ensure that permission has been obtained form Aviation	Yes / No.	
	Authority for erection of towers which comes in the vicinity of		
_	flying zone. (Where necessary)		
9.	Check that the safety measures has been taken before	Yes / No.	
	undertaking for the Road / Rail / River Xing jobs involving like		
	wise stretches.		
10.	For rail or road crossing check whether written working plan is	Yes / No.	
	available at site with specific reference to safety e.g. local		
	earthing, skilled & experience manpower, proper T&P,		
	strength and height of scaffolding to maintain the required		
11	clearance etc.	)/ / NI	
11.	Ensure that all the members and proper size of Nuts and Bolts	Yes / No.	
	of lower section are fitted properly before erection of the		
	upper section of tower is taken up.		

SN	Description of Activity	Feed back	Remarks
12.	Check that the anti climbing devices are provided in the tower	Yes / No.	
	after erection job.		
13.	Check that the danger plates have been provided.	Yes / No.	
14.	Check that only erection team members are allowed to stand	Yes / No.	
	near the tower while erection is in process and should wear		
	the safety helmet / Safety Shoes.		
15.	Working area of the tower has been demarcated during	Yes / No.	
	erection.		
16	Check that proper guying arrangement has been made. And	Yes / No.	
	also to see that proper size of the crow bars has been used		
	which has been fixed at hard surface in case of sandy soil or		
	loose soil.		
17	Check that proper arrangement is made while lifting the tower	Yes / No.	
	members and fixing them at height i.e. Proper size and		
	strength of the hook used for lifting the tower members.		
18	Check sufficient numbers of guys are made while lifting the	Yes / No.	
	assembled cross arm and also avoiding use of single sheeve		
	pulleys while lifting the assembled cross arm / heavy load.		

## III. CONDUCTOR STRINGING:

SN	Description of Activity	Feed back	Remarks
1.	All drivers and plant operators are holding the valid driving	Yes / No.	
	license.		
2.	Check that the permit has been obtained from the Competent	Yes / No.	
	Authority for stringing of conductor while crossing through		
	Road / Rail / River / Venerable areas etc. ( Where necessary )		
3.	Check that required painting has been made on tower falling	Yes / No.	
	in the vicinity of aviation zones. (Where necessary.)		
4.	Check that all safety measures have been taken during	Yes / No.	
	stringing of conductor crossing the EHV / HV / LT lines		
	(Earthing of existing lines etc.)		
5.	Ensure that proper size of Nuts and Bolts is rigidly tightened	Yes / No.	
	and punching / tacking / tack welding is done in towers before		
	undertaking stringing job.		
6.	Ensure that proper scaffolding arrangements made during	Yes / No.	
	stringing of conductor( While Road Xing / Power Line Xing etc.		
7.	Ensure that all members are fitted in tower before undertaking	Yes / No.	
	conductor stringing work.		
8.	Check that the back filling of the foundation has been done as		
	per specification.	Yes / No.	
9.	Ensure that the discharge rod is electrically tested before use.	Yes / No.	
10.	Stringing Machine / Tension pullor Machine are properly	Yes / No.	
	earthed.		
11.	Check the brake arrangement of the TSE Machines is working.	Yes / No.	
12.	Ensure that the pulleys used before conductor stringing has	Yes / No.	
	been checked for adequate strength / proper size (diameter),		
	also in case of open type pulleys proper locking arrangements		
	like providing of Safety Pin is made Ensure for copy of test		
12	certificate for all the lifting machines and tackles.	)/ / NI	
13.	Ensure the ropes used before conductor stringing has been	Yes / No.	
	checked for adequate strength / physical condition (Free from		
	break of strands and knots etc.		

SN	Description of Activity	Feed back	Remarks
14.	Check that the lifting tools and tackles i.e. Winch Machine, Chain Pulley Block, Trifor, D - Shackle etc. are in healthy condition and has been tested periodically. (Attach copy of test certificate).	Yes / No.	
15.	Check for the brake arrangement of the Drum reel of conductor during laying / paying out of conductor.	Yes / No.	
16.	Check that proper communication facility is available at site during of stringing of conductor ( If required )	Yes / No.	
17.	Whether the tower has been permanently earthed.	Yes / No.	
18.	Check that Sag Board is provided at two locations.	Yes / No.	
19.	Check that the Sag Board arrangement is made by the experienced / trained persons.	Yes / No.	
20.	Check approved Sag tension chart is available and followed at site.	Yes / No.	
21.	While clamping of conductor / EW to be done, check for earthing.	Yes / No.	
22.	Ensure sending signal to puller to stop when last layer of conductor / EW being pulled.	Yes / No.	
23.	Check tension applied on the dynamo meter dial and check values with approved data.	Yes / No.	
24.	Before stringing starts check that the villagers do not come underneath the job of the concerned section.	Yes / No.	
25.	Only nylon or polypropylene ropes should be used during conductor stringing in vicinity of live overhead lines.	Yes / No.	
26.	Ensure that PTW has been taken from the concerned authority.	Yes / No.	
27.	Ensure that Winch, Pulleys etc. are properly earthed.	Yes / No.	
28.	For LT lines, whether special persons are posted at each point of isolation till return of permit (PTW).	Yes / No.	
29.	Whether the network of LT lines has been thoroughly checked and precautions taken Against inadvertent charging.	Yes / No.	
30.	Check that proper arrangement is made / available for development and use of a Portable Earthing and Short – Circuiting Devices which can be engaged and disengaged to and from the LT lines, keeping away from the LT lines, until all operations on the same are completed and all men and materials are removed from LT lines.	Yes / No.	
31.	Check the provision and proper positioning for the guying and back staying (Where necessary).	Yes / No.	
32.	Check demarcation of feeder is done for D/c Line.	Yes / No.	
33.	Ensure that all the insulator strings are thoroughly checked for availability and proper fixing of cotter / split pins before hoisting the same.	Yes / No.	

# General Points common for all activities during Excavation, Casting of Foundation

# I. ERECTION OF TOWER AND STRINGING OF CONDUCTOR:

SN	Description of Activity	Feed back	Remarks
1.	Check whether the contractor had procured required quantity	Yes / No.	
	of PPEs considering maximum numbers of erection gangs		
	deployed at one time.		
2.	Supervisors/ Workmen have been provided with required	Yes / No.	
	healthy PPEs, like Safety helmet / Safety Belts / Safety Shoes /		
	Gum Boot etc. as applicable.		
3.	Availability of First Aid Box with required medicines at site.	Yes / No.	
4.	Instruction register is available at site.	Yes / No.	
5.	Ensure that Supervisor / Gang Leader always issues instruction	Yes / No.	
	to the Workmen before start of work.		
6.	Ensure that supervisory staff from Power Grid is available at		
	site during construction.	Yes / No.	
7.	All driver and plant operators are holding valid driving license.	Yes / No.	
8.	Check the vehicle for rescue is available at site.	Yes / No.	
9.	Ensure engaged labour are aware of the job.	Yes / No.	
10.	Check that the unskilled labourers are not engaged in skilled	Yes / No.	
	job.		
11.	Ensure that supervisor / workmen engaged in the field are	Yes / No.	
	aware of First Aid Techniques ( Such as in case of Electric		
	Shock, Fall from the height, Snake bite and the person rescued		
	from buried under the debris etc.		
12.	Check for nearby Hospital / Doctor in case of emergencies	Yes / No.	
	arises.		
13.	While transporting heavy consignment of conductor / EW	Yes / No.	
	drums from central store to site by the use of Cranes, Truck,		
	and Tractor. The safety aspect for construction and failure of		
	brake system of moving machinery is to be checked.		
14.	At least one dry powder type of portable fire extinguisher shall	Yes / No.	
	be provided especially where explosive or blasting agents are		
	used for excavation.		
15.	Check the competence (Qualification / Experience) of	Yes / No.	
	supervisor / gang leader of contractor.		

**REMARKS IF ANY:** 

Signature	Signature	Signature
Name : Designation : Representative of Contractor	Name : Designation: DPN Representative from Site.	Name : Designation: DPN from Representative Circle Office

# **Safety Related Check List during Construction of Substation**

Region:	Date of Safety Audit:	
Name of Sub Stn. / Switching	g Stn.:	
Name of Contractor:		
Contractor License / Registra	ation No.:	Validity
Name of Sub Contractor :		
Sub-Contractor License / Re	gistration No.:	Validity

## I. SUB STATION CIVIL WORKS:

SN	Description of Activity	Feed back	Remarks
i): Sa	fety during Excavation :		
1.	Check Sub station area has been protected by constructing	Yes / No.	
	boundary wall all around the sub station to avoid entry of		
	passerby / unauthorized person or animal in the sub station.		
2.	De watering arrangement is available ( If necessary )	Yes / No.	
3.	Check proper / adequate arrangement is made for extension of	Yes / No.	
	electric supply. (Proper size of cable, Use of fuse, No loose		
	connection and no naked wire connection to Pumps /		
	Illumination / Electric compressors etc. if applicable).		
4.	Check arrangement of illumination at construction site is	Yes / No.	
	available.		
5.	Check dumping of Excavated soil (Minimum 1.5 Mts. Or half the	Yes / No.	
_	depth of the pit which ever is more from the edge of the pit.)		
6.	Check Shoring & Shuttering to protect the loose rock / soil	Yes / No.	
	against fall. (if required).	., ,,,	
7.	Check lone worker is not be allowed to work in the excavated	Yes / No.	
_	area.	V /N	
8.	Ensure Laying of temporary cables used for operation of	Yes / No.	
	Machines used during construction should not cause any danger for electrocution of persons / animals.		
9.	Ensure that before undertaking excavation, the soil has been	Yes / No.	
9.	tested and in case of availability of any explosive / dangerous	165 / NO.	
	gas, necessary arrangement must be made to remove / dilute		
	such gases.		
10.	The positions of underground installations such as sewers, water	Yes / No.	
	pipes and electrical cables has been verified and in case of their		
	existence, they must be isolated before further excavation works		
	to ensure Human Safety.		
11.	Check that the scaffolds are not overloaded in any case.	Yes / No.	
	Scaffolds are to be erected and supported properly.		
12.	Stability of the soil of the excavated pit for safe working is to be	Yes / No.	
	checked and certified by a competent person daily before start		
	of work. A register at site is maintained where competent person		
	can certify accordingly. No manhole should remain uncovered		
	during night & off days.		
13.	Check the provision of sufficient strong ladder of suitable length	Yes / No.	
	is available near the working place during excavation.		

SN	Description of Activity	Feed back	Remarks
14.	Check if any permission is required from local statutory body	Yes / No.	
	before excavation.		
15.	Check for No undercutting / toe cutting in soil.	Yes / No.	
16.	Check after excavation the work should be speedily completed	Yes / No.	
	without delay and back filling done at the earliest.		
17.	Check for any possibility of seepage of water from nearby pond	Yes / No	
	/ river has been estimated and taken care of.		
18.	Check to avoid slide / collaps of side walls of excavated pit, the	Yes / No.	
	excavation is to be done in trapezoidal cross – section.	,	
ii): Sa	fety precaution during Storage, Handling and Use of Blasting Mater	rial:	
1	Check that the adequate arrangement is made for the storage of		
_	blasting material at safe place. (Temporary Magazine is to be	Yes / No.	
	installed observing all norms) as per Indian Explosive Act.	. 55 / 1151	
2.	Check that the blasting materials is handled by licensed blaster	Yes / No.	
۷.	with due care at site. (If applicable)	103 / 140.	
3.	Check smoking is prohibited in the vehicle carrying explosives.	Yes / No.	
4.	Check that the Blaster is holding proper license issued by the	Yes / No.	
	appropriate authority. As per Indian Explosive Act.	. 55 / 1151	
5.	Check that the length of the fuse wire used during blasting	Yes / No.	
٥.	operation is adequate.	103 / 110.	
6.	Check while transportation, no unauthorized person is allowed	Yes / No.	
0.	in vehicle carrying explosives.		
7.	Check that the loading and unloading of explosives is being	Yes / No.	
, ,	done carefully.	. 55 / 1151	
8.	Check explosives and detonators or blasting caps is not being	Yes / No.	
	transported in the same vehicle.	,	
9.	Check while transportation the detonators and explosives are	Yes / No.	
	not carried loose or mixed with other materials.		
10	Check surplus explosives shall not be stacked near working area	Yes / No.	
	during loading / unloading.		
11.	Check explosives shall not be held in hands when lightening the	Yes / No.	
	fuse.		
12.	Check that blasting in the open has been carried out during the	Yes / No.	
	fixed hours every day or on fixed days in the week so that the		
	public at large should know about this.		
13.	Check that arrangement has been made to display sufficient	Yes / No.	
	warnings / sign board to enable the people to get out of the		
	blasting area to get off the danger zone		
14.	Check that the danger zone has been suitably cordoned off.	Yes / No.	
15.	Check during blasting operations begin / after the firing of		
	explosives shall follow the loud siren.	Yes / No.	
16.	Check that during blasting operation, Labour / Workmen /		
	Passerby are at safe places and arrangement is made to inform	Yes / No.	
	public by caution markings ( Red Flag ) / Public Notices etc.		
17.	Check that PPEs i.e. Safety helmets, Safety Shoes, is used by		
	blaster and their gang members during blasting and also the	Yes / No.	
	persons supervising the blasting operations.		
18.	For covered blasting ensure placement of cover plates of proper	., ,	
4.5	thickness and sufficient numbers of sand filled bags.	Yes / No.	
19.	Ensure that permission for blasting has been obtained from the		
•••	appropriate authority.	Yes / No.	
iii) S	Safety during casting of Foundation / Concreting :		

SN	Description of Activity	Feed back	Remarks
1.	Check construction materials are stacked at safe place and also does not cause any danger. (Away from pit) i.e. 1.5 Mtrs. or half	Yes / No.	
	the depth of the pit which ever is more.)	103 / 110.	
2.	Check proper arrangement of illumination at Construction Site of Sub station is available.	Yes / No.	
3.	Check that the Concreting Mixer/ Vibrator machines etc are placed at a safe place (Not very near to any pit at least 1.5 Mtr. from the edge of the pit) to avoid transfer of vibrations and should be operated by skilled persons.	Yes / No.	
4.	Check proper / adequate arrangement is made for extension of electric supply. (Proper size of cable, Use of fuse, No loose connection for De watering Pumps / Illumination / Electric compressors etc. if applicable).	Yes / No.	
5.	Check for laying of temporary cables used during construction activities should not cause any danger for electrocution to persons / animals.	Yes / No.	
6.	All bracing, struts and shuttering in excavations shall be adequately secured so as to prevent their accidental displacement.	Yes / No.	
7.	Ensure Shuttering and timbering has been made as detailed in I:S: 3764 for protecting the loose rock / soil against fall.	Yes / No.	
8.	Check for proper placing of Hydraulic jacks with stability and constant watch of these instruments (which are continuously loaded) to avoid any danger of displacement causing sever accident.	Yes / No.	

# II. SAFETY DURING STRUCTURE, EQUIPMENT ERECTION & CABLE LAYING ETC. :

SN	Description of Activity	Feedback	Remarks
1.	Check Back filling done prior to erection activity.	Yes / No.	
2.	Check the derrick used before structure erection has been checked for adequate strength / size and no joints are permitted.	Yes / No.	Test certificate is required apart from visual inspection.
3.	Check that the pulleys used before structure erection / Equipment Erection has been checked for adequate strength / proper size (diameter), also in case of open type pulleys proper locking arrangements like providing of Safety Pin is made Safe working load should be punched.	Yes / No.	Test certificate is required apart from visual inspection.
4.	Check the ropes used before structure erection / Equipment Erection has been checked for adequate strength / physical condition (free from break of strands and knots etc.	Yes / No.	Test certificate is required apart from visual inspection.
5.	Check that the lifting tools and tackles are in healthy condition and has been tested periodically.	Yes / No.	Test certificate is required apart from visual inspection.
6.	Check permission has been obtained from Aviation Authority for erection of Lightning Mast which comes in the vicinity of flying zone. (Where necessary )	Yes / No.	
7.	Check that all Nuts and Bolts are fitted in the structure before undertaking the job of other section of the structure and are tightened.	Yes / No.	
8.	Check area has been cordoned off to prevent injuries to unauthorized persons from hitting against structural component or falling in the excavated pits.	Yes / No.	

SN	Description of Activity	Feedback	Remarks
9.	Check that danger plates are available on all the equipment & structures in the switchyard.	Yes / No.	
10.	Check demarcation of feeder is done for Double Circuit Line.	Yes / No.	
11.	Check only erection team members are allowed to stand near the structure / Equipment while erection is in process and should wear the safety helmet / Safety Shoes.	Yes / No.	
12.	Check proper guying arrangement has been made while lifting structure / Equipment, if necessary.	Yes / No.	
13.	Check that proper arrangement is made while lifting the structure members and fixing them at height i.e. Proper size and strength of the hook used for lifting the structure members.	Yes / No.	
14.	Check sufficient numbers of guys are made while lifting the assembled structure / heavy loads and also avoiding use of single sheeve pulleys while lifting the assembled structure / heavy load.	Yes / No.	
15.	Check arrangement has been made for equipment identification.	Yes / No.	
16.	Check that required painting made on tower falling in the vicinity of aviation zones. (Where necessary.)	Yes / No.	
17	Check no live wires nearby. Take shut down if necessary.	Yes / No.	
18.	Check the structure has been permanently earthed.	Yes / No.	
19.	Check crane are preferably be used for erection of pipe structure in the sub station building works (if required.)	Yes / No.	
20.	Check all safety procedures for erection work like use of safety helmets, Safety belts, use of guy wires, lowering / lifting of tools by rope etc. are strictly adhered to during structure erection works is in progress in the switchyard.	Yes / No.	
21.	Check that correct size of spanner (Box or ring type) as well as DE spanners is being used.	Yes / No.	
22.	Check working area of the structure has been demarcated during erection.	Yes / No.	
23.	Check heavy structures are lifted with crane with proper safety.	Yes / No.	
24.	Only polypropylene ropes are to be used to tie the aluminium tube / Bus bar since this is soft material and will not damage aluminium tube / Bus bar during erection.	Yes / No.	
25.	Ensure that R clips in insulator caps are fixed properly to avoid disconnection of insulator discs.	Yes / No.	
26.	Ensure that all the necessary security pins (split pins) are fixed.	Yes / No.	
27.	Check all nuts of jumper fittings are properly tightened and live metal clearance have been maintained as per MePTCL/MePDCL specification.	Yes / No.	
28.	In case of tension fitting dead end joint dimensions before & after the compression are checked and recorded.	Yes / No.	
29.	No damaged component of any hardware fitting should be used on works.	Yes / No.	
30.	Length of jumpers has been measured properly to give it a parabolic shape. No sharp bend should exist.	Yes / No.	
31.	Check surge counter erection facilitates proper reading and that earthing is done with minimum bends.	Yes / No.	
32.	Check Surge monitor has been earthed by connecting it to main		

SN	Description of Activity	Feedback	Remarks
	earth mat with (G I Flat 75 $\times$ 12 mm) and earth pit separately as per drawing.	Yes / No.	
33.	Check the alignment of earth switch with isolator, earth switch of isolator is put into operation and the contacts are cleaned. After completion of pre commissioning checks and formats are dully filled and signed.	Yes / No.	
34.	Ensure that the rubber beedings are kept in good condition.	Yes / No.	
35.	Check CT has been placed on the support structure very carefully and all nuts have been tightened. Earthing is done as per drawing.	Yes / No.	
36.	Ensure the lattice structure of CT has been earthed at two points.	Yes / No.	
37.	Check the marshalling box in the switchyard has proper illumination arrangement.	Yes / No.	
38.	Check the capacitor unit is short circuited & earthed, until erection and commissioning works are being done on CVT. (The capacitor get charged by the electrical fields in the vicinity and they keep these charges for a long time, which can be dangerous to human life. Hence the shorting of capacitor unit is necessary). It should be removed before tests / use.	Yes / No.	
39.	Check Fuses in the marshaling box are OK.	Yes / No.	
40.	Check proper earthing of CVT tank has been done.	Yes / No.	
41.	Check all housing accessories, mounting stools including bolts / Nuts for fixing Line Trap and insulators are of non magnetic material.	Yes / No.	
42.	Check H.F. point of CVTs on which the coupling device is not mounted has been earthed.	Yes / No.	
43.	Check the remaining CVTs have been earthed thro' coupling device.	Yes / No.	
44.	Cable drums after visual inspection should be stored preferably in the covered area. Cable ends should be clamped.	Yes / No.	
45.	Ensure each cable and conduit run should be tagged with cable identity numbering as per the approved that appear in the cable and conduit schedule.	Yes / No.	
46.	The tag should be of aluminium plate with ID number punched on it and securely attached to the cable conduit by not less than two turns. Cable tags should of rectangular shape for power cables and of circular shape for control cables.	Yes / No.	
47.	Check underground cable markers should project 150 mm above ground and spaced at an interval of 30 Mts. They shall be located on both sides of road and drain crossing and also at every change in direction.	Yes / No.	
48.	Check cable tags should be provided inside the switchgear, motor control centres, control and relay panels etc. wherever required for cable identification, where a number of cables enter together through a gland plate.	Yes / No.	

SN	Description of Activity	Feedback	Remarks
49.	The cable (power and control) between LT stations, Control room, DG set building and fire fighting pump house should be laid in the buried cable trenches. In addition to the above, for lighting purpose also, buried cable trench can be used in outdoor area.(as per Technical specification of specific contract)	Yes / No.	
50.	Cable route and joint markers and RCC warning covers should be provided wherever required. The voltage grade of cables should be engraved on the marker.	Yes / No.	
51.	Tray Identification Number on each run of trays at an interval of 10 Mtrs should be painted.	Yes / No.	
52.	In case the outer sheath of a cable is damaged during handling / installation, the same should be repaired to the satisfaction of the site. In case any other part of a cable is damaged, the same should be replaced by a healthy cable. Power cables should be at the top most layers. The armor of control cable is to be earthed.	Yes / No.	
53.	All cable termination should be appropriately tightened to ensure secure and reliable connections. All the exposed parts of cable lugs should be covered with tape, sleeve or paint.	Yes / No.	
54.	Power and control cables are laid on separate cable trays	Yes / No.	
55.	Co-axial cable is laid separately from power cable.	Yes / No.	
56.	All cable trays, racks and metallic ducts have been grounded by connecting each to earth / mat. ( As per Scheme )	Yes / No.	
57.	Check sections of cable trays have been bridged by copper jumpers/ G I to retain continuity of earthing. (As per Scheme)	Yes / No.	
58.	Check earthing of panel is done by the erection contractor for connecting it with switchyard earth mat. ( As per Scheme )	Yes / No.	
59.	Auxiliary bus wiring for AC and DC supplies, Voltage Transformer circuits, annunciation circuits and other common services is provided near the top of the panels running through out the entire length of the panels.	Yes / No.	
60.	All internal wiring to be connected to external equipment is terminated on terminal blocks, preferably vertically mounted on the side of each panel.	Yes / No.	
61.	Check whether Mimic Diagram is available preferably made of anodized aluminium or plastic of approved fast colour material and screwed on to the panel that can be easily cleaned.	Yes / No.	
62.	Check the panels all equipment mounted on front and rear side as well as equipment mounted inside are provided with individual name plates with equipment designated engraved.	Yes / No.	
63.	Check on top of each panel on front as well as rear side, large and bold name plates are provided for circuit / feeder designation.	Yes / No.	
64.	Check all front mounted equipments are provided at the rear with individual name plates engraved with tag numbers corresponding to panel internal wiring to facilitate easy tracing of the wiring.	Yes / No.	
65.	Check the name plates mounted directly by the side of the respective equipments should not be hidden by equipment wiring.	Yes / No.	
66.	Check availability of 240V single phase 50 HZ, AC socket with switch suitable to accept 5 Amps and !5 Amps pin round	Yes / No.	

SN	Description of Activity	Feedback	Remarks
	standard plug, is provided in the interior of each cubicle with ON-OFF switch for connection of hand lamps.		
67.	Check that panels are provided with a fluorescent lighting fixture rated with 240 Volts single phase, 50 Hz supply for the interior illumination of the panel during maintenance. The fittings are complete with switch fuse unit and switching of the lighting is controlled by the respective panel door switch. Adequate lighting with fuse unit is also provided for the corridor in control panels.	Yes / No.	
68.	Check control panels are provided with necessary arrangements for receiving, distributing, isolating and fusing of DC and AC supplies for various control, signalling, lighting and space heater circuits. The incoming and sub circuits are separately with switch fuse units.	Yes / No.	
69.	Check panels are provided with a space heater rated for 240 V, single phase, 50 Hz, AC supply for the internal heating of the panel to prevent condensation of moisture.	Yes / No.	
70.	Check all panels are equipped with an earth bus securely fixed	Yes / No.	
71.	Check when several panels are mounted adjoining each other, the earth bus is made continuous with necessary connectors and clamps for this purpose.	Yes / No.	
72.	Check provision is made for extending the earth bus bars to adjoining panels on either side.	Yes / No.	
73.	Check provision is made on each bus bar of the end panels for connecting earthing grid.	Yes / No.	
74.	Check all metallic cases of relays, instruments and panel mounted equipment including gland plates are connected to the earth bus by copper wires of specified size.	Yes / No.	
75.	Check the colour code of the earthing wire is green.	Yes / No.	
76.	Check that earthing made with equipment is with Nuts and Bolts i.e. For such connection lugs should be pressed and tightened to the terminals through Nuts and Bolts.	Yes / No.	
77.	Check that no equipment is mounted on the panel doors.	Yes / No.	
78.	Check each switch should bear clear inscription identifying its function.	Yes / No.	
79.	Check those who have sufficient knowledge of steel structural job have been employed in steel structural works only.	Yes / No.	
80.	Check necessary instruction has been communicated by supervisor before start of the day's works to workmen under his control.	Yes / No.	
81.	Storing of equipments is to be made properly to avoid any accident during handling.	Yes / No.	
82.	Check all Nuts and bolts are properly raised or lowered preferably using closed loop pulleys and gully bags / hand bags tied at the end for carrying nuts and bolts.	Yes / No.	
83.	Check that Fire resistant sheets are used before entrance of control cable in control room.	Yes / No.	
84.	Check air compressor tubing properly tightened.	Yes / No.	
85.	Check all carrying connectors / clamps properly tightened.	Yes / No.	

## **III.** CONDUCTOR LAYOUT DURING CONSTRUCTION STAGE:

SN	Description of Activity	Feed back	Remarks
1.	Check all members are fixed in structure and ensure proper size of Nuts and Bolts are rigidly tightened and punching / tacking / tack welding is done in towers / structures before undertaking conductor laying job.	Yes / No.	
2.	Ensure proper scaffolding arrangements made during laying of conductor (While Power Line crossing etc).	Yes / No.	
3.	Ensure that all members are fitted in structure before undertaking conductor laying work.	Yes / No.	
4.	Ensure that the discharge rod is electrically tested before use.	Yes / No.	
5.	Ensure whether the structure is properly earthed.	Yes / No.	
6.	Only nylon or polypropylene ropes should be used during conductor laying in vicinity of live overhead lines.	Yes / No.	
7.	Ensure that PTW has been taken from the concerned authority when extension of existing sub station is under execution.	Yes / No.	
8.	Ensure that Winch, Pulleys etc. are properly earthed.	Yes / No.	
9.	For LT lines, check whether special persons are posted at each point of isolation till return of permit (PTW) if positioning of person is not possible then it is to be seen that all the point of isolation has been kept in the locked position till the work is in progress.	Yes / No.	
10.	Whether the network of LT lines has been thoroughly checked and precautions taken against inadvertent charging.	Yes / No.	
11.	Check that proper arrangement is made / available for grounding LT lines coming across during conductor laying. (This can be done by way of portable earthing and short circuiting devices which cab be engaged to and disengaged from LT lines, keeping away from the LT lines until all operations on the same are completed and all man and materials are removed from the LT lines).	Yes / No.	
12.	Check the provision and proper positioning for the guying and back staying (Where necessary).	Yes / No.	
13.	Check working of hydraulic crimping machine.	Yes / No.	
14.	Check before and after crimping, dimensional changes in clamps and are in accordance with the drawings and specifications.	Yes / No.	

# IV. SWITCHYARD EARTHING DURING CONSTRUCTION STAGE:

SN	Description of Activity	Feed back	Remarks
1.	Check that while earthing conductor crossing the road is laid	Yes / No.	
	300 mm below the road or at greater depth depending upon the		
	site conditions.		
2.	Check that while laying the Earthing conductor in outside area is	Yes / No.	
	buried at least 600 mm below the furnished ground level.		
3.	Check that the earthing pads have been provided for the	Yes / No.	
	apparatus / equipments at accessible position.		
4.	Check all steel columns, metallic stairs are connected to nearby	Yes / No.	
	earthing grid conductor by two earthing leads.		
5.	Check of earthing of lightening fixtures, receptacles switches,	Yes / No.	
	junction boxes lighting conduits has been done by a separate		
	earthing conductor.		
6.	Check that the railway tracks within switchyard area has been	Yes / No.	

SN	Description of Activity	Feed back	Remarks
	earthed at a spacing of 30 Mts. / specified distance and also at		
	both ends.		
7.	Check cable trays has been connected to earthing flat of 50X6	Yes / No.	
	mm / specified sized earthing flat at intervals specified in		
	approved drawing.		
8.	Check that this earthed flat is earthed at about 30 Mts. distance.	Yes / No.	
9.	All accessories in transformer and reactor like radiators tank,	Yes / No.	
	cooling banks etc are connected to the earthing grid at		
	minimum two points.		
10.	Check metallic conduits are not used as earth continuity	Yes / No.	
- 11	conductor.	\( \langle \( \langle \)	
11.	Check flexible earthing connectors should be provided for the	Yes / No.	
12	moving parts.	Vac / Na	
12.	Check sheath and armor of single core power cable is earthed at	Yes / No.	
13.	switchgear end and equipment side.  Check contact surface of earthing pads for jointing free from	Yes / No.	
13.	scale, paint, enamel, grease, rust or dust.	res / No.	
14.	Check that light poles, junction boxes on the poles, cable and	Yes / No.	
17.	cable boxes / glands, lockout switches etc. are connected to the	163 / 110.	
	earthing conductor running along with the supply cable which		
	intern is connected to the earthing grid conductor at a minimum		
	two points.		
	Check earthing conductor which is generally buried 2000 mm	Yes / No.	
15.	outside the switchyard fence. All the gates and every alternate		
	post of the fence are to be connected to earthing grid.		
16.	Check megger used for measuring soil resistivity is calibrated	Yes / No.	
	with desired accuracy.		
17.	The earth resistivity has been measured in dry weather	Yes / No.	
	condition.		
18.	Check the earthing of Transformers and Shunt reactor, earth pits	Yes / No.	
	are constructed as per relevant standard / approved drawing.		
10	Check that the measured value of combined earth resistance	Yes / No.	
19.	should be less than 1 Ohm.	V / N	
20	Check that for earth electrode and individual earth pits, this	Yes / No.	
20.	value should not be more than one Ohm.	Voc. / No	
21.	Check all non current carrying metal parts shall be effectively	Yes / No.	
Z I.	earthed by two separate and distinct earth connections ( Indian Electricity Rule 61,67 )		
22.	Check that all pylon supports in the Fire Fighting HVSW system	Yes / No.	
	has been earthed to the earthmat.	103 / 110.	
<u> </u>	has been carated to the caramida	l .	

# V. GENERAL POINTS COMMON FOR ALL ACTIVITIES DURING EXCAVATION, CASTING OF FOUNDATION

# Erection of structures, laying of conductor, storage and transportation of material:

SN	Description of Activity	Feed back	Remarks
1.	Check Supervisors / Workmen have been provided with required	Yes / No.	
	healthy PPEs. Like (Safety helmet / Safety Belts / Safety Shoes /		
	Gum Boot etc. as applicable )		
2.	Check availability of First Aid Box with required medicines at site.	Yes / No.	
3.	Check Site Instruction register is available at site.	Yes / No.	
4.	Ensure Supervisor / Gang Leader always issues instruction to the	Yes / No.	
	Workmen including contractor labour before start of work.		
5.	Ensure supervisory staff from Power Grid is available at site	Yes / No.	

SN	Description of Activity	Feed back	Remarks
	during construction.		
6.	Check all driver and plant operators are holding valid driving	Yes / No.	
	license.		
7.	Check the vehicle for rescue is available at site.	Yes / No.	
8.	Ensure engaged labour are aware of the job.	Yes / No	
9.	Ensure supervisor / workmen engaged in the field are aware of	Yes / No.	
	First Aid Techniques ( Such as in case of Electric Shock, Fall from		
	the height, Snake bite and the person rescued from buried		
	under the debris, rescue of person from drowning etc.		
10.	Check for availability and to keep a record of nearby Hospital /	Yes / No.	
	Doctor in case of emergencies arises.		
11.	While transporting heavy consignment of conductor / EW drums	Yes / No.	
	from central store to site by the use of Cranes, Truck, Tractor.		
	The safety aspect for construction and failure of brake system of		
	moving machinery is to be checked.		
12.	At least one dry powder type of portable fire extinguisher shall	Yes / No.	
	be provided especially where explosive or blasting agents are		
	used for excavation. ( If applicable )		
13.	Check the competence (Qualification / experience) of supervisor	Yes / No.	
	/ gang leader of contractor.		
14.	Wire mesh rolls shall be secured in order to prevent dangerous	Yes / No.	
	recoiling action.		
15.	Proper unloading arrangement has been made at site (Preferably	Yes / No.	
	with crane) to unload the material.	., ,.,	
16.	After unloading the material visual inspection of the materials	Yes / No.	
	has been carried out along with the erection contractor to check		
	that the material has not been damaged or not (Galvanizing is		
	proper or not)		
17.	As per approved Field Quality Plan etc.  While transporting the heavy laden equipment like transformer /	Yes / No.	
17.	Reactor by road from Rly Stn to Sub station check whether for all	res / No.	
	safety precaution taken. Like safe lifting capacity of crane, safe		
	load on culvert / Bridge / Nala / Drain etc.and working plan is		
	available at site with specific reference to safety e.g. local		
	earthing, skilled & experience manpower, proper T&P, strength		
	and LT wires / HT wires interrupting the height of equipment		
	and the required clearance maintained etc. Permission to be		
	obtained from concerned authority if required. "Impact recorder		
	on the equipment like Reactor / Transformer must be installed		
	during transportation"		
18.	Check that the adequate and safe means of access and aggress	Yes / No.	
	has been provided for all work places as far as reasonably		
	practicable and is being used by the workers.		
19.	Check proper illumination is provided at the work places and	Yes / No.	
	their approaches including passage ways.		
20.	Check that the lamps have been protected by suitable guards	Yes / No.	
	where necessary to prevent danger, in case the lamp breaks.		
21.	Check loose materials which are not required for use shall not be	Yes / No.	
	placed or left so as dangerously to obstruct work places or		
	passage ways.		
22.	Check all projected nails has been removed or bent over to	Yes / No.	
	prevent injury.		
23.	Check scrap, waste and rubbish has not been allowed to	Yes / No.	

SN	Description of Activity	Feed back	Remarks
	accommodate on the site or the scrap materials has been stored		
	at the isolated place.		
24.	Check that the worker while working at height scaffold materials,	Yes / No.	
	waste materials and tools are not being thrown by them to		
	cause injury to any person.		
25.	Check whether contractor has procured required quantity of PPE	Yes / No.	
	considering maximum number of erection gangs deployed at		
	one time. Check the quantity of PPEs.		
26.	Check that the PPEs required by the workmen are being utilized	Yes / No.	
	by them always.		
27.	Check the worker is under constant surveillance by the other	Yes / No.	
	person while working at height.		
28.	Check construction site has been barricaded for unauthorized	Yes / No.	
20	persons / animals.	N/ / NI	
29.	Check that lifting appliances and machines and vehicles used on	Yes / No.	
	the construction site is of sound material and good quality and		
	is free from patent defects and is strong enough to with safely		
20	the load and stresses to which they will be subjected.	Vac / Na	
30.	Check structures and equipment is being used only for the	Yes / No.	
31.	purpose for which they were intended.	Yes / No.	
32.	Check equipment has been operated by the competent person.  Check portable ladders shall not exceed 9 Mts. in length, other	Yes / No.	
52.	wise may cause danger while climbing of person and back legs	res / No.	
	shall be equally braced.		
33.	Check unskilled labour are not utilized for skilled jobs and only	Yes / No.	
55.	experience persons are deployed for erection.	163 / 110.	
34.	Check a well planed and documented procedure for the entire	Yes / No.	
J 1.	Construction works of Sub station shall be prepared by	1637140.	
	contractor and get approved from Power Grid for distribution to		
	Contractors' field staff and Power Grid for follow up.		
35.	Check no metallic measuring tapes are being used during	Yes / No.	
	expansion of charged bays.		
36.	Check metal ladders are not being used in the vicinity of	Yes / No.	
	exposed live electrical equipment.	-	
37.	Check one bore well is available for water supply in case	Yes / No.	
	Municipal Construction supply is not available		
38.	Check charged area of a yard should be properly fenced off.	Yes / No.	
39.	Check ladders / lengthy articles / lengthy equipments etc. should	Yes / No.	
	always be carried in horizontal position.		
40.	Check insurance by contractor for the labour to provide	Yes / No.	
	adequate coverage for any accident etc.		

Signature	Signature	Signature	
Name :	Name : Designation: DPN Representative from Site.	Name : Designation:	
<b>Designation:</b>			
Representative of Contractor		DPN Representative from Circle Office	

# CENTRAL ELECTRICITY AUTHORITY

#### NOTIFICATION

New Delhi, the 20th September, 2010

No. CEI/1/59/CEA/EI.—In exercise of the powers conferred by section 177 of the Electricity Act, 2003 (36 of 2003), the Central Electricity Authority hereby makes the following regulations for Measures relating to Safety and Electric Supply, namely:-

#### Chapter I

- 1. Short title and Commencement.- (1) These regulations may be called the Central Electricity Authority (Measures relating to Safety and Electric Supply) Regulations, 2010.
  - (2) They shall come into force on the date of their final publication in the Official Gazette.
- 2. Definitions.- (1) In these regulations, unless the context otherwise requires,

(a) "Act" means the Electricity Act, 2003;

(b) "accessible" means within physical reach without the use of any

appliance or special effort;

- "ampere" means a unit of electric current and is a constant current which, flowing in two parallel straight conductors of infinite length of negligible cross section and placed at a distance of one meter apart in a vacuum will produce a force of 2x10<sup>-7</sup> Newton per meter length between the conductors;
- "apparatus "means electrical apparatus and includes all machines, fittings, accessories and appliances in which conductors are used;

"bare" means not covered with insulating materials; (e)

"cable" means a length of insulated single conductor(solid or stranded) or of two or more such conductors each provided with its own insulation, which are laid up together. Such insulated conductor or conductors may or may not be provided with an overall mechanical protective covering;

(g) "circuit" means an arrangement of conductor or conductors for the conveying electricity and forming a system or a branch of a purpose of

system;

(h) "circuit breaker" means a device, capable of making and breaking the circuit under all conditions, and unless otherwise specified, so designed as to break the current automatically under abnormal conditions;

"concentric cable" means a composite cable comprising an inner conductor which is insulated and one or more outer conductors which are insulated from one another and are disposed over the insulation of, and more or less around, the inner conductor;

(j) "conductor" means any wire, cable, bar, tube, rail or plate used for conducting electricity and so arranged as to be electrically connected to a system.

(k) "conduit" means rigid or flexible metallic tubing or mechanically strong and fire resisting non-metallic tubing into which a cable or cables may be drawn for the purpose of affording it or them mechanical protection;

(l) "connected load" means the sum of the ratings of the electricity consuming apparatus connected to a consumer's installation;

(m) "covered with insulating material" means adequately covered with insulating material of such quality and thickness as to prevent danger;

(n) "cut out" means any appliance for automatically interrupting the transmission of electricity through the conductor when the current rises above a pre-determined amount, and shall also include fusible cut-out;

(o) "danger" means danger to health or danger to life or any part of body from shock, burn or other injury to persons, or property, or from fire or explosion, attendant upon the generation, transmission, transformation, conversion, distribution or use of electricity;

(p) "dead" means at or about earth potential and disconnected from any live system. It is used only with reference to current carrying parts when these parts are not live.

(q) "designated person" means a person designated under regulation 3;

(r) "earthed" or "connected with earth" means connected with the general mass of earth in such manner as to ensure at all times an immediate discharge of electricity without danger;

(s) "earthing system" means an electrical system in which all the conductors and appliances are earthed;

(t) "enclosed sub-station" means any premises or enclosure or part thereof, being large enough to admit the entrance of a person after the apparatus therein is in position, containing apparatus for transforming or converting electricity to or from a voltage at or exceeding 650 V (other than transforming or converting solely for the operation of switch gear or instruments) with or without any other apparatus for switching, controlling or otherwise regulating the electricity, and includes the apparatus therein;

(u) "enclosed switch-station" means any premises or enclosure or part thereof, being large enough to admit the entrance of a person after the apparatus therein is in position, containing apparatus for switching, controlling or otherwise regulating electricity at or exceeding 650 V but not for transforming or converting electricity(other than for transforming or converting solely for the operation of switchgear or instruments) and includes the apparatus therein,

(v) "flameproof enclosure" means an enclosure for electrical machinery or apparatus that will withstand, when the covers, or other access doors are properly secured, an internal explosion of the inflammable gas or vapour which may enter or originate inside the enclosure, without suffering damage and without communicating the internal flammation (or explosion) to the external inflammable gas or vapour in which it is designed to be used, through any joints or other structural openings in the enclosure;

(w) "flexible cable" means a cable consisting of one or more cores each formed of a group of wires, the diameter and the physical properties of the wires and insulating material being such as to afford flexibility.

(x) "guarded" means covered, shielded, fenced or otherwise protected by means of suitable casings, barrier, rails or metal screens to remove the possibility of dangerous contact or approach by persons or objects to a point of

(y) "hand-held portable apparatus" means an apparatus which is so designed as to be capable of being held in the hands and moved while connected to a supply of electricity;

(z) "High Voltage Direct Current (HVDC)" means Direct Current (DC) voltage above 100000 Volts used for transmission of power.

(za) "inspector of mines" means an Inspector appointed under the Mines Act, 1952 (35 of 1952);

(zb) "installation" means any composite electrical unit used for the purpose of generating, transforming, transmitting, converting, distributing or utilizing

(zc) "intrinsically safe" as applied to apparatus or associated circuits shall denote that any sparking that may occur in normal working is incapable of causing explosion of inflammable gas or vapour;

(zd) "increased safety type 'e' " means a method of protection by which additional measures are applied so as to give increased security against the possibility of excessive temperatures and of occurrence of arcs and sparks in apparatus which does not produce arcs or sparks in normal service;

(ze) "lightning arrestor" means a device which has the property of diverting to earth any electrical surge of excessively high amplitude applied to its terminals and is capable of interrupting flow current if present and restoring itself thereafter to its original operating conditions;

(zf) "linked switch" means a switch with all the poles mechanically linked so as to operate simultaneous.

(zg) "live" means electrically charged;

(zh) "metallic covering" means mechanically strong metal covering surrounding one or more conductors;

(zi) "meter" means a device suitable for measuring, indicating and recording consumption of electricity or any other quantity related with electrical system and shall include, wherever applicable, other equipment such as Current Transformer (CT), Voltage Transformer (VT) or Capacitor Voltage Transformer (CVT) with necessary wiring and accessories;

(zj) "mine" has the same meaning as defined in the Mines Act, 1952 (35 of

(zk) "neutral conductor" means that conductor of a multi-wire system, the voltage of which is normally intermediate between the voltages of the other conductors of the system and shall also include return wire of the single phase

(zl) "occupier" means the owner or person in occupation of the premises where electricity is used or proposed to be used;

(zm) "ohm" means a unit of electrical resistance and is the electrical resistance between two points of a conductor when a constant potential difference of one volt, applied to these points produces a current of one ampere in the conductor, provided no electromotive force is generated in the conductor;

(zn) "open sparking" means sparking which owing to the lack of adequate provisions for preventing the ignition of inflammable gas external to the apparatus would ignite such inflammable gas;

(zo) "overhead line" means any electric supply line which is placed above ground and in the open air but excluding live rails of a traction system;

(zp) "owner" means the company or body corporate or association or body of individuals, whether incorporated or not or artificial juridical person which owns or operates or maintains Electric Plants and Lines;

(zq) "owner", "agent" and "manager" of a mine have the same meanings as are assigned to them in the Mines Act, 1952(35 of 1952);

(zr) "poles" means the phase terminals of a Switch.

(zs) "portable apparatus" means an apparatus which is so designed as to be capable of being moved while in operation;

(zt) "portable hand lamp" means a portable light-fitting provided with suitable handle, guard and flexible cord connected to a plug;

(zu) "Schedule" means a schedule to these regulations.

(zw) "section" means a Section of the Act;

(zv) "span" means the horizontal distance between two adjacent supporting points of an overhead conductor;

(zw) "street box" means a totally enclosed structure, either above or below ground containing apparatus for transforming, switching, controlling or otherwise regulating electricity;

(zx) "supplier" means any generating company or licensee from whose system electricity flows into the system of another generating company or licensee or consumer;

(zy) "switch" means a manually operated device for opening and closing or for changing the connection of a circuit;

(zz) "switchboard" means an assembly including the switchgear for the control of electrical circuits, electric connections and the supporting frame;

(zza) "switchgear" shall denote switches, circuit breakers, cut-outs and other apparatus used for the operation, regulation and control of circuits;

(zzb) "system" means an electrical system in which all the conductors and apparatus are electrically connected to a common source of electric supply;

(zzc) "transportable apparatus" means apparatus which is operated in a fixed position but which is so designed as to be capable of being moved readily from one place to another;

(zzd) "volt" means a unit of potential difference of electro-motive force and is the difference of electric potential which exists between two points of a conductor carrying a constant current of one ampere, when the power dissipated between these points is one watt;

(zze) "voltage" means the difference of electric potential measured in Volts between any two conductors or between any part of either conductor and the earth as measured by a voltmeter meeting Indian Standards;

(zzf) "watt" is a unit of active power and "MW" means megawatt and is equal to 10<sup>6</sup> watts.

(2) Words and expressions used and not defined in these regulations but defined in the Act shall have the meanings respectively assigned to them in the Act.

## Chapter II

- 3. Designating person(s) to operate and carry out the work on electrical lines and apparatus.- (1) A supplier or a consumer, or the owner, agent or manager of a mine, or the agent of any company operating in an oil-field or the owner of a drilled well in an oil field or a contractor who has entered into a contract with a supplier or a consumer to carry out duties incidental to the generation, transformation, transmission, conversion, distribution or use of electricity shall designate persons for the purpose to operate and carry out the work on electrical lines and apparatus.
  - (2) The supplier or consumer, or the owner, agent or manager of a mine, or the agent of any company operating in an oil-field or the owner of a drilled well in an oil field or a contractor referred to on sub-regulation (1) shall maintain a register wherein the names of the designated persons and the purpose for which they are engaged, shall be entered.
  - (3) No person shall be designated under sub-regulation (1) unless,-
    - (i) he possesses a certificate of competency or electrical work permit, issued by the Appropriate Government.
    - (ii) his name is entered in the register referred to in sub-relgulation (2).
  - 4. Inspection of designated officers and other safety measures.- (1) The register maintained under sub-regulation (2) of regulation 3 shall be produced before the Electrical Inspector when required by him.
    - (2) If on inspection, the Electrical Inspector finds that the designated person does not fulfill the required qualification, he shall recommend the removal of the name of such persons from the register.
  - 5. Electrical Safety Officer.— (1) All suppliers of electricity including generating companies, transmission companies and distribution companies shall designate an Electrical Safety Officer for ensuring observance of safety measures specified under these regulations in their organisation for construction, operation and maintenance of power stations, sub-stations, transmission and distribution lines.
    - (2) The Electrical Safety Officer shall be an Electrical Engineering degree holder with at least ten years of experience in operation and maintenance of electricity plants or an Electrical Engineering Diploma holder with at least fifteen years of experience in operation and maintenance of electric plant.
    - (3) The Electrical Safety Officer designated under sub-regulation (1), shall ensure periodic inspection of such installations, get them tested and keep a record thereof and such records shall be made available to the Electrical Inspector if and when required.
    - (4) For every factory registered under Factory Act, 1948, where more than 250 kW of electrical load is connected, the management of the factory shall designate a person having qualification specified in sub-regulation (2), for ensuring the

observance of the safety provisions laid under the Act and the regulations made thereunder, who shall periodically inspect such installation, get them tested and keep a record thereof and such records shall be made available to the Electrical Inspector if and when required.

- 6. Safety measures for operation and maintenance of electric plants.- (1) Engineers and supervisors appointed to operate or undertake maintenance of any part or whole of a thermal power generating station and a hydro power plant together with the associated sub-station shall hold diploma in Engineering from a recognized institute, or a degree in Engineering from a university.
  - (2) The Technicians to assist engineers or supervisors shall possess a certificate in appropriate trade, preferably with a two years course from a Industrial Training Institute recognized by the Central Government or the State Government.
  - (3) Engineers, supervisors and Technicians engaged for operation and maintenance of electric plants should have successfully undergone the type of training as specified in Schedule-I.

Provided that the existing employees shall have to undergo the training mentioned in sub-regulation (3) within three years from the date of coming into force of these regulations.

(4) The owner of every thermal power generating station and hydro power plant together with their associated sub-station shall arrange for training of personnel engaged in the operation and maintenance of his generating station along with associated sub-station in his own institute or any other institute recognized by the Central Government or the State Government.

Provided that separate training shall be given to the persons engaged in operation and maintenance of thermal power stations and hydro power stations including associated sub-stations.

- 7. Safety measures for operation and maintenance of transmission, distribution systems.- (1) Engineers or supervisors engaged in operation and maintenance of transmission and distribution systems shall hold diploma in electrical, mechanical, electronics and instrumentation Engineering from a recognized institute or university.
  - (2) The Technicians to assist engineers or supervisors shall possess a certificate in appropriate trade, preferably with a two years course from a Industrial Training institute recognized by the Central Government or State Government.
  - (3) Engineers, supervisors and Technicians engaged for operation and maintenance of transmission and distribution systems electric plants should have successfully undergone the type of training as specified in Schedule-II.

Provided that the existing employees shall have to undergo the training mentioned in sub-regulation (3) within three years from the date of coming into force of these regulations.

- (4) Owner of every transmission or distribution system shall arrange for training of their personnel engaged in the operation and maintenance of transmission and distribution system in his own institute or any other institute recognized by the Central Government or State Government.
- 8. Keeping of records and inspection thereof.- (1) The generating company or licensee shall maintain records of the maps, plans and sections relating to supply or transmission of electricity and submit the same to the Electrical Inspector for inspection as and when required by him.
  - (2) The Electrical Inspector shall supply a copy of the report of inspection referred to in sub-regulation (1), to the generating company or licensee, as the case may be.
- 9. Deposit of maps. When colicense has been granted, two sets of maps showing, as regards such licensee, the particulars specified in application for license shall be signed and dated to correspond with the date of notification of the grant of the license by an officer designated by the Appropriate Commission in this behalf, one set of such maps shall be retained by the said officer and the other one shall be furnished to the licensee.
- 10. Deposit of printed copies.— (1) Every person who is granted a license, shall, within thirty days of the grant thereof, have copies of the license and maps, showing the area of supply as specified in the license to Exhibit I same for public inspection at all reasonable times at his head office, his local offices, if any, and at the office of every local authority within the area of supply.
  - (2) Every such licensee shall, within the aforesaid period of thirty days, supply free of charge one copy of the license along with the relevant maps to every local authority within the area of supply and shall also make necessary arrangement for the sale of printed copies of the license and maps to all persons applying for the same, at a price to be notified by the Appropriate Government from time to time.
- 11. Plan for area of supply to be made and kept open for inspection.— (1) The licensee shall, after commencing to supply electricity, forthwith cause a plan, to be made in electronic form, of the area of supply, and shall cause to be marked thereon the alignment and in the case of underground works, the approximate depth below the surface of all the existing electric supply lines, street distributing boxes and other works, and shall once in every year cause that plan to be duly corrected so as to show the electric supply lines, street distributing boxes and other works for the time being in position and shall also, if so required by an Electrical Inspector, cause to be made sections showing the approximate level of all his existing underground works other than service lines.
  - (2) Every plan shall be drawn to such horizontal and vertical scale as the Appropriate Commission may require.

Provided that no scale shall be required unless maps of the locality on that scale are for the time being available to the public.

(3) Every plan and section so made or corrected, or a copy thereof, marked with the date when it was made or corrected, shall be kept by the licensee at his

principal office or place of business within the area of supply, and shall at all reasonable times be open to the inspection of all applicants, and copies thereof shall be supplied.

Provided that existing and old plans and sections and underground distribution network shall be converted to electronic form within three years from the date of commencement of these regulations.

- (4) Global Positioning System (GPS) mapping or mapping through any other latest technology, of existing and old plans and sections shall be completed within five years from the date of commencement of these regulations and new plans and sections shall be compatible to the Global Positioning System mapping or mapping through any other latest technology.
- (5) The licensee shall, if required by an Electrical Inspector, and, where the licensee is not a local authority, by the local authority, if any, concerned, supply free of charge to such Electrical Inspector or local authority a duplicate copy of every such plan or section or a part of the same duly corrected.
- (6) The copies of plans and sections under this regulation shall be supplied by the licensee to every applicant on the payment of such fee as the Appropriate Commission may, by regulation, specify.

### Chapter III

### General safety requirements

- 12. General safety requirements pertaining to construction, installation, protection, operation and maintenance of electric supply lines and apparatus.— (1) All electric supply lines and apparatus shall be of sufficient rating for power, insulation and estimated fault current and of sufficient mechanical strength, for the duty cycle which they may be required to perform under the environmental conditions of installation, and shall be constructed, installed, protected, worked and maintained in such a manner as to ensure safety of human beings, animals and property.
  - (2) Save as otherwise provided in these regulations, the relevant code of practice of the Bureau of Indian Standards or National Electrical Code, if any, may be followed to carry out the purposes of this regulation and in the event of any inconsistency, the provisions of these regulations shall prevail.
  - (3) The material and apparatus used shall conform to the relevant specifications of the Bureau of Indian Standards or International Elelctro-Technical Commission where such specifications have already been laid down.
  - (4) All electrical equipment shall be installed above the Mean Sea Level (MSL) as declared by local Municiple Authorities and where such equipment is to be installed in the basement, consumer shall ensure that the design of the basement

should be such that there is no seapage or leakage or logging of water in the basement.

- 13. Service lines and apparatus on consumer's premises.- (1) The supplier shall ensure that all electric supply lines, wires, fittings and apparatus belonging to him or under his control, which are on a consumer's premises, are in a safe-condition and in all respects fit for supplying electricity and the supplier shall take precautions to avoid danger arising on such premises from such supply lines, wires, fittings and apparatus.
  - (2) Service lines placed by the supplier on the premises of a consumer which are underground or which are accessible shall be so insulated and protected by the supplier as to be secured under all ordinary conditions against electrical, mechanical, chemical or other injury to the insulation.
  - (3) The consumer shall, as far as circumstances permit, take precautions for the safe custody of the equipment on his premises belonging to the supplier.
  - (4) The consumer shall also ensure that the installation under his control is maintained in a safe condition.
- 14. Switchgear on consumer's premises.— (1) The supplier shall provide a suitable switchgear in each conductor of every service line other than an earthed or earthed neutral conductor or the earthed external conductor of a concentric cable within a consumer's premises, in an accessible position and such switchgear shall be contained within an adequately enclosed fireproof receptacle:

Provided that where more than one consumer is supplied through a common service line, each such consumer shall be provided with an independent switchgear at the point of rigid junction to the common service.

- (2) Every electric supply line other than the earthed or earthed neutral conductor of any system or the earthed external conductor of a concentric cable shall be protected by a suitable switchgear by its owner.
- 15. Identification of earthed and earthed neutral conductors and position of switches and switchgear therein. Where the conductors include an earthed conductor of a two-wire system or an earthed neutral conductor of a multi-wire system or a conductor which is to be connected thereto, the following conditions shall be complied with:-
  - (i) an indication of a permanent nature shall be provided by the owner of the earthed or earthed neutral conductor, or the conductor which is to be connected thereto, to enable such conductor to be distinguished from any live conductor and such indication shall be provided-
    - (a) where the earthed or earthed neutral conductor is the property of the supplier, at or near the point of commencement of supply;

- (b) where a conductor forming part of a consumer's system is to be connected to the supplier's earthed or earthed neutral conductor, at the point where such connection is to be made;
- (c) in all other cases, at a point corresponding to the point of commencement of supply or at such other points as may be approved by an Electrical Inspector.
- (ii) no cut-out, link or switch other than a linked switch arranged to operate simultaneously on the earthed or earthed neutral conductor and live conductors shall be inserted or remain inserted in any earthed or earthed neutral conductor of a two wire-system or in any earthed or earthed neutral conductor of a multi-wire system or in any conductor connected thereto.

Provided that the above requirement shall not apply in case of-

- (a) a link for testing purposes, or
- (b) a switch for use in controlling a generator or transformer.
- 16. Earthed terminal on consumer's premises.- (1) The supplier shall provide and maintain on the consumer's premises for the consumer's use, a suitable earthed terminal in an accessible position at or near the point of commencement of supply.

Provided that in the case of installation of voltage exceeding 250 V the consumer shall, in addition to the aforementioned earthing arrangement, provide his own earthing system with an independent electrode.

Provided further that the supplier may not provide any earthed terminal in the case of installations already connected to his system on or before the date to be specified by the State Government in this behalf if he is satisfied that the consumer's earthing arrangement is efficient.

- (2) The consumer shall take all reasonable precautions to prevent mechanical damage to the earthed terminal and its lead belonging to the supplier.
- (3) The supplier may recover from the consumer the cost of installation on the basis of schedule of charges published by him in advance and where such schedule of charges is not published, the procedure laid down, in regulation 63 shall apply.

Explanation. For the purposes of sub-regulation (1), the expression "point of commencement of supply of electricity" shall mean the point at the incoming terminal of the switchgear installed by the consumer.

- 17. Accessibility of bare conductors. Where bare conductors are used in a building, the owner of such conductors shall,-
  - (a) ensure that they are inaccessible;

- (b) provide in readily accessible position switches for rendering them dead whenever necessary; and
- (c) take such other safety measures as are specified in the relevant Indian Standards.
- 18. Danger Notices.- The owner of every installation of voltage exceeding 250 V shall affix permanently in a conspicious position a danger notice in Hindi or English and the local language of the District, with a sign of skull and bones of a design as per IS -2551 on-
  - (a) every motor, generator, transformer and other electrical plant and equipment together with apparatus used for controlling or regulating the same;
  - (b) all supports of overhead lines of voltage exceeding 650 V which can be easily climbed upon without the aid of ladder or special appliances;
  - (c) luminous tube sign requiring supply, X-ray and similar high frequency installations of voltage exceeding 650 V but not exceeding 33 kV:

Provided that where it is not possible to affix such notices on any generator, motor, transformer or other apparatus, they shall be affixed as near as possible thereto, or the word 'danger' and the voltage of the apparatus concerned shall be permanently painted on it:

Provided further that where the generator, motor, transformer or other apparatus is within an enclosure one notice affixed to the said enclosure shall be sufficient for the purposes of this regulation.

Explanation- For the purpose of clause (b) rails, tubular poles, wooden supports, reinforced cement concrete poles without steps, I-sections and channels, shall be deemed as supports which cannot be easily climbed upon

- 19. Handling of electric supply lines and apparatus.- (1) Before any conductor or apparatus is handled, adequate precautions shall be taken, by earthing or other suitable means, to discharge electrically such conductor or apparatus, and any adjacent conductor or apparatus if there is danger therefrom, and to prevent any conductor or apparatus from being accidentally or inadvertently electrically charged when persons are working thereon.
  - (2) Every person who is working on an electric supply line or apparatus or both shall be provided with tools and devices such as gloves, rubber shoes, safety belts, ladders, earthing devices, helmets, line testers, hand lines and the like for protecting him from mechanical and electrical injury and such tools and devices shall always be maintained in sound and efficient working condition.
  - (3) No person shall work on any live electric supply line or apparatus and no person shall assist such person on such work, unless he is designated in that behalf, and takes the safety precautions given in Schedule-III.

- (4) Every telecommunication line on supports carrying a line of voltage exceeding 650 V but not exceeding 33 kV shall, for the purpose of working thereon, be deemed to be a line of voltage exceeding 650 V.
- (5) All non-current carrying metal parts of switchgear and control panels shall be properly earthed and insulating floors or mat conforming to IS-15652: 2006, of appropriate voltage level shall be provided in front of the panels for the safety of operating personnel.
- (6) All panels shall be painted with the description of its identification at front and at the rear.
- 20. Supply to vehicles and cranes.- Every person owning a vehicle, travelling crane, or the like to which electricity is supplied from an external source shall ensure that it is efficiently controlled by a suitable switch enabling all voltage to be cut off in one operation and, where such vehicle, travelling crane or the like runs on metal rails, the owner shall ensure that the rails are electrically continuous and earthed.
- 21. Cables for portable or transportable apparatus.- (1) Flexible cables shall not be used for portable or transportable motors, generators, transformers, rectifiers, electric drills, electric sprayers, welding sets or any other portable or transportable apparatus unless they are heavily insulated and adequately protected from mechanical injury.
  - (2) Where the protection is by means of metallic covering, the covering shall be in metallic connection with the frame of any such apparatus and earthed.
  - (3) The cables shall be three core type and four core type for portable and transportable apparatus working on single phase and three phase supply respectively and the wire meant to be used for ground connection shall be easily identifiable.
- 22. Cables protected by bituminous materials.- (1) Where the supplier or the owner has brought into use an electric supply line, other than an overhead line, which is not completely enclosed in a continuous metallic covering connected with earth and is insulated or protected in situ by composition or material of a bituminous character,-
  - (i) any pipe, conduit, or the like into which such electric supply line may have been drawn or placed shall, unless other arrangements are approved by the Electrical Inspector in any particular case, be effectively sealed at its point of entry into any street box so as to prevent any flow of gas to or from the street box, and;
  - (ii) such electric supply line shall be periodically inspected and tested where accessible, and the result of each such inspection and test shall be duly recorded by the supplier or the owner.
  - (2) The supplier or the owner after the coming into force of these regulations, shall not bring into use any further electric supply line as aforesaid which is insulated or

protected in situ by any composition or material known to be liable to produce noxious or explosive gases on excessive heating.

- 23. Street boxes.- (1) Street boxes shall not contain gas pipes, and precautions shall be taken to prevent, as far as reasonably possible, any influx of water or gas.
  - (2) Where electric supply lines forming part of different systems pass through the same street box, they shall be readily distinguishable from one another and all electric supply lines of voltage exceeding 650 V at or in street boxes shall be adequately supported and protected so as to prevent risk of damage to or danger from adjacent electric supply lines.
  - (3) All street boxes shall be regularly inspected for the purpose of detecting the presence of gas and if any influx or accumulation is discovered, the owner shall give immediate notice to any authority or company who have gas mains in the neighbourhood of the street box and in cases where a street box is large enough to admit the entrance of a person after the electric supply lines or apparatus therein have been placed in position, ample provision shall be made-
    - (i) to ensure that any gas which may by accident have obtained access to the box shall escape before a person is allowed to enter; and
    - (ii) for the prevention of danger from sparking.
  - (4) The owners of all street boxes or pillars containing circuits or apparatus shall ensure that their covers and doors are kept closed and locked and are so provided that they can be opened only by means of a key or a special appliance.
- 24. Distinction of different circuits.- The owner of every generating station, substation, junction-box or pillar in which there are any circuits or apparatus, whether intended for operation at different voltages or at the same voltage, shall ensure by means of indication of a permanent nature that the respective circuits are readily distinguishable from one another.
- 25. Distinction of the installations having more than one feed. The owner of every installation including sub-station, double pole structure, four pole structure or any other structure having more than one feed, shall ensure by means of indication of a permanent nature, that the installation is readily distinguishable from other installations
- 26. Accidental charging.- (1) The owners of all circuits and apparatus shall so arrange them that there shall be no danger of any part thereof becoming accidentally charged to any voltage beyond the limits of voltage for which they are intended.
  - (2) Where alternating current and direct current circuits are installed on the same box or support, they shall be so arranged and protected that they shall not come into contact with each other when live.
- 27. Provisions applicable to protective equipment.- (1) Fire buckets filled with clean dry sand and ready for immediate use for extinguishing fires, in addition to fire extinguishers suitable for dealing with fires, shall be conspicuously marked

and kept in all generating stations, enclosed sub-stations and switching-stations in convenient location.

- (2) The fire extinguishers shall be tested for satisfactory operation as per relevant Indian Standard at least once a year and record of such tests shall be maintained.
- (3) First-aid boxes or cupboards conspicuously marked and equipped with such contents as the State Government may specify, shall be provided and maintained in every generating station, enclosed sub-station, enclosed switching station and in vehicles used for maintenance of lines so as to be readily accessible during all working hours and all such boxes and cupboards shall, except in the case of unattended sub-stations and switching stations, be kept in charge of responsible persons who are trained in first-aid treatment and one of such persons shall be available during working hours.
  - (4) Two or more gas masks shall be provided conspicuously and installed and maintained at accessible places in every generating station with capacity of 5 MW and above and enclosed sub-station with transformation capacity of 5 MVA and above for use in the event of fire or smoke:

Provided that where more than one generator with capacity of 5 MW and above is installed in a power station, each generator shall be provided with at least two separate gas masks in an accessible and conspicuous place:

Provided further that adequate number of gas masks each be provided by the owner at every generating station and enlosed sub-station with capacity less than 5 MW and 5 MVA respectively.

- 28. Display of instructions for resuscitation of persons suffering from electric shock.— (1) Instructions, in English or Hindi and the local language of the District and where Hindi is the local language, in English and Hindi for the resuscitation of persons suffering from electric shock, shall be affixed by the owner in a conspicuous place in every generating station, enclosed sub-station, enclosed switching station, mines and in every factory as defined in clause (m) of section 2 of the Factory Act, 1948 (63 of 1948) in which electricity is used and in such other premises where electricity is used as the Electrical Inspector may, by notice in writing served on the owner, direct.
  - (2) The owner of every generating station, enclosed sub-station, enclosed switching station and every factory or other premises to which these regulations apply, shall ensure that all designated persons employed by him are acquainted with and are competent to apply the instructions referred to in sub-regulation (1).
  - (3) In every manned generating station, sub-station or switching station of voltage exceeding 650 V, an artificial respirator shall be provided and kept in good working condition.
- 29. Precautions to be adopted by consumers, owners, occupiers, electrical contractors, electrical workmen and suppliers.— (1) No electrical installation work, including additions, alterations, repairs and adjustments to existing installations, except such replacement of lamps, fans, fuses, switches, domestic

appliances of voltage not exceeding 250V and fittings as in no way alters its capacity or character, shall be carried out upon the premises of or on behalf of any consumer, supplier, owner or occupier for the purpose of supply to such consumer, supplier, owner or occupier except by an electrical contractor licensed in this behalf by the State Government and under the direct supervision of a person holding a certificate of competency and by a person holding a permit issued or recognised by the State Government.

Provided that in the case of works executed for or on behalf of the Central Government and in the case of installations in mines, oil fields and railways, the Central Government and in other cases the State Government, may, by notification in the Official Gazette, exempt on such conditions as it may impose, any such work described therein either generally or in the case of any specified class of consumers, suppliers, owners or occupiers.

- (2) No electrical installation work which has been carried out in contravention of sub-regulation (i) shall either be energised or connected to the works of any supplier.
- 30. Periodical inspection and testing of installations. (1) Where an installation is already connected to the supply system of the supplier or trader, every such installation shall be periodically inspected and tested at intervals not exceeding five years either by the Electrical Inspector or by the supplier as may be directed by the State Government in this behalf or in the case of installations belonging to, or under the control of the Central Government, and in the case of installation in mines, oilfields and railways, by the Central Government.

8 25 C 2

- (2) The periodical inspection and testing of installations of voltage above 650 V belonging to the supplier, shall also be carried out at intervals not exceeding five years by the Electrical Inspector;
- (3) Where the supplier is directed by the Central or the State Government, as the case may be, to inspect and test the installation, he shall report on the condition of the installation to the consumer concerned in the Forms I, II and III as specified in Schedule-IV and shall submit a copy of such report to the Electrical Inspector;
- (4) The Electrical Inspector may, on receipt of such report, accept the report submitted by the supplier or record variations as the circumstances of each case may require and may recommend that the defects may be ractified as per report;
- (5) In the event of the failure of the owner of any installation to rectify the defects in his installation pointed out by the Electrical Inspector in his report and within the time indicated therein, such installation shall be liable to be disconnected under the directions of the Electrical Inspector after serving the owner of such installation with a notice for not less than forty eight hours.

Provided that the installation shall not be disconnected in case an appeal is made under sub-rule (1) of rule (8) of "Qualifications, Powers and Functions of Chief Electrical Inspector and Electrical Inspectors issued by Central Government vide GSR 481 (E) dated 17.08.2006 and the appellate authority has stayed the orders of disconnection.

#### Chapter VI

# Safety provisions for electrical installations and apparatus of voltage exceeding 650 volts

- 43. Approval by Electrical Inspector. (1) Voltage above which electrical installations will be required to be inspected by the Electrical Inspector before commencement of supply or recommencement after shutdown for six months and above shall be as per the notification to be issued by the Appropriate Government, under clause (x) of sub-section (2) of section 176 and sub-section (1) of section 162 of the Act.
  - (2) Before making an application to the Electrical Inspector for permission to commence or recommence supply after an installation has been disconnected for six months and above at voltage exceeding 650 V to any person, the supplier shall ensure that electric supply lines or apparatus of voltage exceeding 650 V belonging to him are placed in position, properly joined and duly completed and examined and the supply of electricity shall not be commenced by the supplier for installations of voltage needing inspection under these regulations unless the provisions of regulations 12 to 29, 33 to 35, 44 to 51 and 55 to 77 have been complied with and the approval in writing of the Electrical Inspector has been obtained by him:

Provided that the supplier may energise the aforesaid electric supply lines or apparatus for the purpose of tests specified in regulation 46.

(3) The owner of any installation of voltage exceeding 650 V shall, before making application to the Electrical Inspector for approval of his installation or additions thereto, test every circuit of voltage exceeding 650 V or additions thereto, other than an overhead line, and satisfy himself that they withstand the application of the testing voltage set out in sub-regulation (1) of regulation 46 and shall duly record the results of such tests and forward them to the Electrical Inspector:

Provided that an Electrical Inspector may direct such owner to carry out such tests as he deems necessary or accept the manufacturer's certified tests in respect of any particular apparatus in place of the tests required by this regulation

- (4) The owner of any installation of voltage exceeding 650 V who makes any addition or alteration to his installation shall not connect to the supply his apparatus or electric supply lines, comprising the said alterations or additions unless and until such alteration or addition has been approved in writing by the Electrical Inspector.
- 44. Use of electricity at voltage exceeding 650 Volts. (1) The Electrical Inspector shall not authorise the supplier to commence supply or where the supply has been discontinued for a period of six months and above, to recommence the supply at voltage exceeding 650 V to any consumer unless-
  - (i) all conductors and apparatus situated on the premises of the consumer are so placed as to be inaccessible except to a designated person

and Salation

and all operations in connection with the said conductors and apparatus are carried out by a designated person;

(ii) the consumer has provided and agrees to maintain a separate building or a locked weather proof and fire proof enclosure of agreed design and location, to which the supplier at all times shall have access for the purpose of housing his apparatus and metering equipment, or where the provision for a separate building or enclosure is impracticable, the consumer has segregated the aforesaid apparatus of the supplier from any other part of his own apparatus:

Provided that such segregation shall be by the provision of fire proof walls, if the Electrical Inspector considers it to be necessary:

Provided further that in the case of an outdoor installation the consumer shall suitably segregate the aforesaid apparatus belonging to the · site of a problem supplier from his own; 30 40499 1 100

- (iii) all pole type sub-stations are constructed and maintained in accordance with regulation 50.
- (2) The owner shall observe the following conditions, where electricity at voltage exceeding 650 V is supplied, converted, transformed or used,
  - he shall maintain safety clearances for electrical apparatus as per Bureau of Indian Standard specification so that sufficient space is available for easy operation and maintenance without any hazard to the operating and maintenance personnel working near the equipment and for ensuring adequate ventilation;
  - (ii) he shall not allow any encroachment below such installation:

Provided that where the Electrical Inspector comes across any such encroachment, he shall direct the owner to remove such encroachments;

- (iii) the minimum safety working clearances specified in Schedule-VII shall be maintained for the bare conductors or live parts of any apparatus in outdoor sub-stations excluding overhead lines of installations of voltage exceeding 650 V;
- (iv) he shall ensure that the windings of motors or other apparatus within reach from any position in which a person may require to be, are suitably 27 February 1981 protected so as to prevent danger; eren of men or .
- (v) he shall ensure that where a transformer or transformers are used, suitable provision shall be made, either by connecting with earth, a point of the circuit at the lower voltage or otherwise, to guard against danger by reason of the said circuit becoming accidentally charged above its normal voltage by leakage from or contact with the circuit at the higher voltage;

- (vi) a sub-station or a switching station with apparatus having more than 2000 litres of oil shall not be located in the basement where proper oil draining arrangement cannot be provided;
- (vii) where a sub-station or a switching station with apparatus having more than 2000 litres of oil is installed, whether indoor or outdoors, he shall take the following measures, namely:-
  - (a) the baffle walls of four hours fire rating shall be provided between the apparatus,-
    - (i) where there is a single phase transformer banks in the switch-yards of generating stations and sub-stations;
    - (ii) on the consumer premises;
    - (iii) where adequate clearance between the units is not available.
  - (b) provisions shall be made for suitable oil soakpit and where use of more than 9000 litres of oil in any one oil tank, receptacle or chamber is involved, provision shall be made for the draining away or removal of any oil which may leak or escape from the tank, receptacle or chamber containing the same, and special precautions shall be taken to prevent the spread of any fire resulting from the ignition of the oil from any cause and adequate provision shall be made for extinguishing any fire which may occur;
  - (c) spare oil shall not be stored in the vicinity of any oil filled equipment in any such sub-station or switching station;
  - (d) all the transformers and switchgears shall be maintained in accordance with the maintenance schedules prepared in accordance with the relevant codes of practice of Bureau of Indian Standards;
  - (e) dry type of transformers only shall be used for installations inside the residential and commercial buildings;
  - (viii) without prejudice to the above measures, he shall take adequate fire protection arrangement for quenching the fire in the apparatus;
- (ix) he shall ensure that the transformers of 10 MVA and above rating or in case of oil filled transformers with oil capacity of more than 2000 liters are provided with fire fighting system as per IS 3034: 1993 or with Nitrogen Injection Fire Protection system;
  - (x) where it is necessary to locate the sub-station, or switching station in the basement, he shall take the following measures, namely:-

- (a) the room shall necessarily be in the first basement at the periphery of the basement;
- (b) the entrances to the room shall be provided with fire resisting doors of 2 hour fire rating and the door shall always be kept closed and a notice of this effect shall be affixed on outer side of the door;
- (c) a curb (sill) of a suitable height shall be provided at the entrance in order to prevent the flow of oil from a ruptured transformer into other parts of the basement;
- (d) direct access to the transformer room shall be provided from outside and the surrounding walls shall be lined with fire bricks;
- (e) the cables to primary side and secondary side shall have sealing at all floors and wall opening of atleast two hours rating;
- (f) fire Retardent Low Smoke (FRLS) cable of two hours rating shall be used.
- (xi) he shall ensure that oil filled transformers installed indoors in other than residential or commercial buildings are placed at the ground floor or not below the first basement;
- (xii) he shall ensure that cable trenches inside the sub-stations and switching stations containing cables are filled with sand, pebbles or similar non-inflammable materials or completely covered with non-inflammable slabs:
- (xiii) he shall ensure that unless the conditions are such that all the conductors and apparatus may be made dead at the same time for the purpose of cleaning or for other work, the said conductors and apparatus shall be so arranged that these may be made dead in sections, and that work on any such section may be carried on by a designated person without danger;
- (xiv) only persons designated under sub-regulation (1) of regulation 3, shall carry out the work on live lines and apparatus.
- (3) All apparatus shall be protected against lightning and apparatus exceeding 220 kV shall also be protected against switching over voltages.
- (4) The equipment used for protection and switching shall be adequately coordinated with the protected apparatus to ensure safe operation and to maintain the stability of the inter-connected units of the power system.
- (5) The minimum clearances specified in Schedule-VIII shall be maintained for bare conductors or live parts of any apparatus in outdoor sub-stations, excluding overhead lines of High Voltage Direct Current installations.

- (6) There shall not be tapping of another transmission line from the main line for 66 kV and above class of lines.
- 45. Inter-locks and protection for use of electricity at voltage exceeding 650 Volts.- (1) The owner shall ensure the following, namley:-
  - (i) isolators and the controlling circuit breakers shall be inter-locked so
    that the isolators cannot be operated unless the corresponding breaker is in
    open position;
    - (ii) isolators and the corresponding earthing switches shall be interlocked so that no earthing switch can be closed unless and until the corresponding isolator is in open position;
    - (iii) where two or more supplies are not intended to be operated in parallel, the respective circuit breakers or linked switches controlling the supplies shall be inter-locked to prevent possibility of any inadvertent paralleling or feedback;
    - (iv) when two or more transformers are operated in parallel, the system shall be so arranged as to trip the secondary breaker of a transformer in case the primary breaker of that transformer trips;
    - (v) all gates or doors which give access to live parts of an installation shall be inter-locked in such a way that these cannot be opened unless the live parts are made dead and proper discharging and earthing of these parts should be ensured before any person comes in close proximity of such parts;
  - (vi) where two or more generators operate in parallel and neutral switching is adopted, inter-lock shall be provided to ensure that generator breaker cannot be closed unless one of the neutrals is connected to the earthing system.
  - (2) The following protection shall be provided in all systems and circuits to automatically disconnect the supply under abnormal conditions, namly:-
  - (i) over current protection to disconnect the supply automatically if the rated current of the equipment, cable or supply line is exceeded for a time which the equipment, cable or supply line is not designed to withstand;
    - (ii) earth fault or earth leakage protection to disconnect the supply automatically if the earth fault current exceeds the limit of current for keeping the contact potential within the reasonable values;
  - (iii) gas pressure type and winding and oil temperature protection to give alarm and tripping shall be provided on all transformers of ratings 1000 KVA and above;
    - (iv) transformers of capacity 10 MVA and above shall be protected against incipient faults by differential protection;

- (v) all generators with rating of 100 KVA and above shall be protected against earth fault or leakage;
- (vi) all generators of rating 1000 KVA and above shall be protected against faults within the generator winding using restricted earth fault protection or differential protection or by both;
- (vii) high speed bus bar differential protection along with local breaker back up protection shall be commissioned and shall always be available at all 132 kV and above voltage sub-stations and switching stations and generating stations connected with the grid:

Provided that in respect of existing 132 kV sub-stations and switching stations having more than one incoming feeders, the high speed bus bar differential protection along with local breaker back up protection, shall be commissioned and shall always be available;

- (viii) every generating station and sub-station connected to the grid at 220 kV and above shall be provided with disturbance recording and event logging facilities and all such equipment shall be provided with time synchronization facility for global common time reference but wherever numerical relays with provision of recording fault data are installed, disturbance recorder and event logger may not be installed,
- (ix) distance protection and carrier communication protection shall be provided for all lines connecting to 400/220 kV substation.
- 46. Testing, Operation and Maintenance.- (1) Before approval is accorded by the Electrical Inspector under regulation 43 the manufacturer's test certificates shall, if required, be produced for all the routine tests as required under the relevant Indian Standards.
  - (2) No new apparatus, cable or supply line of voltage exceeding 650 Volts shall be commissioned unless such apparatus, cable or supply line are subjected to site tests as per relevant code of practice of the Bureau of Indian Standards.
  - (3) No apparatus, cable or supply line of voltage exceeding 650 V which has been kept disconnected, for a period of six months or more, from the system for alterations or repair, shall be connected to the system until such apparatus, cable or supply line are subjected to the relevant tests as per code of practice of Bureau of Indian Standards.
    - (4) Notwithstanding the provisions of this regulation, the Electrical Inspector may require certain tests to be carried out before or after charging the installations.
    - (5) All apparatus, cables and supply lines shall be maintained in healthy conditions and tests shall be carried out periodically as per the relevant code of practice of the Bureau of Indian Standards.

- (6) Records of all tests, trippings, maintenance works and repairs of all equipments cables and supply lines shall be duly kept in such a way that these records can be compared with earlier ones.
- (7) It shall be the responsibility of the owner of all installations of voltage exceeding 650 V to maintain and operate the installations in a condition free from danger and as recommended by the manufacturer or by the relevant codes of practice of the Bureau of Indian Standards.
- (8) Failures of transformers and reactors of 20 MVA or MVAR and higher capacity shall be reported by the consumer and the suppliers of electricity, within forty eight hours of the occurrence of the failure, to the Central Electricity Authority and the reasons for failure and measures to be taken to avoid recurrence of failure shall be sent to the Central Electricity Authority within one month of the occurrence in the format given in Schedule-IX.
- 47. Precautions to be taken against excess leakage in case of metal sheathed electric supply lines.— The following precautions shall be taken in case of electric supply lines other than overhead lines, for use at voltage exceeding 650 V; namely:-
  - (i) the conductors of the cable except the cable with thermoplastic insulation without any metallic screen or armour shall be enclosed in metal sheathing which shall be electrically continuous and connected with earth, and the conductivity of the metal sheathing shall be maintained and reasonable precautions taken where necessary to avoid corrosion of the sheathing;
  - (ii) the resistance of the earth connection with metallic sheath shall be kept low enough to permit the controlling circuit breaker or cut-out to operate in the event of any failure of insulation between the metallic sheath and the conductor.

Explanation- For the purpose of this regulation;

- (a) in the case of thermoplastic insulated and sheathed cables with metallic armour the metallic wire or tape armour, shall be considered as metal sheathing.
- (b) where an electric supply line as aforesaid has concentric cables and the external conductor is insulated from an outer metal sheathing and connected with earth, the external conductor may be regarded as the metal sheathing for the purposes of this regulation provided that the foregoing provisions as to conductivity are complied with.

12 5

- 48. Connection with earth for apparatus exceeding 650V.- (1) All non-current carrying metal parts associated with an installation of voltage exceeding 650 V shall be effectively earthed to a grounding system or mat which shall,-
  - (i) limit the touch and step potential to tolerable values;

- (ii) limit the ground potential rise to tolerable values so as to prevent danger due to transfer of potential through ground, earth wires, cable sheath, fences, pipe lines, etc.;
- (iii) maintain the resistance of the earth connection to such a value as to make operation of the protective device effective;
- (2) In the case of star connected system with earthed neutrals or delta connected system with earthed artificial neutral point,
  - (i) the neutral point of every generator and transformer shall be earthed by connecting it to the earthing system not by less than two separate and distinct connections:

Provided that the neutral point of a generator may be connected to the earthing system through an impedance to limit the fault current to the earth:

Provided further that in the case of multi-machine systems neutral switching may be resorted to, for limiting the injurious effect of harmonic current circulation in the system;

- (ii) the generator or transformer neutral shall be earthed through a suitable impedance where an appreciable harmonic current flowing in the neutral connection causes interference, with communication circuits;
  - (iii) in case of the delta connected system the neutral point shall be obtained by the insertion of a grounding transformer and current limiting resistance or impedance wherever considered necessary at the commencement of such a system.
- (3) In case of generating stations, sub-stations and industrial installations of voltage exceeding 33 kV, the system neutral earthing and protective frame earthing may be, if system design so warrants, integrated into common earthing grid provided the resistance to earth of combined mat does not cause the step and touch potential to exceed its permissible values.
- (4) Single phase systems of voltage exceeding 650 V shall be effectively earthed.
- (5) In the case of a system comprising electric supply lines having concentric cables, the external conductor shall be connected with earth.
- (6) Where a supplier proposes to connect with earth an existing system for use at voltage exceeding 650 V which has not hitherto been so connected with earth, he shall give not less than fourteen days notice in writing together with particulars of the proposed connection with earth to the telegraph-authority established under the Indian Telegraph Act, 1885 (13 of 1885).
- (7) Where the earthing lead and earth connection are used only in connection with earthing guards erected under overhead lines of voltage exceeding 650 V where they cross a telecommunication line or a railway line, and where such lines are equipped with earth leakage, the earth resistance shall not exceed twenty five

ohms and the project authorities shall obtain No Objection Certificate (NOC) from Railway Authorities and Power and Telecommunication Co-ordination Committee before energisation of the facilities.

- (3) Every earthing system belonging to either the supplier or the consumer shall be tested for its resistance to earth on a dry day during dry season not less than once a year and records of such tests shall be maintained and produced, if so required, before the Electrical Inspector.
- 49. General conditions as to transformation and control of electricity.—(1) Where electricity of voltage exceeding 650 V is transformed, converted, regulated or otherwise controlled in sub-stations or switching stations including outdoor—substations and outdoor switching stations to be transformed or in street boxes constructed underground, the following provisions shall be observed, namely:
  - (i) sub-stations and switching stations shall preferably be erected above ground, but where necessarily constructed underground due provisions for ventilation and drainage shall be made and any space housing switchgear shall not be used for storage of any materials especially inflammable and combustible materials or refuse;
  - (ii) outdoor sub-stations except pole type sub-stations and outdoor switching stations shall, unless the apparatus is completely enclosed in a metal covering connected with earth, the said apparatus also being connected with the system by armoured cables, be efficiently protected by fencing not less than 1.8 metres in height or other means so as to prevent access to the electric supply lines and apparatus therein by an undesignated person and the fencing of such area shall be earthed efficiently;
  - (iii) underground street boxes, other than sub-stations, which contain transformers shall not contain switches or other apparatus, and switches, cut-outs or other apparatus required for controlling or other purposes shall be fixed in separate receptacle above ground wherever practicable.
  - (2) Where electricity is 'transformed, suitable connection shall be made by connecting with earth a point of the system at the lower voltage and also to guard against danger by reason of the said system becoming accidentally charged above its normal voltage by leakage from a contact with the system at the higher voltage.
- 50. Pole type sub-stations.- Where platform type construction is used for a pole type sub-station and sufficient space for a person to stand on the platform is provided, a substantial hand rail shall be built around the said platform and if the hand rail is of metal, it shall be connected with earth:

Provided that in the case of pole type sub-station on wooden supports and wooden platform the metal hand-rail shall not be connected with earth.

51. Condensers. Suitable arrangement shall be made for immediate and automatic or manual discharge of every static condenser on disconnection of supply.

- 52. Supply to luminous tube sign installations of voltage exceeding 650 Volts but not exceeding 33 kV.- (1) Any person who proposes to use or who is using electricity for the purpose of operating a luminous tube sign installation, or who proposes to transform or is transforming electricity to a voltage exceeding 650 V but not exceeding 33 kV for any such purpose shall comply with the following conditions, namely:-.
  - (i) all live parts of the installation, including all apparatus and live conductors in the secondary circuit, but excluding the tubes except in the neighbourhood of their terminals, shall be inaccessible to undesignated persons and such parts shall be effectively screened;
  - (ii) irrespective of the method of obtaining the voltage of the circuit which feeds the luminous discharge tube sign, no part of any conductor of such circuit shall be in metallic connection, except in respect of its connection with earth, with any conductor of the supply system or with the primary winding of the transformer;
  - (iii) all live parts of an exterior installation shall be so disposed as to protect them against the effects of the weather and such installation shall be so arranged and separated from the surroundings as to limit, as far as possible, the spreading of fire;
  - (iv) the secondary circuit shall be permanently earthed at the transformer and the core of every transformer shall be earthed;
  - (v) where the conductors of the primary circuit are not in metallic connection with the supply conductors, one phase of such primary circuit shall be permanently earthed at the motor generator or convertor, or at the transformer and an earth leakage circuit breaker of sufficient rating shall be provided on the side of voltage not exceeding 250 V to detect the leakage in such luminous tube sign installations;
  - (vi) a sub-circuit which forms the primary circuit of a fixed luminous discharge tube sign installation shall be reserved solely for such purpose;
  - (vii) a separate primary final sub-circuit shall be provided for each transformer or each group of transformers having an aggregate input not exceeding 1,000 volt-amperes, of a fixed luminous discharge tube sign installation;
  - (viii) an interior installation shall be provided with suitable adjacent means for disconnecting all phases of the supply except the "neutral" in a 3-phase, 4-wire circuit;
  - (ix) for installations on the exterior of a building a suitable emergency fire-proof linked switch to operate on all phases except the neutral in a 3-phase, 4-wire circuit shall be provided and fixed in a conspicuous position at not more than 1.70 metres above the ground;

- (x) a special "caution" notice shall be affixed in a conspicuous place on the door of every enclosure of voltage exceeding 650 V but not exceeding 33 kV to the effect that the supply must be cut off before the enclosure is opened;
- (xi) where static condensers are used, they shall be installed on the load side of the fuses and the primary side of the transformers where the voltage does not exceed 250 V;
- (xii) where static condensers are used on primary side, provision shall be made for automatic or manual discharging of the condensers when the supply is cut off;
- (xiii) before using the static condensers or any interrupting device on the voltage exceeding 650 V, the executing agencies shall test and ensure that automatic discharging device is functional thereon.
- (2) The owner or user of any luminous tube sign or similar installation of voltage exceeding 650 V but not exceeding 33 kV shall not bring the same into use without giving to the Electrical Inspector not less than fourteen days notice in writing of his intention so to do.
- 53. Supply to electrode hoilers of voltage exceeding 650 Volt but not exceeding 33 kV.— (1) Where a system having a point connected with earth is used for supply of electricity to an electrode boiler of voltage exceeding 650 V which is also connected with earth, the owner or user of electrode boiler shall comply with the following conditions, namely:-
  - (i) the metal work of the electrode boiler shall be efficiently connected to the metal sheathing and metallic armouring, if any, of the electric supply line of voltage exceeding 650 V but not exceeding 33 kV whereby electricity is supplied to the electrode boiler;
  - (ii) the supply of electricity at voltage exceeding 650 V to the electrode boiler shall be controlled by a suitable circuit-breaker so set as to operate in the event of the phase currents becoming unbalanced to the extent of ten per cent of the rated current consumption of the electrode boiler under normal conditions of operation:

Provided that if in any case a higher setting is essential to ensure stability of operation of the electrode boiler, the setting may be increased so as not to exceed fifteen per cent of the rated current consumption of the electrode boiler under normal conditions of operation;

- (iif) an inverse time element device may be used in conjuction with the aforesaid circuit breaker to prevent the operation thereof unnecessarily on the occurrence of unbalanced phase currents of momentary or short duration;
- (iv) the supplier or owner shall serve a notice in writing on the telegraphauthority at least seven days prior to the date on which such supply of electricity is to be afforded specifying the location of every point, including

the earth connection of the electrode boiler, at which the system is connected with earth.

- (2) The owner or user of any electrode boiler of voltage exceeding 650 V shall not bring the same into use without giving the Electrical Inspector not less than fourteen days notice in writing of his intention so to do.
- 54. Supply to X-ray and high frequency installations.— (1) Any person, who proposes to use or who is using electricity for the purpose of operating an X-ray or similar high-frequency installation, other than portable units or shock-proof self contained and stationary units shall comply the following conditions, namely:-
  - (i) mechanical barriers shall be provided to prevent too close an approach to any parts of the X-ray apparatus of voltage exceeding 650 V but not exceeding 33 kV, except the X-ray tube and its leads, unless such parts of voltage exceeding 650 V but not exceeding 33 kV have been rendered shock proof by being shielded by earthed metal or adequate insulating material;
  - (ii) where generators operating at 300 kV peak or more are used, such generators shall be installed in rooms separate from those containing the other equipment and any step-up transformer employed shall be so installed and protected as to prevent danger;
  - (iii) a suitable switch shall be provided to control the circuit supplying a generator, and shall be so arranged as to be open except while the door of the room housing the generator is locked from the outside;
  - (iv) X-ray tubes used in therapy shall be mounted in an earthed metal enclosure;
  - (v) every X-ray machine shall be provided with a milliammeter or other suitable measuring instrument, readily visible from the control position and connected, if practicable, in the earthed lead, but guarded if connected in the lead of voltage exceeding 650 V but not exceeding 33 kV:

Provided that earth leakage circuit breaker of sufficient rating shall be provided on the side wherein voltage does not exceed 250 V to detect the leakage in such X-ray installations.

Explanation:- For the purpose of this regulation "shock proof", as applied to X-ray and high-frequency equipment, shall mean that such equipment is guarded with earthed metal so that no person may come into contact with any live part.

(2) (i) in the case of nonshock proof equipment, overhead conductors of voltage exceeding 650 V but not exceeding 33 kV, unless suitably guarded against personal contact, shall be adequately spaced and high voltage leads on tilting tables and fluroscopes shall be adequately insulated or so surrounded by barriers as to prevent inadvertent contact;

- (ii) the circuit of voltage not exceeding 250 V of the step up transformer shall contain a manually operated control device having overload protection, in addition to the over current device for circuit protection, and these devices shall have no exposed live parts and for diagnostic work there shall be an additional switch in the said circuit, which shall be of one of the following types:-
  - (a) a switch with a spring or other mechanism that will open automatically except while held close by the operator, or;
  - (b) a time switch which will open automatically after a definite period of time for which it has been set;
- (iii) if more than one piece of apparatus be operated from the same source of voltage exceeding 650 V, each shall be provided with a switch of voltage exceeding 650 V to give independent control;
- (iv) low frequency current-carrying parts of a machine of the quenchedgap or open gap type shall be so insulated or guarded that they cannot be touched during operation but the high frequency circuit-proper which delivers high-frequency current normally for the therapeutic purposes shall be exempt from such insulation;
- (v) all X-ray generators having capacitors shall have suitable means for discharging the capacitors manually;
- (vi) except in the case of self-contained units, all 200 kV peak or higher X-ray generators shall have a sphere gap installed in the system of voltage exceeding 650 V but not exceeding 33 kV adjusted so that it will break down on over voltage surges.
- (3) (i) all non-current carrying metal parts of tube stands, fluroscopes and other apparatus shall be properly earthed and insulating floors, mats or platforms shall be provided for operators in proximity to parts of voltage exceeding 650V unless such parts have been rendered shock proof;
  - (ii) where short wave therapy machines are used, the treatment tables and examining chairs shall be wholly non-metallic.
- (4) The owner of any X-ray installation or similar high frequency apparatus shall not bring the same into use without giving to the Electrical Inspector not less than fourteen days notice in writing of his intention to do so:

Provided that the aforesaid notice shall not be necessary in the case of shock-proof portable X-ray and high-frequency equipment which have been inspected before the commencement of their use and periodically thereafter.

#### Chapter VII

# Safety requirements for overhead lines, underground cables and generating stations

- 55. Material and strength.- (1) All conductors of overhead lines other than those specified in regulation 68 shall have a breaking strength of not less than 350 kg.
  - (2) Where the voltage does not exceed 250 V and the span is of less than fifteen metres and is drawn through the owner's or consumer's premises, a conductor having an actual breaking strength of not less than 150 kg may be used.
- 56. Joints.- (1) No conductor of an overhead line shall have more than one joint in a span and joints between conductors of overhead lines shall be mechanically and electrically secure under the conditions of operation.
  - (2) The ultimate strength and the electrical conductivity of the joint shall be as per relevant Indian Standards.
- 57. Maximum stresses and factors of safety.- (1) The load and permissible stresses on the structural members, conductors and ground wire of self supporting steel lattice towers for overhead transmission lines shall be in accordance with the specifications laid down, from time to time, by the Bureau of Indian Standards.
  - (2) Overhead lines not covered in sub-regulation (1) shall have the following minimum factors of safety, namely:-

factor	s of safety, namely.	_	1.5
(i)	for metal supports		7.7
	for mechanically processed concrete supports	-	2.0
(ii)	in the land concrete cumpatts	-	2.5
(iii)	for hand-moulded concrete supports		3.0
(iv)	for wood supports		5.0

- (3) The minimum factors of safety shall be based on such load as may cause failure of the support to perform its function, assuming that the foundation and other components of the structure are intact.
- (4) The load shall be equivalent to the yield point stress or the modulus of rupture, as the case may be, for supports subject to bending and vertical loads and the crippling load for supports used as strut.
- (5) The strength of the supports of the overhead lines in the direction of the line shall not be less than one-fourth of the strength required in the direction transverse to the line.
- (6) The minimum factor of safety for stay-wires, guard-wires or bearer-wires shall be 2.5 based on the ultimate tensile strength of the wire.
- (7) The minimum factor of safety for conductors shall be two, based on their ultimate tensile strength, in addition, the conductor's tension at 32° C, without external load, shall not exceed the following percentages of the ultimate tensile strength of the conductor:-

35 per cent Initial unloaded tension (i) 25 per cent (ii) Final unloaded tension Provided that for the conductors having a cross section of a generally triangular shape, such as conductors composed of 3-wires, the final unloaded tension at 32° C shall not exceed thirty per cent of the ultimate tensile strength of such conductor. (8) For the purpose of calculating the factors of safety in sub-regulation (2), the following conditions shall be observed, namely:the maximum wind pressure shall be as specified in the relevant Indian Standards; for cylindrical n dies the effective area shall be taken as full projected area exposed to wind pressure; and (iii) the maximum and minimum temperatures shall be such as specified in the relevant Indian Standards. (9) Notwithstanding anything contained in sub-regulation (2) to (8) in localities where overhead lines are liable to accumulations of ice or snow, the load and permissible stresses on the structural members, conductors and ground wire of self supporting steel lattice towers for overhead transmission lines shall be in accordance with the specifications laid down, from time to time, by the Bureau of Indian Standards or as specified by Appropriate Government, by order in writing. 58. Clearance above ground of the lowest conductor of overhead lines.- (1) No conductor of an overhead line, including service lines, erected across a street shall at any part thereof be at a height of less thanfor lines of voltage not exceeding 650 Volts -5.8 metres (i) for lines of voltage exceeding 650 Volts but (ii) 6.1 metres not exceeding 33 kV (2) No conductor of an overhead line, including service lines, erected along any street shall at any part thereof be at a height less thanfor lines of voltage not exceeding 650 Volts -5.5 metres (i) for lines of voltage exceeding 650 Volts but (ii) 5.8 metres not exceeding 33 kV

(3) No conductor of an overhead line including service lines, erected elsewhere

for lines of voltage exceeding 11,000 Volts -

4.6 metres

4.0 metrcs

5.2 metres

for lines of voltage upto and including

for lines of voltage upto and including

than along or across any street shall be at a height less than -

11,000 Volts, if insulated

but not exceeding 33 kV

11,000 Volts, if bare

(i)

(ii)

(iii)

(4) For lines of voltage exceeding 33 kV the clearance above ground shall not be less than 5.2 metres plus 0.3 metre for every 33,000 Volts or part thereof by which the voltage of the line exceeds 33,000 Volts;

Provided that the minimum clearance along or across any street shall not be less than 6.1 metres.

(5) For High Voltage Direct Current (HVDC) lines, the clearance above ground shall not be less than:-

Sl.No.	DC Voltage(kV)	Ground Clearance (mtrs.)
1.	100 kV	6.1
2.	200 kV	7.3
3.	300 kV	8.5
4.	400 kV	9.4
5.	500 kV	10.6
6.	600 kV	11.8
7.	800 kV	13.9

- (6) Ground clearances shall be as specified in schedule-X.
- 59. Clearance between conductors and trolley wires.— (1) No conductor of an overhead line crossing a tramway or trolley bus route using trolley wires shall have less than the following clearances above any trolley wire-

(i) lines of voltage not exceeding 650 Volts - 1.2 metres

Provided that where an insulated conductor suspended from a bearer wire crosses over a trolley wire the minimum clearance for such insulated conductor shall be 0.6 metre.

- (ii) lines of voltage exceeding 650 Volts 1.8 metres up to and including 11,000 Volts

  (iii) lines of voltage exceeding 11,000 Volts 2.5 metres but not exceeding 33,000 Volts

  (iv) lines of voltage exceeding 33 kV 3.0 metres
- (2) In any case of a crossing specified in sub-regulation (1), whoever lays his line later in time, shall provide the clearance between his own line and the line which will be crossed in accordance with the provisions of the said sub-regulation:

Provided that if the later entrant is the owner of the lower line and is not able to provide adequate clearance, he shall bear the cost for modification of the upper line so as to comply with this sub-regulation.

- 60. Clearance from buildings of lines of voltage and service lines not exceeding 650 Volts.- (1) An overhead line shall not cross over an existing building as far as possible and no building shall be constructed under an existing overhead line.
  - (2) Where an overhead line of voltage not exceeding 650 V passes above or adjacent to or terminates on any building, the following minimum clearances from any accessible point, on the basis of maximum sag, shall be observed, namely:-
    - (i) for any flat roof, open balcony, varandah roof and lean-to-roof-
      - (a) when the line passes above the building a vertical clearance of 2.5 metres from the highest point, and
      - (b) when the line passes adjacent to the building a horizontal clearance of 1.2 metres from the nearest point, and
    - (ii) for pitched roof-
      - (a) when the line passes above the building a vertical clearance of 2.5 metres immediately under the line, and
      - (b) when the line passes adjacent to the building a horizontal clearance of 1.2 metres.
    - (3) Any conductor so situated as to have a clearance less than that specified above shall be adequately insulated and shall be attached at suitable intervals to a bare carthed bearer wire having a breaking strength of not less than 350 kg.
    - (4) The horizontal clearance shall be measured when the line is at a maximum deflection from the vertical due to wind pressure.
    - (5) Vertical and horizontal clearances shall be as specified in schedule-X.

Explanation:- For the purpose of this regulation, the expression "building" shall be deemed to include any structure, whether permanent or temporary.

- 61. Clearances from buildings of lines of voltage exceeding 650 V.— (1) An overhead line shall not cross over an existing building as far as possible and no building shall be constructed under an existing overhead line.
  - (2) Where an overhead line of voltage exceeding 650 V passes above or adjacent to any building or part of a building it shall have on the basis of maximum sag a vertical clearance above the highest part of the building immediately under such line, of not less than-
    - (i) for lines of voltages exceeding 650 Volts 3.7 metres upto and including 33,000 Volts
    - (ii) for lines of voltages exceeding 33 kV
       3.7 metres plus 0.30 metre for every additional 33,000 Volts or part thereof.

(3) The horizontal clearance between the nearest conductor and any part of such building shall, on the basis of maximum deflection due to wind pressure, be not less than-

(ii) for lines of voltages exceeding 650 V - 1.2 metres upto and including 11,000 Volts

(ii) for lines of voltages exceeding 11,000 V - 2.0 metres and up to and including 33,000 V

(iii) for lines of voltages exceeding 33 kV - 2.0 metres plus 0.3 metre fore every additional 33kV or part thereof.

(4) For High Voltage Direct Current (HVDC) systems, vertical clearance and horizontal clearance, on the basis of maximum deflection due to wind pressure, from buildings shall be maintained as below:

Sl.No	DC Voltage (kV)	Vertical Clearance (mtrs.)	Horizontal Clearance (mtrs.)
1.	100 kV	4.6	2.9
2.	200 kV	5.8	4.1
3.	300 kV	7.0	5,3
4.	400 kV	7.9	6.2
5.	500 kV	9.1	7.4
6.	600 kV	10.3	8.6
7,	800 kV	12.4	10.7

(5) Vertical and horizontal clearances shall be as specified in schedule-X.

Explanation:- For the purpose of this regulation the expresssion "building" shall be deemed to include any structure, whether permanent or temporary.

62. Conductors at different voltages on same supports. Where conductors forming parts of systems at different voltages are erected on the same supports, the owner shall make adequate provision to guard against danger to linemen and others, from the lower voltage system being charged above its normal working voltage, by leakage from or contact with the higher voltage system and the methods of construction and the applicable minimum clearances between the conductors of the two systems shall be as specified in regulation 69 for lines crossing each other.

- 63. Erection or alteration of buildings, structures, flood banks and elevation of roads.- (1) If at any time subsequent to the erection of an overhead line, whether covered with insulating material or not, any person proposes to erect a new building or structure or flood bank or to raise any road level or to carry out any other type of work whether permanent or temporary or to make in or upon any building, or structure or flood bank or road, any permanent or temporary addition or alteration, he and the contractor whom he employs to carry out the erection, addition or alteration, shall, give intimation in writing of his intention to do so, to the supplier or owner and to the Electrical Inspector and shall furnish therewith a scale drawing showing the proposed building, structure, flood bank, road or any addition or alteration and scaffolding thereof required during the construction.
  - (2) On receipt of such intimation, the supplier or owner shall examine,-
    - (i) whether the line under reference was laid in acordance with the provisions of these regulations and any other law;
    - (ii) whether it is technically feasible;
    - (iii) whether it meets the requirement of Right of Way (ROW);
    - (iv) whether such person was liable to pay the cost of alteration of the overhead line and if so, send a notice without undue delay, to such person together with an estimate of the cost of the expenditure likely to be incurred to so alter the overhead line and require him to deposit, within thirty days of the receipt of the notice, with the supplier or owner, the amount of the estimated cost.
  - (3) If such person disputes the cost of alteration of the overhead line estimated by the supplier or owner or even the responsibility to pay such cost, the dispute may be referred to the Electrical Inspector whose decision thereof shall be final.
  - (4) The Electrical Inspector shall estimate the cost of alteration of overhead line on the following basis, namely:-
    - (i) the cost of material used on the alteration after crediting the depreciated cost of the material which shall be available from the existing line:
    - ! (ii) the wages of labour employed in affecting the alteration;
    - (iii) supervision charges to the extent of fifteen per cent of the wages mentioned in sub clause (ii); and charges incurred by the supplier or owner in complying with the provisions of section 67 of the Act, in respect of such alterations.
  - (5) Any addition or alteration to the building or structure shall be allowed only after the deposite of such estimated cost to the supplier or owner.
  - (6) No work upon such building, structure, flood bank, road and addition or alteration thereto shall be commenced or continued until the Electrical Inspector

has certified that the provisions of regulation 58, 60 and 61 should not be contravened either during or after the aforesaid construction:

Provided that the Electrical Inspector may, if he is satisfied that the overhead line has been so guarded as to secure the protection of persons or property from injury, certify that the work may be executed prior to the alteration of the overhead line or in the case of temporary addition or alteration, without alteration of the overhead line.

- (7) The supplier or owner shall, on receipt of such deposit, alter the overhead line in such a way that it does not contravene the provisions regulation 58, 60 and 61 either during or after such construction within two months from the date of such deposit or within such longer period as the Electrical Inspector may allow.
- 64. Transporting and storing of material near overhead lines.— (1) No rods, pipes or similar materials shall be taken below, or in the vicinity of, any bare overhead conductors or lines if these contravene the provisions of regulations 60 and 61 unless such materials are transported under the direct supervision of a person designated in this behalf by the owner of such overhead conductors or lines.
  - (2) No rods, pipes or other similar materials shall be brought within the flash over distance of bare live conductors or lines.
  - (3) No material or earth work or agricultural produce shall be dumped or stored, no trees grown below or in the vicinity of, bare overhead conductors, or lines to contravene the provision of regulations 60 and 61.
  - (4) No flammable material shall be stored under the electric supply line.
  - (5) No fire shall be allowed above underground cables.
  - (6) Firing of any material below electric lines shall be prohibited.
- 65. General clearances.— (1) For the purpose of computing the vertical clearance of an overhead line, the maximum sag of any conductor shall be calculated on the basis of the maximum sag in still air and the maximum temperature as specified under regulations 57 and computing any horizontal clearance of an overhead line the maximum deflection of any conductor shall be calculated on the basis of the wind pressure specified under regulations 57.
  - (2) No blasting for any purpose shall be done within 300 metres from the boundary of a sub-station or from the electric supply lines of voltage exceeding 650 V or tower structure thereof without the written permission of the owner of such sub-station or electric supply lines or tower structures and in case of mining lease hold area, without the written permission of the Inspector of Mines.
  - (3) No cutting of soil within ten meters from the tower structure of 132 kV and above voltage level shall be permitted without the written permission of the owner of tower structure.

- (4) No person shall construct brick kiln or other polluting units near the installations or transmission lines of 220 kV and above within a distance of 500 metres.
- 66. Routes proximity to aerodromes.- Overhead lines shall not be erected in the vicinity of aerodromes unless the Airport Authorities have approved in writing the route of the proposed lines as per relevant Indian Standards.
- 67. Maximum interval between supports. All conductors shall be attached to supports at intervals not exceeding the safe limits based on the ultimate tensile strength of the conductor and the factor of safety specified under regulations 57.

Provided that in the case of overhead lines carrying conductors of voltage not exceeding 650 V when erected in, over, along or across any street, the interval shall not, without the consent in writing of the Electrical Inspector, exceed 65 metres.

- 68: Conditions to apply where telecommunication lines and power lines are carried on same supports.— (1) Every overhead telecommunication line erected on supports carrying a power line shall consist of conductors each having a breaking strength of not less than 270 kg.
  - (2) Every telephone used on a telecommunication line erected on supports carrying a power line shall be suitably guarded against lightning and shall be protected by cut-outs.
  - (3) Where a telecommunication line is erected on supports carrying a power line of voltage exceeding 650 V, arrangement shall be made to safeguard any person against injury resulting from contact, leakage or induction between such power and telecommunication lines.
- 69. Lines crossing or approaching each other and lines crossing street and road.—
  Where an overhead line crosses or is in proximity to any telecommunication line, the owner of either the overhead line or the telecommunication line, whoever lays his line later, shall arrange to provide for protective devices or guarding arrangement and shall observe the following provisions, namely:-
  - (i) when it is intended to erect a telecommunication line or an overhead line which will cross or be in proximity to an overhead line or a telecommunication line, as the case may be, the person proposing to erect such line shall give one month's notice of his intention so to do along with the relevant details of protection and drawings to the owner of the existing line;
  - (ii) guarding shall be provided where lines of voltage not exceeding 33 kV cross a road or street;
  - (iii) where an overhead line crosses or is in proximity to another overhead line, guarding arrangements shall be provided so to guard against the possibility of their coming into contact with each other;

(iv) where an overhead line crosses another overhead line, clearances shall be as under:-

#### (Minimum clearances in metres between lines crossing each other)

SI. No	Nominal System Voltage	11-66 kV	110-132 kV	220 kV	400 kV	800 kV
1.	Low and Medium	2.44	3.05	4.58	5.49	7.94
2.	11-66 k <sub>,</sub> V	2.44	3.05	4.58	5.49	7.94
3.	110-132 kV	3.05	3.05	4.58	5.49	7.94
4.	220 kV	4.58	4.58	4.58	5.49	7.94
5.	400 kV	5.49	5.49	5.49	5.49	7.94
6:	800 kV	7.94	7.94	7.94	7.94	7.94

Provided that no guardings are required when line of voltage exceeding 33 kV crosses over another line of 250 V and above voltage or a road or a train subject to the condition that adequate clearances are provided between the lowest conductor of the line of voltage exceeding 33 kV and the top most conductor of the overhead line crossing underneath the line of voltage exceeding 33 kV and the clearances as stipulated in regulation 58 from the topmost surface of the road maintained;

(v) where an overhead direct current (DC) line crosses another overhead line, clearances shall be as under:-

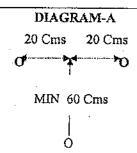
## (Minimum clearances in metres between AC and DC lines crossing each other)

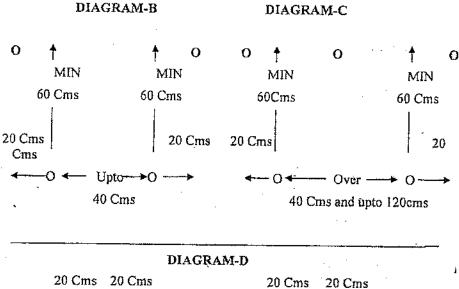
SI. No.	Sysytem Voltage AC/DC	100 kV DC	200 kV DC	300 kV DC	400 kV DC	500 kV DC	600 kV DC
1.	Low and Medium AC	3.05	4.71	5.32	6.04	6.79	7.54
2.	11-66 kV AC	3.05	4.71	5.32	6.04	6.79	7.54
3.	110-132 kV AC	3.05	4.71 .	5.32	6.04	6.79	7.54
4.	220 kV AC	4.58	4.71	5.32	6.04	6.79	7.54
5.	200 kV DC	4.71	4.71	5.32	6.04	6.79	7.54

						•	
5.	300 kV AC	5.32	5.32	5.32	6.04	6.79	7.54
7.	400 kV AC	5.49	5.49	5.49	6.04	6.79	7.54
8.	400 kV DC	6.04	6.04	6.04	6.04	6.79	7.54
9.	500 kV DC	6.79	6.79	6.79	6.79	6.79	7.54
10.	600 kV DC	7.54	7.54	7.54	7.54	7.54	7.54
11.	800 kV DC	7.94	7.94	7.94	7.94	7.94	7.94

- (vi) a person erecting or proposing to erect a line which may cross or be in proximity with an existing line, shall provide arrangements on his own line or require the owner of the other overhead line to provide guarding arrangements as referred to in clause (iii) and (iv);
- (vii) in all cases referred to in this regulation the expenses of providing the guarding arrangements or protective devices shall be borne by the person whose line was last erected;
- (viii) where two lines cross, the crossing shall be made as nearly at right angles as the nature of the case admits and as near the support of the line as practicable, and the support of the lower line shall not be erected below the upper line;
- (ix) the guarding arrangements shall ordinarily be carried out by the owner of the supports on which it is made and he shall be responsible for its efficient maintenace.
- 70. Guarding. (1) Where guarding is required under these regulations the following shall be observed, namely:-
  - (i) every guard-wire shall be connected with earth at each point at which its electrical continuity is broken;
  - (ii) every guard-wire shall have an actual breaking strength of not less than 635 kg and if made of iron or steel, shall be galvanised;
  - (iii) every guard-wire or cross-connected systems of guard-wires shall have sufficient current-carrying capacity to ensure them rendering dead, without risk of fusing of the guard-wire or wires, till the contact of any live wire has been removed.

- (2) In the case of a line crossing over a trolley wire the guarding shall be subjected to the following conditions, namely:
  - (i) where there is only one trolley-wire, two guard-wires shall be erected as in DIAGRAM-A;
  - (ii) where there are two trolley -wires and the distance between themdoes not exceed 40 cms, two guard-wires shall be erected as in DIAGRAM-B;
  - (iii) where there are two trolley wires and the distance between them exceeds 40 cms but does not exceed 1.2 metres, three guard-wires shall be crected as in DIAGRAM-C:
  - (iv) where there are two trolley-wires and the distance between them exceeds 1.2 metres, each trolley-wire shall be separately guarded as in DIAGRAM-D;
  - (v) the rise of trolley boom shall be so limited that when the trolley leaves the trolley-wire, it shall not foul the guard-wires; and
  - (vi) where a telegraph-line is liable to fall or be blown down upon an arm, stay-wire or span-wire and so slide-down upon a trolley-wire, guard hooks shall be provided to prevent such sliding.





 Service lines from overhead lines. No service-line of tapping shall be taken off an overhead line except at a point of support;

Provided that the number of tappings per conductor shall not be more than four in case of connections at voltage not exceeding 650 V.

- 72. Earthing.- (1) All metal supports and all reinforced and prestressed cement concrete supports of overhead lines and metallic fittings attached thereto, shall be either permanently and efficiently earthed by providing a continuous earth wire and securely fastening to each pole and connecting with earth ordinarily at three points in every km. with the spacing between the points being as nearly equidistant as possible or each support and the metallic fitting attached thereto shall be efficiently earthed.
  - (2) Metallic bearer wire used for supporting insulated wire of overhead service lines of voltage not exceeding 650 V shall be efficiently earthed or insulated.
  - (3) Each stay-wire shall be similarly earthed unless insulator has been placed in it at a height not less than 3.0 metres from the ground.
- 73. Safety and protective devices.- (1) Every overhead line which is not being suspended from a dead bearer wire, not being covered with insulating material and not being a trolley-wire, is erected over any part of a street or other public place

or in any factory or mine or on any consumer's premises shall be protected with earth gaurding for rendering the line electrically harmless in case it breaks.

- (2) An Electrical Inspector may, by notice in writing, require the owner of any such overhead line, wherever it may be erected, to protect it in the manner specified in sub-regulation (1).
- (3) The owner of every overhead line of voltage exceeding 650 V shall make adequate arrangements as per relevant Indian Standards to prevent undesignated persons from ascending any of the supports of such overhead lines which can be easily climbed upon without the help of a ladder or special appliances.

Explanation. For the purpose of this relgulation, rails, reinforced cement concrete poles and pre-stressed cement concrete poles without steps, tubular poles, wooden supports without steps, I-sections and channels' shall be deemed as supports which cannot be easily climbed upon.

- 74. Protection against lightning.- (1) The owner of every overhead line, sub-station or generating station which is exposed to lightning shall adopt efficient means for diverting to earth any electrical surges due to lightning which may result into injuries.
  - (2) The earthing lead for any lightning arrestor shall not pass through any iron or steel pipe, but shall be taken as directly as possible from the lightning arrestor without touching any metal part to a separate vertical ground electrode or junction of the earth mat already provided for the sub-station of voltage exceeding 650 V subject to the avoidance of bends wherever practicable.
- 75. Unused overhead lines. Where an overhead line ceases to be used as an electric supply line:
  - (i) the owner shall maintain it in a safe mechanical condition in accordance with regulation 57 or remove it.
  - (ii) the Electrical Inspector shall, by a notice in writing served on the owner, require him to maintain it in a safe mechanical condition or to remove it within thirty days of the receipt of the notice.
- 76. Laying of cables.- (1) No underground power cable of voltage exceeding 33 kV shall be laid without a minimum underground depth of 1.2 meters.
  - (2) No underground telecommunication cable shall be laid without a minimum separation distance of 0.6 meters to the underground power cable of voltage exceeding 33 kV.
- 77. Protection against electromagnetic interference. The owner of every overhead power line of voltage level 11 kV or higher shall submit proposal for obtaining Power Telecommunication Co-ordination Committee clearance to ensure safety of the personnel and telecom equipment.

Schedule-II

### Safety measures for operation and maintenance of transmission and distribution system

[See sub-regulation (3) of regulation (7)]

#### Part I

- (1). Duration and content of training shall be as specified below:
  - (i) Engineers and supervisors The time allocation and various components of the training course for engineers and supervisors who would be engaged on operation and maintenance of transmission system shall be as given in Part II of this Schedule.
    - (ii) Technicians The time allocation and various components of the training course for technicians who would assist the engineers and supervisors in operation and maintenance of transmission system shall be as given in Part III of this Schedule.
    - (iii) Engineers, Supervisors and Technicians The time allocation and various components of the training course for engineers, supervisors and Technicians in operation and maintenance of sub-transmission and distribution system shall be as given in Part IV, V and VI of this Scedule.
  - (iv) Refresher course The duration and contents of the refresher courses shall be determined jointly by the owner of the said system and training institute.
  - (v) Visits to factories. As part of practical training the trainees may be taken to factories manufacturing equipments used in transmission and distribution installations.
  - (vi) Performance of the trainee(s) The training institutes shall group the syllabus in modules for organising the training. The pass percentage in each module for theory and for project work shall be 50% whereas for on job training and for viva voce it shall be 75%. The sponsor(s) of the trainees may consider the institution of incentives and awards for excellent performance during the training and also for suitable action for sub-standard performance.
- (2). Creation of the Institute:
  - (i) The existing training institutes established for training of personnel engaged in operation and maintenance of generating stations and substations associated with generating stations can create additional facilities for training in transmission and distribution systems.
  - (ii) Guidelines for such institutes specified under Schedule-I (Item 2) under the heading "Facilities for Creation of training institute" shall also be applicable for institutes which would impart training in transmission and distribution systems.
- (3). Assessment forms for engineers and supervisors and for Technicians to assist the engineers and supervisors are given at Part XXVII of Schedule I.

#### Part II

## SYLLABUS FOR ENGINEERS AND SUPERVISORS FOR OPERATION AND MAINTENANCE OF TRANSMISSION SYSTEM

Item No.	Particulars	Number of Hours
_1	2	3
I.	General Introduction:	6
	(i) World Power Scenario	
	(ii) Growth of Power Industry in India	
	(iii) Generation Scenario in India	N
	(iv) Transmission and Distribution Scenario in India	
	(v) Role of Private Power Participants in India	
	(vi) Organisation/Power Sector set up	
	(vii) Introduction to Indian Standard specifications for	
	Electrical wiring (viii) Energy Conversation	
II.	Power Generation:	10
	(i) Types of generation: conventional and non-conventional; Thermal Power Plant: components/ equipments and their brief details and uses, features and characteristics of boiler, turbine, generator, excitation, etc. Brief operational aspects, captive power plants	. 18
	(ii) Hydro Power Plant: components/ equipments and their brief details; features and characteristics of turbine generator, excitation; etc. Brief operational aspects	
	(iii) Gas Power Plant: concept of open cycle and combined cycle; components, characteristics of gas turbines, brief operational aspects, captive power plants	
	(iv) Nuclear Power Plant: salient features	
	(v) Non-Conventional Energy: various sources, working principle, electricity generation	
	(vi) Co-generation, optimal mix of different types of generation, base load and peak load operation	
III.	Power Transmission:	30
	(1) HVAC and HVDC Transmission System	
	(i) Brief history of EHV transmission system in India	
	(ii) Tower types A, B, C, D and special towers	
	(iii) Conductors/Earthwire and their accessories, types, configuration, transposition, selection criteria	
	(iv) Insulators and hardware fittings: types, strength, details	
	(v) Right of way, CEA (Measures relating to Safety and Electric Supply) Regulations, 2010 and Acts, statutory clearances from other agencies, compensation, etc.	,
	<ul> <li>(vi) Surveying, route alignment, profiling, tower spotting</li> <li>(vii) Benching and soil classification, soil investigation and soil resistivity measurement.</li> </ul>	
	(viii) Tower design and testing, quality checks	

(ix) Tower erection hardware and accessories, fitting procedures, stringing, clearances, commissioning

- (x) Operation and Maintenance of Transmission Line: line patrolling, routine checks, filling log books, T & P, thermovision scanning, fault failure analysis, hot line maintenance, case studies
- (xi) Development of HVDC technology, economics, comparison with HVAC systems, principles of HVDC conversion, HVDC lines, HVDC sub-stations converters, reactive power considerations, HVDC system, operation and control, maintenance, AC and DC harmonics and filtering, protection system, insulation, coordination, emergencies and case studies.
- (xii) FACTS (Flexible AC Transmission System)

(2) Sub - Stations (765kV/400 kV/220kV/132kV)

- (i) Types: generation sub-station, grid sub-station, mobile sub-station, gas insulated sub-station, HVDC sub-station, indoor/outdoor, etc., general comparison
- (ii) General arrangement and layout of switchyard, switching schemes, single line diagram

(iii) Power Transformers and Reactors

- (a) Types: major components, constructional details, functions
- (b) Design and selection, specification and rating
- (c) Bushings, On Load Tap Changers (OLTC), Buchholz relay, conservator, breather, thermo syphon filter, indicators, etc.
- (d) Cooling arrangements methods of cooling, pumps, fans, radiators, etc.
- (e) Transformer tests
- (f) Introduction to relevant Indian Standards
- (iv)Switchgears and Introduction to relevant Indian Standard
  - (a) Circuit Breaker: types (MOCB, ABCB, VCB, SF<sub>o</sub>), constructional details, layout arrangement, connection to bus, design, selection parameters, ratings/ specifications, interlocks and introduction to relevant Indian Standard
  - (b) Isolator: types (Vertical, Horizontal, Pantography Breaks, constructional details, Earth switch, interlocks, design/selection, ratings/specifications
  - (c) Bus bar types, construction, supports, insulators, connectors, jumpers, safety clearances, design/selection, ratings/specifications
  - (d) CT/CVT/Lightning Arrestor/Lightning Mast: Types, constructional details, use, location, selection/design, ratings/specifications
  - (e) Power Line Carrier Communication (PLCC): principle, purpose, types of coupling and choice of components, use and operation of PLCC system, modules of PLCC panels, ratings/specifications

75

- (f) Meters. Indicators, and Recorders: types and functional description of all types of meters, indicators and recorders-Voltmeter, Ammeter, Frequency Meter, Wattmeter, Energy meter, Event logger (EL), Disturbance Recorder (DR), Fault Locator (FL), indicators and knowledge of relevant Indian Standard
- (g) Relays: types, functions, constructional details, selection, ratings/ specifications, testing and setting of relays and knowledge of relevant Indian Standard
- (h) Protection System Philosophy: types, design, protection schemes, tripping schemes, protection of transformers/reactors, motors, feeders, generator bus, etc.
- (v) Grounding: types of grounding, earth testing and treatment, earth mat design, step potential, touch potentials, transfer potentials, neutral grounding factor.

(vi) Auxiliary facilities

(a) DG set

- (b) Fire fighting system types of fire, extinguisher, Emulsifier system, deluge system, fire fighting system for transformer/reactor, oil storage system, control room, office building, etc.
- (c) Station Battery System

(d) LT supply

(e) Air Conditioning System

(f) Compressed Air System (service air system, instrument air system)

(vii) Control Room: layout, arrangement of equipments/panels, false ceiling and flooring, fire safety measures, Air-conditioning, Uninterrupted Power Supply (UPS), computer and its peripherals, lighting /emergency lighting

(viii) Cables: types, control cables, power cables, layout, trench/gallery arrangement, cable ratings, selection, and

cable termination and jointing.

(ix) Compensating devices: shunt reactor/capacitor, series reactor/ capacitor, static var compensators (SVC)

- (x)Sub-station operation: operational aspects of all equipments/systems, salient features and parameters, limiting values, control room operation, local/remote operation, operational guidelines/procedures, and synchronisation, grid operation, communication with RLDC/SLDC, etc., permit to work, line clear procedure, maintenance of log books, records, tripping reports, shift procedures, monitoring, duties /responsibilities of substation staff, interiocks and sequential operation, operational problems, operation under emergency, case studies.
- (xi) Sub-station Maintenance:
  - (a) Need, philosophy, types- routine, preventive, planned, predictive, break-down, emergency maintenance, comparisons, life expectancy curves

(bathtub curves), tools and tackles, testing instruments, safety devices, sampling equipments, test kits, visual checks, condition monitoring techniques, on-line maintenance, daily/weekly/monthly/quarterly/half yearly/annual maintenance of different equipments, planning the maintenance activities, preparation of maintenance estimates, budgeting for control, maintenance records, history

(b) spare parts management

- (c) Transformer and Reactor Maintenance-factors affecting the life of transformer/reactor, types of faults that can occur, reasons for breakdown, visual checks/ inspection/ preliminary testing of various components- oil sampling and testing, oil filtration, Dissolved Gas Analysis (DGA), maintenance Schedule, fault rectification, need for major overhaul and methods
- (d) Switchgear and Protection Maintenance: maintenance of CB, isolator, earthswitch, support insulators, CT/CVT, LA. Lightning Mast (LM), meters/ recorders, PLCC, protective relay maintenance, protection system maintenance
- (e) Maintenance of auxiliaries and other systemsbattery and charging system, DG set, air conditioning plant, compressed air system, fire fighting system, switchyard – lighting, control room, earth resistance testing, cables, compensating devices.
- (xii) Erection and commissioning of sub-station, Project Evaluation and Review Technique (PERT), Critical Path Method (CPM), charts, project monitoring, erection, precommissioning checks/tests, commissioning, synchronisation.
- (xiii) Civil works surveying, site selection, soil investigation, general layout and architectural drawing, switchyard foundation, cable trench design, oil pit, control room building, DG set building, Fire fighting system and AC system- design, design and construction of roads, drains, water supply pipe lines, fencing/compound wall.

3. Load Dispatch and Communication

 Load Dispatch Centres- functions, SLDC/RLDC, NLDC, pre-dispatch, during-dispatch, post dispatch functions

(ii) Supervisory Control and Data Acquisition (SCADA) System, RTU, front end computers, main computers, visual display units, mimic boards

(iii) Energy Management System-functions

- (iv) Load forecasting, generation scheduling, load management, load shedding
- (v) Hydro thermal scheduling
- (vi) Voltage/frequency control
- (vii) Reactive Power Management

18

- (viii) Grid Management problems/solutions
- (ix) Operational co-operation, import/export of energy, tole of tariff in system operation
- (x) Maintenance, on-line maintenance
- (xi) Grid disturbances- case studies
- (xii) Software tools

Communication System: types- PLCC, microwave, leased lines, fibre optics, satellite, V-SAT Communication, comparison, characteristics, modules, planning criteria, selection criteria, RTUs, modems, band rate, communication protocols, data exchange, system noise and interference, integrated communication system, O&M of communication system, protocol details, telemetry, tele-control and teleprotection.

#### IV. Commercial Aspects And Contracts

(1) Commercial Aspects

- Introduction to commercial aspects of power system/distribution system
- (ii) Tariff Structure, types, components, methods of working out, revenue realization
- (iii) Energy accounting, Availability Based Tariff (ABT), interutility tariff, commercial disputes and solutions
- (iv) Inventory planning and control, bill of materials, purchase procedures, standardization and codification of stores
- (v) Resource mobilisation through bonds/ debentures/shares.
- (vi) Cost Engineering, costing and control, estimation, estimates for providing service (LT/HT) connections, street lighting.
- (vii) Electricity Rules and Regulations, Enactment
- (viii) Budget types, budgeting procedure, appropriation, budget control.
- (ix) Accounting, auditing.

#### (2) Contracts

- (i) Contract basics, terminology
- (ii) Qualification- requirement, pre-qualification, bids, evaluation
- (iii) Notice Inviting Tender (NIT), Notice Inviting Quotation
- (iv) Preparation of bid documents, tendering/bidding
- (v) Bid opening, bid evaluation, award of contract, monitoring of contract.
- (vi) Contractual obligations/liquidation, guarantee /warranty
- (vii) Vendor qualification, development
- (viii) Contractual problems and solutions
- (ix) Revised cost estimation, justification for cost/time over-run, substitute items
- (x) Handing/taking over procedures, closing of contract
- (xi) Legal issues of contracts, arbitration

#### V. Management:

(i) Principles of management, leadership, effective

12

12

24

V1.

THE GAZETTE OF INDIA: EXTRAORDINARY communication, motivation, decision making, strategic management Management Information System (ii) (iii) Project Management (iv) Finance Management Construction Management (v) (vi) Materials Management (vii) Total Quality Management 6 System Planning and New Technologies: (1) System Planning Introduction to power system planning requirements and (i) methods Load forecasting and techniques (ii) (iii) Load flow studies for planning (iv) Preparation of feasibility report (FR), Detailed Project Report (DPR) Approval/clearance of projects (v) (2) New Technologies: Latest development in transmission system design, material, component, system, tariff, maintenance Latest developments in distribution system design, system, tariff, operation, components, meters, maintenance (iii) Latest developments in power system, communication, application of computers to power system. Total 207 Hours ≅ 7 Weeks VII. On Job Training: 3 Weeks (1) System Operation (On job) (A) Sub-Station (Generating/Grid/Distribution) Layout, equipment familiarisation different Details, functioning, specification and (ii) parameters of switchyard, control room, auxiliary system equipments Shift handing/taking over, logging of parameters, (iii) routine checks on equipments/ systems Operational aspects of equipments (iv) synchronization, grid operation, charging procedure Line/feeder connections, protection schemes, loading aspects, etc. Salient features and operational aspects of HVDC sub-(vi) station.

(B) Load Dispatch and Communication

Load Dispatch Contre (NLDC/RLDC/SLDC): set up, functioning

Supervisory Control and Data Acquisition (SCADA) and Energy Management System (EMS) functioning

(iii) Load forecasting

- (iv) Generation scheduling
- (v) Voltage and frequency control activities
- (vi) Communication system operation
- (vii) System Software
- (viii) Shift operation

#### (2) System Maintenance (On job)

3 Weeks

- (A) Sub-Station Maintenance
  - (i) Visual checks, routine, preventive, planned, break-down maintenance of equipments/system
  - (ii) Transformer, reactor, switchgear, relays, protection system and auxiliary facilities.
  - (iii) Maintenance schedules
  - (iv) Referring log books/history records for maintenance.
  - (v) Testing Lab facilities, testing and commissioning.
  - (vi) Procedure for permit to work/line clear.
  - (vii) Safety devices and practices.

#### (B) T&D Line/Cable Maintenance

- (i) Line patrolling, thermovision scanning, hot spots, hardware replacement procedure, T&P.
- (ii) Emergency Restoration System (ERS)
- (iii) Hot Line Maintenance.
- (iv) Industrial visits and evaluation

#### Part III

# SYLLABUS FOR TECHNICIANS TO ASSIST ENGINEERS AND SUPERVISORS IN OPERATION AND MAINTENANCE OF TRANSMISSION SYSTEM

Item No.	Particulars	Number of Hours
1	2,	3
Ĺ	General introduction:  (i) Functions of State Electricity Board/Utility  (ii) Introduction to Electricity Act, 2003, and CEA  (Measures relating to Safety and Electric Supply)  Regulations, 2010.	6
II	Substation and Equipments:  (i) Substations	12

- (a) Sub-stations, selection of site, clearances and control room
- (b) Sub-stations 33 kV to 765 kV
- (c) Selection of voltage level for sub-station and layouts
- (ii) Equipments:
  - (a) Control/relay panels and meters
  - (b) Switch gear, breakers
  - (c) Isolators
  - (d) Cables-types, construction and jointing
  - (e) Power capacitors
  - (i) Lightning arrestors
  - (g) CT, PT and carrier communication.

3747 Gl/10-42

		THE GAZETTE OF INDIA: EXTRAORDINARY	L- ·		=
30		1111 (7.00)	12		_
	III	Transformers (Power and Distribution)			
		(i) Types of transformers and parallel operations			
		(ii) Cooling and drying out of transformers			
	•	(iii) Testing of transformers			
		(iv) Maintenance of transformers			
		(v) Protection of transformers			
		(vi) Failures of transformers		_	
		(VI) Landious St. III	12	_	
	ΙV	Circuit Breakers, Isolators and Relays			
	•	4 1 1 1			
		C ! !! ! colrows			
		(ii) Types of circuit breakers (iii) Maintenance of circuit breakers			
		(iv) Relays - various types and functions			
		Cinalotovo			
		(v) Maintenance of isolators	6		
	٧	Storage Batteries:	<b>-</b>		
	•	Need, Functions, commissioning and maintenance			
		Meed, Editoriolis, Commission	3		
	VI	Fauthing!			
	* 1	Earthing: Sub-station earthing, equipment earthing and Consumer			
		earthing and procedure for improving quality of earth			
		resistance			
	* ***	Safety and fire fighting	6		
	VII	(1) Ca Faty			
		and their observation			
		(ii) List of safety equipment, then use and management thereof			
		(22) Dormit procedure			
		' hand and procedures to be			
		(iv) Self permit, permit on phone and procedures to observed			
		( ) Cleatric check and safety.			
		a state of the taken to be taken to 30010			•
		(vi) Causes of accident, precautions to be taken to distribute accidents while working.			
		accidents will be a second			
		(2) Fire fighting:			
		a t 1 1 1 at 170 C1988 (1) 101604 199 49 47			
		C Precautions to be taken to avoid life			
		- w 1			
		(ii) Fire righting equipments, their type and any periodical maintenance			
			4.5		
	6 3.777Y	-Transmission and Distribution (Line-Construction and	18		
	, AIII	Maintenance)			
		the second secon			
		ch contact of HT 11 Lines and service miles and			
		-tiles proposing such as road, fallway, fivel, oto.			
		and a state of materials and poles to mines and			
		time of materials			
		(iii) Pole erection, size of pit, concreting, pole			
,		alignment, etc.			
		andar			

ΙX

X

ΧI

4]	भारत का राजपत्र : असाधारण		
(iv) Types of stays insulator binding	s, their marking, grouting,	stay	
(v) Types of condu	ctors and their parameters suggested their parameters suggested to the control of		
	ing and clearances, anticlin	ibing	
(vii) Erection of trans			
(viii) Patrolling, line n power lines	neggering and commissioning	of	
(2) Line Maintenance			
(i) Fuse grading nec			
(ii) Patrolling, tree ct	ting and safe clearances	omne ·	•
attending to break			
(iv)Importance and dropout fuse set, (	maintenance of air-break sy dist, box etc.	vitch,	
	intenance - necessity and proc	edure	
(vi)Balancing of load	using tong tester		
(3) Service Connection, the	heft of energy	_	
(i) Types of se underground, Hig phase, Three phas	ervice connections (over gh Tension/ Low Tension, S	head, ingle	
(ii) Point of supply, earthing terminals	testing of Consumers' wiring	g and	
(iii)Materials require grading, undergrading,	ed for service connection, round cable connections (f	fuse eeder	•
pillar, mini pillar, (iv) Theft of energy,	junction box.) preventive measures, unauthor	orized	
extensions	ons and dealing with Cons		
problems	oin and doming with own		
Duties of staff			
Duties of staff, assisting and maintenance of record	supervisory an operating staff rds		6
Human Resource Develo	opment	•	9
(i) Personal develop (ii) Communication s (iii) Attitudinal training	skill and its importance		
		Total ≅	90 Hours Weeks
On Job Training, industr	ial visits and evaluation:	,	3 Weeks
(1) Study Visits - after:	introduction		
	V and 33 kV sub-station		
• • • • • • • • • • • • • • • • • • •	kV and 132 kV sub-station kV and 400 kV sub-station		
(iii) 3 <sup>rd</sup> visit : 220	HOMBIG-COS FACOT DIES FA		

_		
2)	Study	y and practicals
•	(i)	Measurement of current, voltage, power, energy,
		frequency and power factor
	(ii)	Testing and connection of relays
	(iii)	Study of Buchholz relays
	(iv)	Measurement of earth resistivity
	(v)	Meggering of installation and equipments
	(vi)	Study and maintenance of breathers
	(vii)	Study of "on load tap changer" for transformer
	(viii)	Study of line construction materials and hardware
	(ix)	Demonstration of conductor jointing
	(x)	Demonstration of cable jointing.
	(xi)	Study of various type of power fuses, control fuses,
	()	kitkat and horn gaps.
	(xii)	Use of safety equipments and practicals followed
	(····/	for permit on works
		*** F "

(xiii) First aid and fire fighting drills

#### Part IV

# SYLLABUS FOR ENGINEERS ENGAGED IN THE OPERATION AND MAINTENANCE OF SUB-TRANSMISSION AND DISTRIBUTION SYSTEM

Item No.	Particulars	Number of Hours
1	2	3
I	Overview of Power Sector Scenario:	3
1	(i) Growth of Power Industry in India	<del>-</del> .
	(ii) Organisation/ Power Sector set-up in India	-
	(iii) Electricity Distribution in India	
	(iv) Private Participation in Distribution	
	(v) Distribution Reforms in India.	
П	Regulatory Environment – Rules and Regulations:	3
**	(i) Electricity Act,2003 – Provisions relating to electricity	
	distribution	
	(ii) Role of Regulatory Commissions	
	(iii) CEA(Measures relating to Safety and Electric	
	Supply) Regulations, 2010 - Relating to electricity	
	distribution.	
	(iv) Energy Conservation Act	
Ш	Distribution planning and optimization:	30
	(i) Philosophy of distribution planning.	
	(ii) Acquaintance with software for distribution planning	
	and optimisation.	
	(iii) Operation of software.	
	(iv) Data entry formats and report generation.	
	(v) Case study.	
ΙV	Sub-transmission and Distribution Lines:	. 15
	(i) Supports-towers/ poles:	
	(a) Types and selection criteria	
	(b) Surveying and erection	
	• -	

- (ii) Line conductor/ cables:
  - (a) Classification
  - (b) Selection criteria
  - (c) Conductor stringing, jointing/binding, sagging and tensioning, clipping and jumpering

(d) Earthing arrangements

(iii) Cable – types, selection, cable trenches, cable routing and laying, cable jointing and junction box

(iv) Earth wire/ neutral wire, guarding, etc.

- (v) Selection and fixing of control devices, viz. Gang Operating Switches, fuses, isolators and earthing switches, lightning arrestors, and distribution box, etc.
- (vi) Installation of service lines.

(vii) Street Lighting - design and layout methods.

- (viii) Statutory clearances, viz. Environment and forest, local bodies, railway and telegraph crossings, river crossings, clearances under CEA (Measures relating to Safety and Electric Supply) Regulations, 2010, Acts.
- (ix) Line/ cable maintenance including hot line maintenance – line patrolling, inspection, periodicity, work permit, line clear and authorisation, erection of temporary earth and restoration of supply, maintenance T&P and safety devices, thermo vision scanning, hot spots, etc.

V Electric Sub-Stations (33 kV and below):

- Type, site selection, layout and civil Engineering requirements.
- (ii) Bus bar arrangement, sub-station equipment, viz. transformers, circuit breakers, etc.
- (iii) Auxiliary systems, viz. DG set, battery system and fire fighting system, etc.
- (iv) Control panel, meters, indicators and recorders and relays, etc.
- (v) Erection, testing and commissioning of equipments/systems
- (vi) Earthing of sub-stations equipments and soil testing

(vii) Transformer oil and its testing

(viii) Operation and maintenance of all equipments, protective relays and auxiliaries.

VI Metering Requirements:

- (i) Type of metering, viz. DT metering, feeder metering and Consumer metering.
- (ii) Regulations on installation of meters and technical standards
- (iii) Meter types, their settings and operation, testing and sealing.

(iv) Selection of meter and metering equipment

- (v) Familiarity with hardware (CMRI) and software for meter data download, analysis and detection of meter tampering
- (vi) Role of advanced metering system in controlling commercial losses

15

6

VII	Concept of Losses and Loss Reduction Measures:	9.
	(i) Concept of AT& C losses	
	(ii) Segregation of losses.	
	(iii) Technical loss reduction measures.	
	(iv) Reactive power management.	
	(v) Detection of thefts, tampering, unauthorized loads	
	(vi) Anti-theft measures and case studies	
	(vii) Commercial loss reduction measures.	
	(viii) Penalties under the Act for theft and misuse of	
	power.  (ix) Energy audit and accounting.	
	(x) Demand side management.	
VIII	Reliability Issues, Quality of Power Supply, Customer	6
. 4 111	Awareness and Satisfaction:	
	(i) Reliability and quality of power supply and	
	reliability indices.	•
	(ii) Causes and cures for breakdowns, tripping and	
	voltage and frequency fluctuation.	
	(iii) Creating customer awareness	
	(iv) Prompt attendance to faults.	
	(v) Overview of the Electricity Supply Codes of	
	Regulatory Commissions.	12
IX	IT Intervention:  (i) Familiarisation with distribution software	
	(i) Familiarisation with distribution software packages and latest software tools and use thereof for	
	billing and revenue realisation, GIS mapping and	
	Consumer indexing, inventory control, keeping track	
	of equipments failure rate, quick fault location,	
	attendance, staff salary, energy accountability and	
	MIS etc.	•
	and distribution	
	(ii) SCADA – RTU, communication and distribution automation.	
	(iii) Customer care and call centres.	•
	(III) Customer sale and the	•
Х	Rural Electrification:	9 -
. ^	(i) Optsourcing of distribution activities, appointment of	
	(i) Outsourcing of distribution activities, appointment of franchisees and self load management by villagers	
	and Gram Panchayats	
	(ii) Maintenance of complaint centres and fault removal,	
	etc., by village Panchayats etc.	
•	(iii) Separation of rural and urban supply system	
	(iv) Fixation of responsibility for energy receipt and	
	supply balance.	
	(v) Rajiv Gandhi Grameen Vidyutikaran Yojana.	
	(vi) Distributed generation.	0
XJ	Project Management: Contracts:	9
217	(i) Contract basics and terminology	
	(ii) Oualification - requirement, pre-qualification	
	(iii) Bids - Technical and Commercial	

ţ

¢

	(iv) V	endors - qualification, development	·
	(v) N	lotice Inviting Tenders(NIT)/ Notice Inviting	
		duotations(NIQ)	
	(vi) P	reparation of Bid Documents, tendering/bidding	
	(vii) B	id opening and evaluation, Award of contracts,	
	11	nonitoring of contracts	
	(viii) C	contractual obligations/ liquidation, guarantee/	
	` '	varranty	
		contractual problems and solutions	
	(x) R	evision of cost estimates, justification of cost/ time	
	) o	verrun and substitute items	
	(xi) F	landling/taking over procedures, closing of contracts '	
	(xii) L	egal issues of contracts and arbitration	•
		CVC Guidelines.	
XII	` '	r Management:	3
	(i)	Institutional set-up for disaster Management	
	(ii)	Impact of different types of disasters	
	(iii)	Trigger mechanism and warning system	
	(iv)	Check list and preparedness to address disasters.	
		First aid techniques.	_
XIII	Electric	al Safety Aspects:	9
	(i)	Basic principles of safety, importance of safety rules	
	•	and their observance.	
	(ii)	List of safety equipment, their use and maintenance	
		thereof.	
		Permit procedure - self permit, permit on phone and	
		procedures to be observed.	
		Electric shock, safety and procedure for recovery/	
		resuscitation.	
		Causes of accidents, safe working procedures to	
		avoid accidents.	•
		Principle and causes of fire, and precautions to be	
		taken to avoid fires.	66
XIV		isits and on-job training:	00
		Familiarisation with layout of sub-stations and	
		equipments	
		Operational aspects of equipments/ systems and	
		synchronization	
	(111)	Line/ feeder connections, protection schemes, loading	
		aspects, balancing of loads	•
	(1V)	Planning shift operations.	
	(V) -	Maintenance schedules	
	(VI)	Procedures for permit to work/ line clear Testing lab facilities, testing and commissioning	
	(Aii)	1 esting 120 facilities, testing and commissioning	
	(viii)	Maintenance of Log Books/ history records and adherence to the timely recording.	
	C.A	Familiarisation with IT tools.	
	(1X)	raminansation with 11 tools,	
		Total	195 Hours

#### Part \

### SYLLABUS FOR SUPERVISORS ENGAGED IN THE OPERATION AND MAINTENANCE OF SUB-TRANSMISSION AND DISTRIBUTION SYSTEM

Item No.		Particulars	Number of Hours
1	•	2	3
I	(i)	view of Power Sector Scenario Growth of Power Industry in India.	3
	(ii) (iii)	Organisation/ Power Sector set-up in India.  Electricity Distribution in India	
	(iv)	Private Participation in Distribution.	
	(v)	Distribution Reforms in India.	
n	Dist	ibution Planning and Optimisation:	6
	(i)	Philosophy of distribution planning.	
	(ii)	Acquaintance with software for distribution planning and optimisation.	
	(iii)	Operation of software.	
	(iv)	Data entry formats and report generation.	
	(v)	Case study.	
III	Sub-	transmission and Distribution Lines:	9
	(i)	Supports-towers/ poles	
		(a) Types and selection criteria	
		(b) Surveying and erection	
	(ii)	Line Conductor/ Cables –	
		(a) Classification	
		(b) Selection criteria	
		(c) Conductor stringing, jointing/binding, sagging and	
		tensioning, clipping and jumpering	
		(d) Earthing arrangements	
	(iii)		
		and laying, cable jointing and junction box	
	(iv)	Earth wire/ neutral wire, guarding, etc.	
	(v)	Selection and fixing of control devices, viz. Gang	
	• -	Operating switches, fuses, isolators and earthing	
		switches, lightning arrestors, and distribution box, etc.	
	(vi)	Installation of service lines.	
	(vii)	Street Lighting - design and layout methods.	
	(viii)	Statutory clearances, viz. environment and forest,	•
		local bodies, railway and telegraph crossings, river	
		crossings, clearances under Safety and Electric Supply	10 to
		Regulations/Acts.	· .
	(ix)	Line/ cable maintenance including hot line maintenance	
		- line patrolling, inspection, periodicity, work permit,	
		line clear and authorisation, erection of temporary earth	
		and restoration of supply maintenance T&P and safety	

and restoration of supply, maintenance T&P and safety devices, Thermo vision scanning, hot spots, etc.

IV	Electr	ic Sub-Stations (33 kV and below):		9.
	(i)	Type, site selection, layout and civil Engineering		-
	• /	requirements.	. •	
	(ii)	Bus bar arrangement, sub-station equipment, viz.	٠.	
	` /	transformers, circuit breakers, etc.		
	(iii)	Auxiliary systems, viz. DG set, battery system and fire	• .	
	()	fighting system, etc.		
	(iv)	Control panel, meters, indicators and recorders and		
	()	relays, etc.		
	(v)	Erection, testing and commissioning of	: '	
	(•)	equipments/systems		
	(vi)	Earthing of sub-stations equipments and soil testing		
	(vi)	Transformer oil and its testing		
	(vii)	Operation and maintenance of all equipments, protective	£1.1	
	(viii)	relays and auxiliaries.		
		Telays and auxiliatios.		
* /	Mata	ing Danizamente		3
V		ring Requirements: Type of metering, viz. DT metering, feeder metering and	ŧ.	
	(i)	Consumer metering.		
	an	Regulations on installation of meters and technical		
	(ii)			
	Z1115	standards Meter types, their settings and operation, testing and		
	(iii)			
		sealing.		
<b>T</b> 7T	<b>~</b>	. OT and I am Dadration Magaziner		6
VI		ept of Losses and Loss Reduction Measures:		•
	(i)	Concept of AT&C losses		
	(ii)			
	(iii)	Technical loss reduction measures.	•	
		Reactive power management.		:
	(v)	Detection of thefts, tampering, unauthorized loads		
	(vi)	Anti-theft measures and case studies		
	(vii	) Commercial loss reduction measures.		
	(vii	i) Penalties under the Act for theft and misuse of	•	
		power.		
		Energy audit and accounting.		
	(x)	Demand side management.		
VII	Relia	bility Issues, Quality of Power Supply, Customer	·	3.
	Awa	reness and Satisfaction:	:	
	(i)	Reliability quality of power supply and reliability		٠.
		indices.		
	(ii)	Causes and cures for breakdowns, tripping and voltage	<b>:</b>	
`	_ ` `	and frequency fluctuation.	1.1	
•	(iii)	Creating customer awareness		
	(iv)	Prompt attendance to faults.		
	(v)	Overview of the Electricity Supply codes of Regulator	У	
	(.)	Commissions.		
			\$ " · · · · ·	
VIII	TT Ir	itervention:	*	6
4 117	(i)	Familiarisation with distribution software packages an	d ·	
	(1)	latest software tools and use thereof for billing and		
		•		•
3747 G	31/10—4	io .		

(ii)

IX

Х

(ii)

(v)

THE GAZETTE OF INDIA: EXTRAORDINARY revenue realisation, GIS mapping and Consumer indexing, Inventory control, keeping track of equipments failure rate, quick fault location, attendance, staff salary, Energy accountability and MIS, etc. SCADA - RTU, communication and distribution automation. (iii) Customer care and call centres. (iv) Enterprise resource planning-(a) Maintenance Management (b) Asset Management (c) Training Management (d) Financial Accounting (e) Material Management (f) Outage Management (g) Time Management Rural Electrification: Outsourcing of distribution activities, appointment of franchisees and self load management by villagers and Gram Panchayats. Maintenance of complaint centres and fault removal, etc., by Village Panchayats, etc. (iii) Separation of rural and urban supply system (iv) Fixation of responsibility for energy receipt and supply balance. Rajiv Gandhi Grameen Vidyutikaran Yojana. (vi) Distributed generation. 3 Project Management: Contracts: Contract basics and terminology Qualification - requirement, pre-qualification (iii) Bids - technical and commercial (iv) Vendors - qualification, development Notice Inviting Tenders(NIT)/ Notice Inviting Quotations(NIQ) (vi) Preparation of bid documents, tendering/bidding (vii) Bid opening and evaluation, award of contracts, monitoring of contracts (viii) Contractual obligations/ liquidation, guarantee/ warranty (ix) Contractual problems and solutions Revision of cost estimates, justification of cost/ time

(x) overrun and substitute items

(xi) Handling/taking over procedures, closing of contracts

(xii) Legal issues of contracts and arbitration

(xiii) CVC Guidelines.

XΙ Disaster Management:

Institutional set-up for disaster management

(ii) Impact of different types of disasters

(iii) Trigger mechanism and warning system (iv) Check list and preparedness to address disasters. (v) First aid techniques. XIIElectrical Safety Aspects: Basic principles of safety, importance of safety rules and their observance. List of safety equipment, their use and maintenance thercof. (iii) Permit procedure- self permit, permit on phone and procedures to be observed. (iv) Electric shock, safety and procedure for recovery/ resuscitation. Causes of accidents, safe working procedures to avoid accidents. (vi) Principle and causes of fire, and precautions to be taken to avoid fires. 60 XIII Field Visits and On-Job Training: Familiarisation with layout of sub-stations and (i) equipments Operational aspects of equipments/ systems and (ii) synchronization Line/ feeder connections, protection schemes, loading (iii) aspects, balancing of loads Planning shift operations. (iv) Maintenance schedules (v) Procedures for permit to work/ line clear (vi) Testing lab facilities, testing and commissioning. (vii) Maintenance of Log Books/ history records and (viii) adherence to the timely recording.

Familiarization with IT tools.

(ix)

Total 120 Hours ≅ 4 Weeks

#### Part VI

### SYLLABUS FOR TECHNICIANS ENGAGED IN THE OPERATION AND MAINTENANCE OF SUB-ERANSMISSION AND DISTRIBUTION SYSTEM

litem No.	Particulars	Number of Hours
1	2	3
I	Overview of Power Sector Scenario:	3
	(i) Growth of Power Industry in India.	•
	(ii) Organisation/Power Sector set-up in India.	
	(iii) Electricity Distribution in India	÷
	(iv) Private Participation in Distribution.	
	(v) Distribution Reforms in India.	
H	Sub-transmission and Distribution Lines:	. 9
	(i) Survey for lines at voltage upto 250 V, lines at voltage	
	above 650 Wolts but less than 33kV and for service lines	
	and cables and crossings such as road, railway, river and	4.5
	other power and ttelecom lines.	
	(ii) Selection of lline:materials and towers/ poles and safe	•
	handling of the same.	
	(iii) . Erection of towers/poles - size of pit, concreting and	
	.pole/tower-alignment, etc.	
	(iv) Line Conductors—types, selection oriteria, conductor	
	stringing, jointing/binding, sagging and tensioning,	
	clipping and jumporing and earthing arrangements.	
	(v) Types of stays, its marking, grouting, stay insulator,	
	binding, etc.	
	(vi) Cable - types, selection, cable trenches, cable routing	٠.
	and laying, cable jointing and junction box, etc.	
	(vii) Types of guarding and clearances, earth wire/neutral	4 - 42 L
	wire, anti-climbing devices and danger boards and their	
	erection.	
	(viii) Selection and fixing of control devices, viz. Gang	
	Operating Switches, fuses, Isolators and earthing	
	switches, lightning arrestors, and distribution box, etc.	
	(ix) Installation of service lines.	
	(x) Street lighting - layout methods.	
	(xi) Line meggering and commissioning of distribution lines.	
	(xii) Line patrolling, inspection, periodicity, work permit, line	
	olear and authorisation, tree cutting and safe clearances,	
	erection of temporary earth, attending to breakdowns and	
	estoration of supply.	
	(xiii) Maintenance T&P and safety devices, Thermo vision	•
,	scanning, hot spots, etc.	
	(xiv) Hot line maintenance.	
Ш	Blectric Sub-Stations (33 kV and below):	9

III Electric Sub-Stations (33 kV and below):

(i) Type, site selection, layout and civil Engineering requirements.

· • • • • • • • • • • • • • • • • • • •			
	(ii)	Bus bar arrangement, sub-station equipment, viz.	
	` '	transformers, circuit breakers, isolator, lightning	
	-	arrestors, CTs, PTs and power capacitors, etc.,	
	(iii)	Types of transformers, their erection and parallel	
		operation, testing, maintenance, protection and failure.	
	(iv)	Auxiliary systems, viz. DG set, battery system and	
		fire fighting system, etc. – need, functions,	
		commissioning and maintenance.	
	(v)	Control panels, meters, indicators, recorders and relays,	
		etc operation, maintenance and recording readings,	
`		etc.	
	(vi)	Control and power cables - types, laying of and	
		jointing.	
	(vii)	Installation, operation and maintenance of all	•
		equipments.	
	(viii)	Cooling and drying out of transformers, transformer	1 1 1 1 1 1 1
		oil and its testing.	
	(ix)	Erection of DP structure for transformer.	
	(x)	High Voltage Distribution System (HVDS) - erection	
		and connecting the Consumers.	
	(xi)	Sub-station earthing, equipment earthing and	
		Consumer's earthing, and use of Megger and procedure	
		and materials for improving quality of earth resistance.	
	(xii)	Fire fighting equipment, their type, use and periodical	
		maintenance, indicators and recorders and relays, etc.	•
IV	Meter	ing Requirements:	3
	(i)	Type of metering, viz. DT metering, feeder metering	
		and Consumer metering.	
-	(ii)	Regulations on installation of meters and technical	
		standards	
	· (iii)	Meter types, their settings and operation, testing and	
		sealing.	
	(iv)	Computerised billing.	
V		ept of Losses and Loss Reduction Measures:	3
	(i)	Concept of AT&C losses.	
	(ii)	Detection of thefts, tampering, unauthorized loads.	
	(iii)	Anti-theft measures and case studies.	
, VI		pility issues, Quality of Power Supply, Customer	3
		eness and Satisfaction:	
	(i)	Introduction to reliability and quality of power supply.	
	(ii)	Causes and cures for breakdowns, tripping and voltage	
		and frequency fluctuation.	
	(iii)	Prompt attention to faults and customer care.	
			519
VII		ical Safety Aspects:	12
	(i)	Basic principles of safety, importance of safety rules	
		and their observance.	

	(ii)	List of safety equipment, their use and maintenance	3	·
		thereof.		
	(iii)	Permit procedure- self permit, permit on phone and	i	
		procedures to be observed.		
	(iv)	Electric shock, safety and procedure for recovery/		
,		resuscitation.		
	(v)	Causes of accidents, safe working procedures to av	oid	
	` '	accidents.		
	(vi)	Principle and causes of fire, and precautions to be t	aken	
	( /	to avoid fires.		
VIII	Rural	Electrification:		3
4 711	(i)	Separation of rural and urban supply systems.		
	(ii)	Rajiv Gandhi Grameen Vidyutikaran Yojana.		
	(11)	Kajia Omicin Olombon, 110) ariman, 1-2)		
IX	Dieset	er Management:		3
1-7-	(i)	Impact of different types of disasters.		
	(ii)	Check list and preparedness to address disasters.		
		First aid techniques.		•
	(iii)	rnst and techniques.		
X	Field	Visits and On Job Training:		. 60
. A.	(i)	Familiarisation with layout of sub-stations and	•	
	(1)	equipments.		•
	GO.	Operational aspects of equipments/ systems and		
	(ii)	synchronization.		•
	71715	Line/ feeder connections, protection schemes, load	ling	
	(iii)	Line, teener connections, protection sometimes, re-		
		aspects, balancing of loads.		•
	(iv)	Adherence to shift system.		
	(v)	Maintenance schedules.		
	(vi)	Procedures for permit to work/ line clear.		
	(vii)	Testing lab facilities, testing and commissioning.		
	(viii)	Safety aspects and safety drill.		
	(ix)	Hot line maintenance.		
	(x)	Maintenance of Log Books/ history records and		
		adherence to the timely recording.		
	(xi)	Familiarisation with Tools and Plants (T&P).		na na salah sa
	(xii)	Familiarisation with IT tools.		
			Total	108 Hours
			LOIAL	≅ 4 Weeks
				Cahadula_III

Schedule-III

#### Handling of electric supply lines and apparatus

[See sub-regulation (3) of regulation (19)]

#### Precautions to be observed

- (1) Hotline Maintenance trained personnel only are designated to do work on line.
  - (2) Work permit will be taken from the terminal substations at each end of the line.
  - (3) Work shall be performed with proper planning and prior understanding and clarity.

- (4) Favourable climatic condition for hotline operations is sunny weather. If the weather forecasts rain or thunderstorms work will not begin.
- (5) Organisation of work shall be discussed among the members and responsibility of each team member fixed.
- (6) Before going to the work site all equipment and tools shall be inspected and checked for correct operation.
- (7) Auto re-closure shall be in 'OFF' position for the line at both ends.
- (8) The work procedure shall be discussed with the team member at the tower location and the responsibility of each member shall be properly defined.
- (9) The land in close vicinity to the tower shall be cleared to provide a site area for the required tools.
- (10) All cleaned hot sticks, strain carrier and other assemblies shall be kept on the hotline tool rack to avoid ground contact.
- (11) Wear helmet, safety shoes and safety belt shall compulsorily be used.
- (12) All hot sticks and ladders shall be cleaned and checked for integrity by the hot sticks Tester.
- (13) All linemen in the hotline team shall be equipped with personal protective equipment during the work.
- (14) No live-line team members on the tower and conductor shall wear any metallic chain, wristwatch or ring to avoid any circulating current.
- (15) The team linemen will wear conductive socks, boots, helmets and hand gloves. The 'hot-end' lineman shall wear complete bare hand suit.
- (16) Tarpaulin sheet should be laid on the work area.
- (17) A light vehicle shall be kept nearby during entire work period.

#### Tools normally required for hot line maintenance operation:

The following tools conforming to relevant Indian Standard or equivalent specifications shall be used in on-line working.

- Wire tongs
- (2) Wire tongs saddle
- (3) Tie sticks
- (4) Strain link sticks
- (5) Roller link sticks
- (6) Suspension link sticks
- (7) Auxiliary arms
- (8) Strain carrier
- (9) Gin poles
- (10) Cum-a-along clamp
- (11) Safety equipment like conductor guards, X-arm guards, insulator covers, hand gloves etc.
- (12) Hot sticks

Schedule-VII

## Minimum safety working clearances where electricity at voltage exceeding 650 V is supplied, converted, transformed or used

[See sub-regulation (2)(iii) of regulation (44)]

Highest System Voltage (kV)	Safety Working Clearance (Metres)
12	2.6
36	2.8
72.5	3.1
145	3.7
245	4.3
420	6.4
800	10.3

- (1) The above values are valid for altitude not exceeding 1000 m. A correction factor of 1.25 per cent per 100 m is to be applied for increasing the clearance for altitude more than 1000 m and upto 3000 m;
- (2) The above safety working clearances are based on an insulation height of 2.44 m which is the height of lowest point on the insulator, where it meets the earthed metal, from the ground;
- (3) "Safety Working Clearance" is the minimum clearance to be maintained in air between the live part of the equipment on one hand and earth or another piece of equipment or conductor on which it is necessary to carry out the work, on the other;
- (4) The "Highest System Voltage" is defined as the highest rms phase to phase voltage which occurs under normal operating conditions at any time and at any point of the system. It excludes voltage transients (such as those due to system switching) and temporary voltage variations due to abnormal system conditions (such as those due to fault conditions or the sudden disconnection of large loads).

#### Schedule-VIII

## Minimum safety clearances to be maintained for bare conductors or live parts of any apparatus in out-door sub-stations, excluding overhead lines of HVDC istallations

#### [See sub-regulation (5) of regulation (44)]

S.No.	DC Voltage (kV)	Pole to Earth Clearance	Ground Clearance
		(Metres)	(Metres)
1.	100 kV	1.17	4.55
2.	200 kV	1.80	5.65
3.	300 kV	2.45	6.75
4.	400 kV.	3.04	8.00
5.	500 kV	3.65	9.00
6.	600 kV	3.98	10,1
7,	800 kV	5.3	11.2

- (1) The above ground clearances are not applicable to equipment that are housed within fence or a building and where access is prevented under energised condition through a suitable safety interlocking scheme;
- (2) The above pole to earth clearances are for conductor-structure electrode configuration using gap factor k equal to 1.35.
- (3) It is recognised that within a substation many different types of electrode configurations shall be there with different values of k, therefore, the above clearance shall be modified based upon the values of gap factor for a particular electrode configuration subjected to the minimum ground clearance.
- (4) Clearance shall be provided for electrical apparatus so that sufficient space is available for easy operation and maintenance without any hazard to the operating and maintenance personnel working near the equipment and for ensuring adequate ventilation.

#### Schedule-IX

## Form for reporting failure of Transformers or Reactors of rating 20 MVA/MVAR and above

#### [See sub-regulation (8) of regulation (46)]

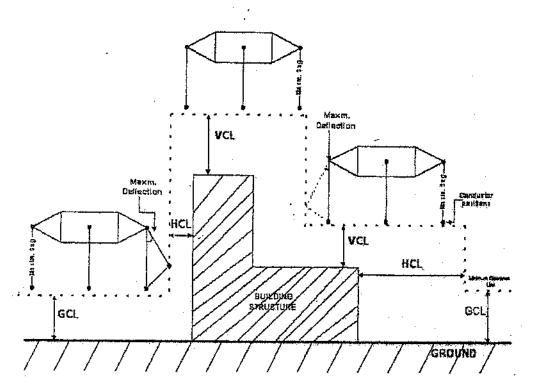
- (1) Type of Equipment (Transformer or Reactor)
- (2) Capacity (MVA/MVAR)
- (3) Location (Address)
- (4) Owner and address of owner
- (5) Date of failure
- (6) Year of manufacture
- (7) Date of Installation
- (8) Make
- (9) Reasons for failure
- (10) Measures being taken to avoid recurrence of failure

Date:

(Signature and name of Manager/Executive Engineer of the installation)

Schedule-X

## Ground, Vertical and Horizontal clearances [See sub-regulation (6) of regulation 58, sub-regulation (5) of regulation (60) and sub-regulation (5) of regulation 61]



GCL: Clearances as per Regulation 59

VCL: Clearances as per Regulation 60 & 61

HCL: Clearances as per Regulation 60 & 61

#### Right of Way/Width (RoW) in Forest: 132 kV Line

#### **DURING CONSTRUCTION**

	A		В		C	
	3m		3m		3m	
<b>← 2</b> 7 M-RoW <b>→</b>						
Area where trees are lopped/pruned/pollarded.						
Area where trees are completely felled.						

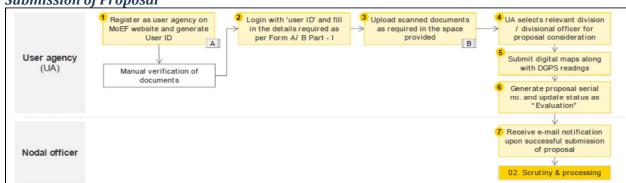
#### AFTER CONSTRUCTION

	A	В	C			
	3m	3m	3m			
<b>←</b> 27 M-RoW →						
Area where trees are lopped/pruned/pollarded.						
	Area kept clear of trees for O & M					
	Area left for natural generation					

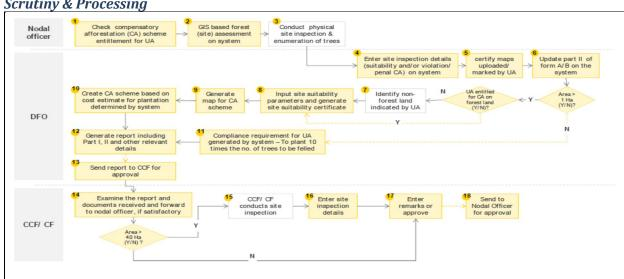
Note: RoW for : 132 kV-27M 220 kV-35M, 400kV S/C-52M, 400kV D/C-46M

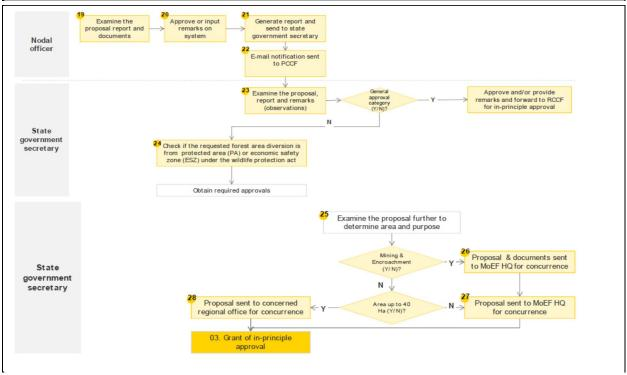
#### **FOREST CLEARANCE PROCESS**

Submission of Proposal



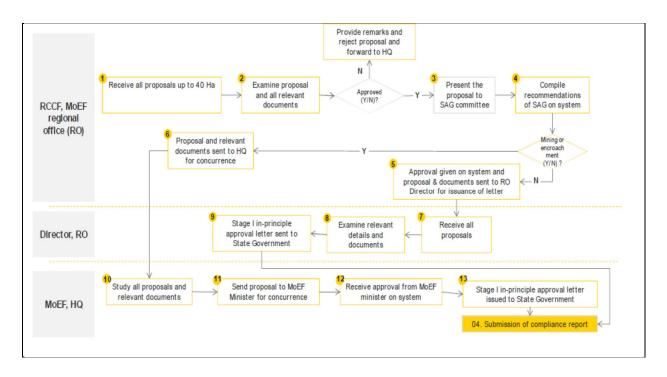
Scrutiny & Processing



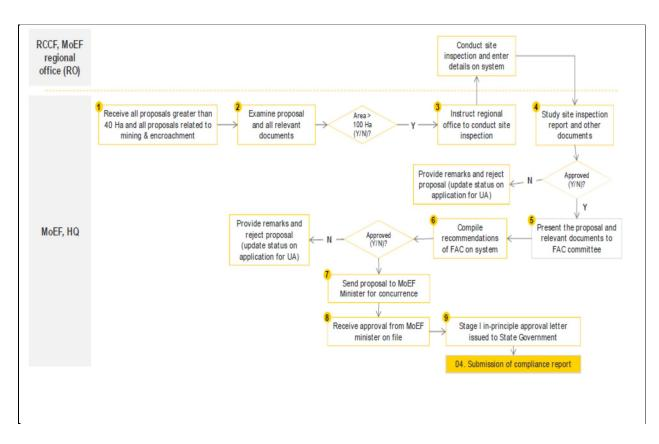


#### Grant in Principal Approval

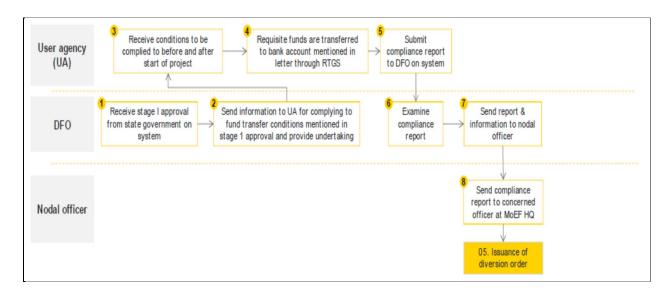
#### Case I Forest Proposal upto 40 ha



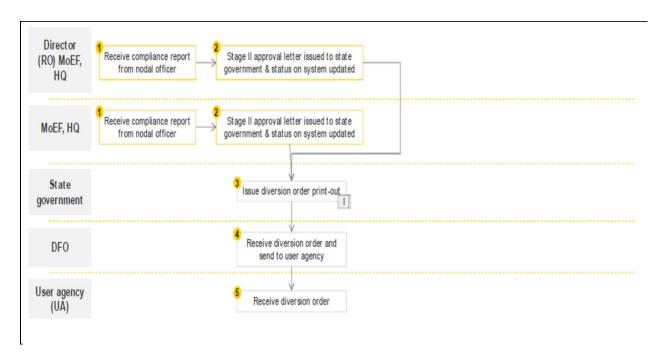
#### Case II: More than 40 ha



#### Submission of Compliance Report



#### **Issuance of Diversion Order**



#### ABOUT THE MANUAL

#### **Audience**

This manual is meant for User Agencies/Stake Holders that are supposed to submit application for seeking prior forests clearances for diverting forest land for non-forestry purposes.

#### **Purpose**

The purpose of this document is to provide an interface between user and OSMFC, an "Online Submission and Monitoring of Forest Clearances Proposals". It will help the user to understand major features, benefits and workflow of the system. It will also help to submit the details of the proposal along with all annexures and later on status of the proposal can be tracked.

#### Authorship

This manual has been prepared by Ministry of Environment, Forests and Climate Change, Government of India, New Delhi – 110003.

#### Copyright

© 2014, Ministry of Environment, Forests and Climate Change, Government of India, New Delhi – 110003.

This manual contains information that is proprietary to Ministry of Environment, Forests and Climate Change, which shall not be transmitted or duplicated without due permission from Ministry. The content of this manual may not be used in any misleading or objectionable context.

#### **Contact Information**

Mr Rajesh Kumar Pathak Senior Technical Director

Environment, Forests and Climate Change Informatics Division (EFCCID)

Ministry of Environment, Forests and Climate Change

New Delhi-110003

Website: forestsclearance.nic.in

Email: monitoring-fc@nic.in;rkpathak@nic.in

Phone: 011-24360465

# • ABOUT FORESTS CLEARANCE PORTAL

#### • INTRODUCTION

In order to bring more transparency and accountability in the forests clearance process, Ministry of Environment, Forests and Climate change, Government of India has rolled out a portal named "Online Submission and Monitoring of Forests Clearances Proposals" (OSMFCP).

OSMFC is a web based, role based, G2C and G2G workflow application that are developed for online submission and monitoring of the proposals submitted by the user agencies for seeking forests clearances, for diverting forest land for non- forestry purposes. It automates the entire tracking of proposals which includes online submissions of a new proposal, editing/updating the details of proposals and displays status of the proposals at each stage of the workflow. The system is based on the Web Architecture. It uses dotNET as an application server and SQL as a database server.

#### OBJECTIVE

The following are the main objectives of the SYSTEM:

- Enhance efficiency, transparency and accountability in the forest clearance process.
- Reduction in turnaround time for activity.
- Enhance responsiveness through workflows automation and availability of real time information.
- Enhance ease and convenience of citizens and businesses in accessing information and services.
- Achieve standardization in processes across regional and state level.

#### CORE FEATURES OF PORTAL

- A role based workflow application that helps User Agencies in online submission of the proposals seeking forest clearances for non-forestry purposes and tracking the proposals.
- Facilitate management in effective monitoring.
- Delays in the clearance process can be ascertained
- Accessible from any PC having internet facility
- 24x7 Online

#### ROLES

The following Roles have been defined as per the responsibility:

#### USER AGENCY

Any user Agency have to register with the FC portal before submitting any proposal for seeking prior approval of Central Government for the diversion of forests land for non-forestry purposes. When, UA register with the portal an acknowledgement slip containing user-id and password would be sent by the system automatically to UA's registered email id. UA can login into FC portal by using user-id and password communicated through email and then UA can upload Form-A online along with all relevant documents. The User Agency can track the status of the proposal after submitting it online.

#### NODAL OFFICER (STATE FOREST DEPTT)

After receiving the proposal online, Nodal Officer can examine the proposal for its completeness and the same will be forwarded (after assigning State Serial No.) by him/her to the divisions affected with the diversion of forest land. If proposal is not complete, Nodal Officer can raise query and may ask UA to submit the complete proposal.

The proposal will come again to Nodal Officer after the completion of process from Circle Office. After receiving the proposal from CF/CCF, the concerned Nodal Officer would process it and will upload his/her recommendations/SIR. When, Nodal officer upload these details, the proposal would be forwarded automatically to State Secretary.

#### DFO/DCF

After receiving the proposal online from Nodal Officer, the concerned DFO can view the proposal (Form-A submitted by UA) and then may upload his/her Recommendations and Site Inspection Report. DFO level user does not have privileges to make any modification in the proposal, they can only fill up Part II of Form-A. When, DFO upload recommendation and SIR, the proposal would be forwarded to concerned Circle Officer (CF/CCF).

#### • CF/CCF

After receiving the proposal online from DFO/DCF, the concerned CF/CCF can view the proposal (Form-A submitted by UA) and recommendations of DFO and then may upload his/her Recommendations and Site Inspection Report. CF/CCF level user does not have privileges to make any modification in the proposal, they can only fill up Part III of Form-A. Or he/she may raise any query to concerned division, if required. When, Circle Officer uploads his/her recommendation and SIR, the proposal would be forwarded to concerned Nodal Officer.

#### • STATE SECRETARY (STATE GOVT)

After receiving the proposal online from Nodal Officer, the concerned State Secretary can view the proposal (Form-A submitted by UA) and recommendations of DFO, Circle and Nodal Officer and then may upload his/her Recommendations. When, State Secretary uploads these details, the proposal would be forwarded to either Regional Office or Head Office of Ministry depending upon the category and area of the project.

#### REGIONAL OFFICE

After receiving the proposal online from State Secretary, the concerned RO can view the proposal (Form-A submitted by UA) and recommendations of DFO, Circle, Nodal Officer and State Secretary. RO level user may upload the State Advisory Group agenda, minutes on portal and then can send SAG approved

proposals to RO (HQ), Delhi for the recommendation of the Competent Authority of the Ministry of Environment, Forests & Climate Change (MoEFCC).

#### REGIONAL OFFICE (HQ), NEW DELHI

After receiving the proposal online from RO, the RO (HQ) level user can view the proposal (Form-A submitted by UA) and recommendations of DFO, Circle, Nodal Officer, State Secretary and RO. RO(HQ) level user then process the file and process it for the approval for the Competent Authority of the MoEFCC. After taking approval of the Competent Authority, the status is updated on the portal and the proposal is forwarded to RO for issuing the Stage-I clearance.

#### MoEF HEAD OFFICE, NEW DELHI

After receiving the proposal online from RO, the MoEFCC (HO) level user can view the proposal (Form-A submitted by UA) and recommendations of DFO, Circle, Nodal Officer, State Secretary and RO. MoEFCC (HO) level user then process the file and process it for the approval of the Competent Authority of MoEF CC. After taking approval of the Competent Authority, he/she has to update the status of the proposal and upload the approval letter on the portal.

#### • District Collector (DC)

After viewing the proposal, DC may upload FRA document. The same could be uploaded by Nodal Officer also.

#### WORK FLOW

User register login credentials from Agency can get the to http://forestsclearance.nic.in. Thereafter, project details can be submitted along with all required documents [Form-A (Part-I) etc.]. When UA submits all these details, an acknowledgement letter would be sent (by System) to email-id of User Agency. Acknowledgement letter may contain some information including unique proposal number. UA may refer this unique proposal number for future reference.

**Nodal Officer** scrutinizes the proposal (within 10 days) and sends an acceptance letter to User Agency, if all relevant documents are uploaded properly by UA. If any document is missing or any other information is needed, Nodal Officer may ask UA to upload those missing information. Timeline will start only, if Nodal officer accepts the proposal.

When, Nodal Officer sends the acceptance letter to UA, proposal details are forwarded automatically to concerned DFOs and DCs for their necessary action.

**DFO** can view the proposal after logging in to portal and can take print out (if needed) of the entire details and then process it. After that, he/she uploads the part-II of Form-A on the portal along with his/her recommendation and Site Inspection report.

When, DFO uploads his/her recommendation and Site Inspection Reports on the portal, proposal details are forwarded automatically to concerned CF/CCF for the necessary action.

**District Collector (DC)** can view the proposal after logging in to portal. He/she may upload FRA document (that must include Forest rights settlement details) on the portal. This document can be uploaded by Nodal Officer also when proposal reaches to him after processing by Circle office.

**CF/CCF** can view the proposal and recommendation of DFO after logging in to portal and can take print out (if needed) of the entire details and then process it. After that, he/she uploads the part-III of Form-A on the portal along with his/her recommendation and Site Inspection report (if site inspection done).

When, CF/CCF uploads his/her recommendation and Site Inspection Reports on the portal, proposal details are forwarded automatically to concerned Nodal Officer for the necessary action.

**Nodal Officer** can view the proposal and recommendations of DFO and CF/CCF after logging in to portal and can take print out (if needed) of the entire details and then process it. After that, he/she uploads the part-IV of Form-A on the portal along with his/her recommendation and Site Inspection report (if site inspection done).

When, Nodal Officer uploads his/her recommendation and Site Inspection Reports on the portal, proposal details are forwarded automatically to concerned State Secretary for the necessary action. **State Secretary** can view the proposal and recommendations of DFO, CF/CCF and Nodal Officer after logging in to portal and can take print out (if needed) of the entire details and then process it. After that, he/she uploads the part-V of Form-A on the portal along with his/her recommendation.

When, State Secretary uploads his/her recommendation on the portal, proposal details are forwarded automatically to concerned Regional Office or Head Office, Delhi as per the flow defined in the system.

#### Note:

- All proposals related with diversion of forest land from 0 to 40 ha are forwarded to Regional Office.
- All proposals related with diversion of forest land for more than 40 ha are forwarded directly to Head Office, Delhi for the processing at Head Office (MoEF, Delhi).

**Regional Office** can view the proposal and recommendations of DFO, CF/CCF, Nodal Officer and State Secretary after logging in to portal and can take print out (if needed) of the entire details and then process it.

- The fate of the proposals related with diversion of forest land up to 5 ha (except mining and regularization of encroachments) is decided at RO (without any State Advisory Group/Regional Empowered Committee meeting).
- RO conducts SAG/REC meetings for the proposals related with diversion of forest land up to 5 ha (Mining and regularization of encroachments only) and all other projects related with diversion of forest land from 5 to 40 ha. Then, RO forwards these proposals (along with recommendation of SAG/REC) to RO(HQ), Delhi for the approval of Competent Authority of Ministry of Environment, Forests & Climate Change.

**Regional Office (HQ), Delhi** can view the proposal and recommendations of DFO, CF/CCF, Nodal Officer, State Secretary and Regional Office after logging in to portal and can take print out (if needed) of the entire details and then process it for the approval of the Competent Authority of the MoEFCC.

**HO** (**Delhi**)can view the proposal and recommendations of DFO, CF/CCF, Nodal Officer, State Secretary and Regional Office after logging in to portal and

can take print out (if needed) of the entire details and then conducts FAC meetings.

- HO may ask Regional Office to upload site inspection reports in cases in which area is more than 100 ha.
- FAC recommendations (along with decision of Competent Authority) and agenda and minutes of the meeting are uploaded on portal.

Automatic mailer notifications will be triggered for each and every transaction committed in the OSMFC System.

The status of proposal will be updated at each transaction and the same would be reflected automatically in the reports available in public domain.

# • NEW USER AGENCY REGISTRATION AND LOGIN

#### NEW REGISTRATION

**User Agency:** For submitting the proposal, a user agency has to register Online at FC portal. Registration can be done in the following manner:

• Type <a href="http://forestsclearance.nic.in">http://forestsclearance.nic.in</a> in the address bar of the web browser i.e. Internet Explorer, Mozilla Firefox, Google Chrome etc. and press Enter.

A **Home** page of OSMFCP portal will appear as shown in Figure-2.1.

• Click on Register New User Agency as shown in the Figure-2.1.



Figure-2.1: Home Page of OSMFCP portal

New User Registration Form of the Online Submission and Monitoring of Forests Clearances Proposals portal will appear as shown in Figure-2.2.

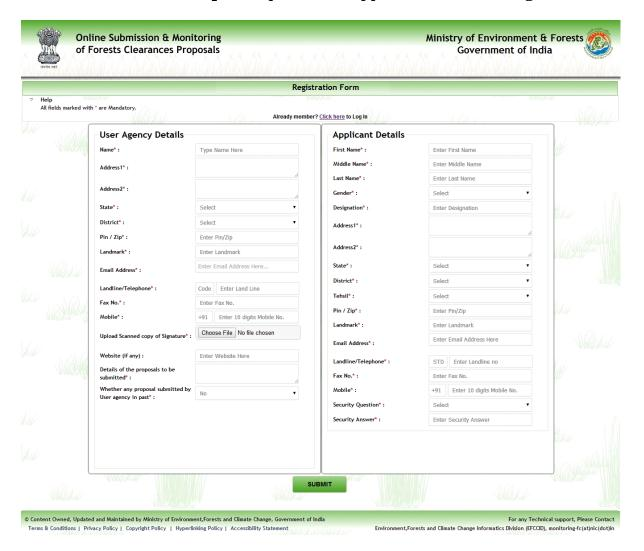


Figure-2.2: New User Registration Form of OSMFCP

• Fill-in the data in the above mentioned form and then press '**SUBMIT**' button.

After successful registration, new user will get the notification on registered email-id.

#### • LOGIN

To login into the FC portal, do the following:

• Click on the Login (User Agency) as shown in figure 2.3.



Figure-2.3: Home Page of OSMFCP

Login Form of FC portal will appear as shown in the figure 2.4

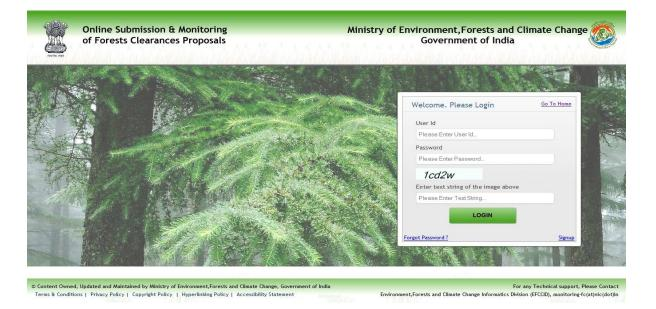


Figure-2.4: Login Page of OSMFCP

- Type the user id in the text box.
- Type the password in the **Password** text box.
- Type the code in the text box shown in the **Captcha** image below it.
- Click on **Login** button as shown in Figure-2.4.

After successful login, Change password page will be displayed as shown in figure 2.5



Figure- 2.5: Change password screen

User Agency has to change password assigned through email generated after registration. When User Agency changes the password, the following page (Figure-2.6) would be displayed on screen.



Figure- 2.6: First time logged in page for the UA

The option for changing password is available under '**My Account'** tab also as shown in the figure 2.7.

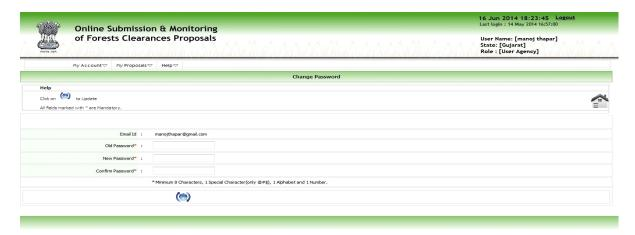


Figure- 2.7: Change password screen

#### • LOGOUT

To logout from OSMFCP portal, click on the option **"Logout"** at the right corner of the screen as shown in the figure 2.6.

## ADDING, EDITING &TRACKING PROPOSALS

#### ADD NEW PROPOSAL

User Agency can submit details of the proposals (Form-A, Part-I) seeking prior forests clearance for the diversion of forests land to be diverted for non-forestry purposes. After submitting the proposal details, UA can track the status of the proposal submitted as per the flow defined in the system. They are supposed to check their emails and SMSs for further action at their end. To submit a new proposal, following procedure may be adopted:

 To add a new proposal, click on 'My Proposals' tab. Then click on the Allocation of Fresh Forest land (Form-A) link available under 'Add New Proposal' link as shown in Figure 3.1.

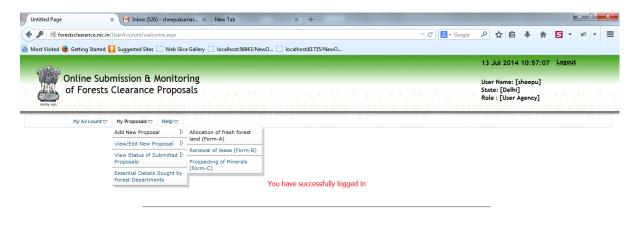




Figure 3.1: First screen for Adding New Proposal

• After clicking on 'Allocation of Fresh Forest land (Form-A)', Form-A will be displayed on screen as shown in figure-3.2.

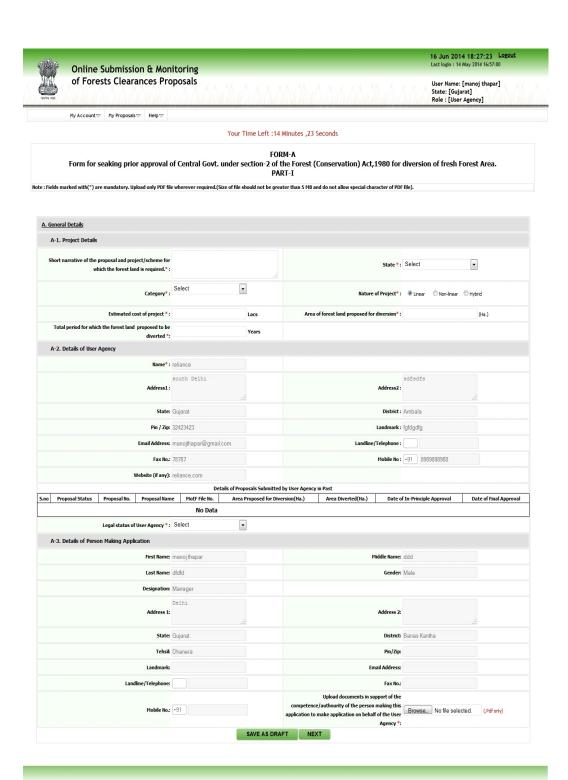


Figure: 3.2 Details of Form-A, Part-I to be filled in by UA

• Fill up the form (Form-A, Part-I) displayed at Figure 3.2.

**Note**: Form-A contains four (7) pages for the proposals for all categories except Mining sector. Form-A for Mining cases contains Five (9) pages. User Agency is advised to follow all the instructions given on the pages. The parameters marked with \* are mandatory.

- User Agency can save the proposal in Draft mode by clicking on 'Save as Draft' button available on first page of Form-A, Part-I or they may click on 'Next' button for filling up other pages. If 'Save as Draft' button is clicked, a Unique proposal no. will be generated automatically by the system and the same would be communicated to the user through pop-up message. If user clicks on 'OK' of pop-up message, control will come back to the first page. Then UA may fill up other pages by clicking on 'Next' button.
- User Agency has to click on 'Save as Draft' or 'Save and lock' button available on last page for saving the entire form.

Note: Modifications can be made in the proposal, if it is saved by clicking on 'Save in Draft' button. No change can be made in the proposal, if it is saved by clicking on 'Save & lock' button. Please ensure that all details have been uploaded properly before saving in lock mode.

• After successfully addition of proposal, an acknowledgement letter is emailed automatically to the email-id of User Agency and the proposal is sent to the concerned Nodal Officer for further necessary action. Concerned Nodal Officer will get the email notification alert. User Agency can submit original proposal to Nodal Officer along with acknowledgement letter and other relevant documents. Similarly, other proposals (Form-B and Form-C) can be submitted through the portal.

#### UPDATE NEW PROPOSAL

The details of the proposals can be updated by User Agency if these details have been submitted by clicking on 'Save as Draft' button. No change can be made if proposal is saved and locked. To update the submitted proposal, the following procedure may be adopted:

Step 1: To update a proposal, click on 'My Proposals' tab. Then click on the View/Edit Form-A link available under 'View/Edit New Proposal' link as shown in Figure 3.4.

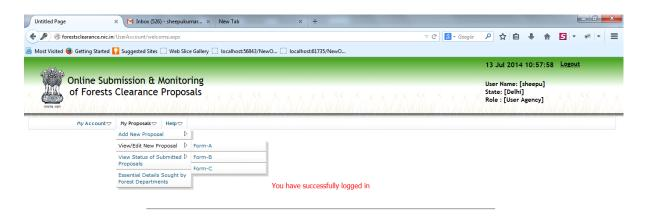




Figure 3.4: First screen for viewing/editing new proposal

Step 2: After clicking on **'View/Edit Form-A'** link, the following will be displayed on screen as shown in figure-3.5

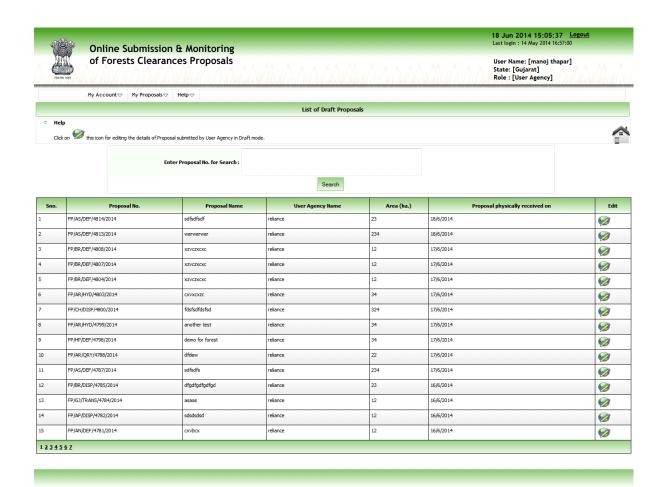


Figure 3.5: Second screen for viewing/editing new proposal

• Step 3: Click on Edit icon displayed against proposal no. to view/edit the proposal details. After clicking on Edit icon, Edit/View form will be displayed as shown in Figure-3.6. User Agency can update the information and then may submit it by clicking on 'Save & lock' button. Once application is saved by using this option, no further changes can be made in the proposal. Similarly, other proposals (Form-B and Form-C) can be edited on the portal.

My Account ▽ My Proposals ▽ Help ▽

16 Jun 2014 18:27:23 Logout

User Name: [manoj thapar] State: [Gujarat] Role : [User Agency]

Your Time Left :14 Minutes ,23 Seconds

FORM-A
Form for seaking prior approval of Central Govt. under section-2 of the Forest (Conservation) Act, 1980 for diversion of fresh Forest Area.
PART-1

Note: Fields marked with(") are mandatory. Upload only PDF file wherever required. (Size of file should not be greater than 5 MB and do not allow special character of PDF file).

A. General Details A-1. Project Details Short narrative of the proposal and project/scheme for State\*: Select • which the forest land is required.\* : Category\*: Select Nature of Project\*: 

Linear 

Non-linear 
Hybrid Estimated cost of project \*: Lacs Area of forest land proposed for diversion\*: Total period for which the forest land proposed to be Years A-2. Details of User Agency Name\*: reliance south Delhi Address1: State: Gujarat District: Ambala Pin / Zip: 32423423 Landmark: fgfdgdfg Landline/Telephone : Email Address: manojthapar@gmail.com Fax No.: 78787 Mobile No: +91 8989898988 Website (if any): reliance.com Details of Proposals Submitted by User Agency in Past S.no Proposal Status Proposal No. Proposal Name MoEF File No. Area Proposed for Diversion(Ha.) Area Diverted(Ha.) Date of In-Principle Approval Date of Final Approval Legal status of User Agency \*: Select A-3. Details of Person Making Application First Name: manoj thapar Middle Name: ddd Last Name: dfdfd Gender: Male Designation: Manager Address 2: State: Gujarat District: Banas Kantha Tehsil: Dhanera Pin/Zip: Email Address: Landline/Telephone: Upload documents in support of the competence/authourity of the person making this application to make application on behalf of the User Browse. No file selected. (Pdf orly) Mobile No.: +91 SAVE AS DRAFT NEXT

Figure 3.6: Second screen for viewing/editing new proposal

#### VIEW STATUS OF SUBMITTED PROPOSALS

User Agency can see online decision and status of concerned submitted proposals by clicking on the **View Status of Submitted Proposals** link under **My Project** option as shown in the Figure 3.7. Similarly, status of other proposals (Form-B and Form-C) can also be viewed on portal.



Figure-3.7: Status of Submitted Proposals

#### ESSENTAIL DETAILS SOUGHT BY FOREST DEPARTMENT

After submission of proposal successfully, Forest department may sought essential details from User Agency at any level (Nodal Officer/DFO/Circle etc) during processing of proposal. An email/sms alert will be sent by Forest department to User Agency for the same. User Agency can view the details needed by forest department for further processing. The following steps could be followed for the same.

 Click on Essential Details Sought by Forest Department link under My Proposals. Then, the following details will be displayed on screen.



Figure-3.8 Screen showing summary of proposals in which essential details have to be submitted by UA

• User Agency can view the Essential Details Sought (EDS) by Forest department as shown in figure 3.9 and then may reply to the query. The system will show the status of the proposal as 'Pending at UA" till the reply is uploaded on portal.

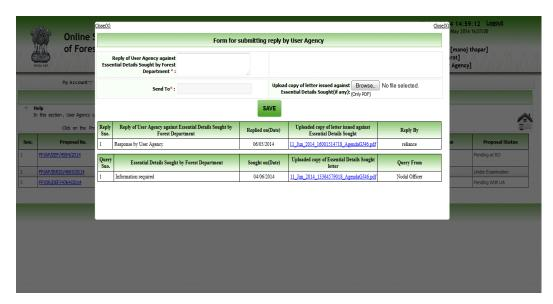


Figure-3.9Form for submitting reply by UA

This completes the process at User Agency.

### ANNEXURE A

#### Frequently Asked Questions (FAQs)

#### What does OSMFCP stand for?

Ans. Online Submission and Monitoring of Forests Clearances Proposals.

#### What does UA stand for?

Ans. User Agency.

#### How UA can register and login on the OMSFCP portal?

Ans. User Agency can click on Register (New User Agency) tab available on main page of the portal (<a href="http://forestsclearance.nic.in">http://forestsclearance.nic.in</a>). Then a registration form will be displayed on the screen. When UA submits Registration form, then a user-id (email of UA) and password will be emailed automatically to UA's email-id. UA can login with these credentials.

#### Where is all the information regarding the OSMFCP residing?

Ans. All the proposal information is available on Forests Clearance portal. Click here to visit.

## • What are the key benefits for the department adopting the Online Submission and Monitoring of Forests Clearances Proposals?

Ans. It provides transparency and efficiency in the working environment, minimizes the processing delay, helps in timely disposal of important issues, enables one to work from anywhere, anytime, leads to a paperless working and provides ease and flexibility in the retrieval of various reports.

## • Are all the necessary fields required to be filled while submitting the proposal online?

Ans. All the required field should be filled otherwise system will not allow submitting the proposal.

#### Is it possible to add more proposals after the acceptance for consideration of the proposal submitted by UA?

Ans. Yes, the UA can add more proposals after acceptance of a proposal by forest department.

## • How Forest department will inform UAs if any additional information is sought from them?

Ans.UA will receive an email if any additional information is sought by forest department. The same could be viewed by UA by clicking on **Essential Details sought by Forest department** under **My proposals.** 

## • Is it possible to see the contact detail of Ministry Nodal Officer for Private Entrepreneur?

Ans. Yes, List of Nodal Officers is available on the website.

#### Can Private Entrepreneur/UA track the progress of their proposal?

Ans. Yes, they can see the progress as well as the decisions.

#### Is Captcha code necessary?

Ans. Yes, due to the Security Guidelines, it is necessary to insert the code at every transaction.

## • Is it mandatory to change the password from default given password?

Ans. Yes, it is mandatory to change the password on first login after receiving the default password.

#### • Is it possible to see the list of all the proposals submitted by UA?

Ans. Yes, the list of projects considered by PMG is available on the website.

#### Can more than one proposal be added by one user agency?

Ans. Yes, more than one proposal can be added by one user agency.

### (Published in the Gazette of India, Extraordinary, Part-II, and Section 3, Sub-section (ii) MINISTRY OF ENVIRONMENT AND FORESTS

New Delhi 14<sup>th</sup> September, 2006

#### **Notification**

S.O. 1533 Whereas, a draft notification under sub-rule (3) of Rule 5 of the Environment (Protection) Rules, 1986 for imposing certain restrictions and prohibitions on new projects or activities, or on the expansion or modernization of existing projects or activities based on their potential environmental impacts as indicated in the Schedule to the notification, being undertaken in any part of India<sup>1</sup>, unless prior environmental clearance has been accorded in accordance with the objectives of National Environment Policy as approved by the Union Cabinet on 18<sup>th</sup> May, 2006 and the procedure specified in the notification, by the Central Government or the State or Union territory Level **Environment Impact** Assessment Authority (SEIAA), to be constituted by the Central Government in consultation with the State Government or the Union territory Administration concerned under sub-section (3) of section 3 of the Environment (Protection) Act, 1986 for the purpose of this notification, was published in the Gazette of India Extraordinary, Part II, section 3, sub-section (ii) vide number S.O. 1324 (E) dated the 15<sup>th</sup> September ,2005 inviting objections and suggestions from all persons likely to be affected thereby within a period of sixty days from the date on which copies of Gazette containing the said notification were made available to the public;

And whereas, copies of the said notification were made available to the public on 15<sup>th</sup> September, 2005;

And whereas, all objections and suggestions received in response to the above mentioned draft notification have been duly considered by the Central Government;

Now, therefore, in exercise of the powers conferred by sub-section (1) and clause (v) of sub-section (2) of section 3 of the Environment (Protection) Act, 1986, read with clause (d) of sub-rule (3) of rule 5 of the Environment (Protection) Rules, 1986 and in supersession of the notification number S.O. 60 (E) dated the 27<sup>th</sup> January, 1994, except in respect of things done or omitted to be done before such supersession, the Central Government hereby directs that on and from the date of its publication the required construction of new projects or activities or the expansion or modernization of existing projects or activities listed in the Schedule to this notification entailing capacity addition with change in process and or technology shall be undertaken in any part of India only after the prior environmental clearance from the Central Government or as the case may be, by the State Level Environment Impact Assessment Authority, duly constituted by the Central Government under sub-section (3) of section 3 of the said Act, in accordance with the procedure specified hereinafter in this notification.

<sup>&</sup>lt;sup>1</sup>Includes the territorial waters

- 2. Requirements of prior Environmental Clearance (EC):- The following projects or activities shall require prior environmental clearance from the concerned regulatory authority, which shall hereinafter referred to be as the Central Government in the Ministry of Environment and Forests for matters falling under Category 'A' in the Schedule and at State level the State Environment Impact Assessment Authority (SEIAA) for matters falling under Category 'B' in the said Schedule, before any construction work, or preparation of land by the project management except for securing the land, is started on the project or activity:
- (i) All new projects or activities listed in the Schedule to this notification;
- (ii) Expansion and modernization of existing projects or activities listed in the Schedule to this notification with addition of capacity beyond the limits specified for the concerned sector, that is, projects or activities which cross the threshold limits given in the Schedule, after expansion or modernization;
- (iii) Any change in product mix in an existing manufacturing unit included in Schedule beyond the specified range.
- 3. State Level Environment Impact Assessment Authority:- (1) A State Level Environment Impact Assessment Authority hereinafter referred to as the SEIAA shall be constituted by the Central Government under sub-section (3) of section 3 of the Environment (Protection) Act, 1986 comprising of three Members including a Chairman and a Member Secretary to be nominated by the State Government or the Union territory Administration concerned.
- (2) The Member-Secretary shall be a serving officer of the concerned State Government or Union territory administration familiar with environmental laws.
- (3) The other two Members shall be either a professional or expert fulfilling the eligibility criteria given in Appendix VI to this notification.
- (4) One of the specified Members in sub-paragraph (3) above who is an expert in the Environmental Impact Assessment process shall be the Chairman of the SEIAA.
- (5) The State Government or Union territory Administration shall forward the names of the Members and the Chairman referred in sub- paragraph 3 to 4 above to the Central Government and the Central Government shall constitute the SEIAA as an authority for the purposes of this notification within thirty days of the date of receipt of the names.
- (6) The non-official Member and the Chairman shall have a fixed term of three years (from the date of the publication of the notification by the Central Government constituting the authority).
- (7) All decisions of the SEIAA shall be unanimous and taken in a meeting.

#### 4. Categorization of projects and activities:-

(i) All projects and activities are broadly categorized in to two categories - Category A and Category B, based on the spatial extent of potential impacts and potential impacts on human health and natural and man made resources.

- (ii) All projects or activities included as Category 'A' in the Schedule, including expansion and modernization of existing projects or activities and change in product mix, shall require prior environmental clearance from the Central Government in the Ministry of Environment and Forests (MoEF) on the recommendations of an Expert Appraisal Committee (EAC) to be constituted by the Central Government for the purposes of this notification;
- (iii) All projects or activities included as Category 'B' in the Schedule, including expansion and modernization of existing projects or activities as specified in sub paragraph (ii) of paragraph 2, or change in product mix as specified in sub paragraph (iii) of paragraph 2, but excluding those which fulfill the General Conditions (GC) stipulated in the Schedule, will require prior environmental clearance from the State/Union territory Environment Impact Assessment Authority (SEIAA). The SEIAA shall base its decision on the recommendations of a State or Union territory level Expert Appraisal Committee (SEAC) as to be constituted for in this notification. In the absence of a duly constituted SEIAA or SEAC, a Category 'B' project shall be treated as a Category 'A' project;

#### 5. Screening, Scoping and Appraisal Committees:-

The same Expert Appraisal Committees (EACs) at the Central Government and SEACs (hereinafter referred to as the (EAC) and (SEAC) at the State or the Union territory level shall screen, scope and appraise projects or activities in Category 'A' and Category 'B' respectively. EAC and SEAC's shall meet at least once every month.

- (a) The composition of the EAC shall be as given in Appendix VI. The SEAC at the State or the Union territory level shall be constituted by the Central Government in consultation with the concerned State Government or the Union territory Administration with identical composition;
- (b) The Central Government may, with the prior concurrence of the concerned State Governments or the Union territory Administrations, constitutes one SEAC for more than one State or Union territory for reasons of administrative convenience and cost;
- (c) The EAC and SEAC shall be reconstituted after every three years;
- (d) The authorised members of the EAC and SEAC, concerned, may inspect any site(s) connected with the project or activity in respect of which the prior environmental clearance is sought, for the purposes of screening or scoping or appraisal, with prior notice of at least seven days to the applicant, who shall provide necessary facilities for the inspection;
- (e) The EAC and SEACs shall function on the principle of collective responsibility. The Chairperson shall endeavour to reach a consensus in each case, and if consensus cannot be reached, the view of the majority shall prevail.

#### 6. Application for Prior Environmental Clearance (EC):-

An application seeking prior environmental clearance in all cases shall be made in the prescribed Form 1 annexed herewith and Supplementary Form 1A, if applicable, as given in Appendix II, after the identification of prospective site(s) for the project and/or activities to which the application relates, before commencing any construction activity, or preparation of land, at the site by the applicant. The applicant shall furnish, along with the application, a copy of the pre-feasibility project report except that, in case of construction projects or activities (item 8 of the Schedule) in addition to Form 1 and the Supplementary Form 1A, a copy of the conceptual plan shall be provided, instead of the pre-feasibility report.

#### 7. Stages in the Prior Environmental Clearance (EC) Process for New Projects:-

- **7(i)** The environmental clearance process for new projects will comprise of a maximum of four stages, all of which may not apply to particular cases as set forth below in this notification. These four stages in sequential order are:-
  - Stage (1) Screening (Only for Category 'B' projects and activities)
  - Stage (2) Scoping
  - Stage (3) Public Consultation
  - Stage (4) Appraisal

#### I. Stage (1) - Screening:

In case of Category 'B' projects or activities, this stage will entail the scrutiny of an application seeking prior environmental clearance made in Form 1 by the concerned State level Expert Appraisal Committee (SEAC) for determining whether or not the project or activity requires further environmental studies for preparation of an Environmental Impact Assessment (EIA) for its appraisal prior to the grant of environmental clearance depending up on the nature and location specificity of the project. The projects requiring an Environmental Impact Assessment report shall be termed Category 'B1' and remaining projects shall be termed Category 'B2' and will not require an Environment Impact Assessment report. For categorization of projects into B1 or B2 except item 8 (b), the Ministry of Environment and Forests shall issue appropriate guidelines from time to time.

#### II. Stage (2) - Scoping:

- "Scoping": refers to the process by which the Expert Appraisal Committee in the case of (i) Category 'A' projects or activities, and State level Expert Appraisal Committee in the case of Category 'B1' projects or activities, including applications for expansion and/or modernization and/or change in product mix of existing projects or activities, determine detailed and comprehensive Terms Of Reference (TOR) addressing all relevant environmental concerns for the preparation of an Environment Impact Assessment (EIA) Report in respect of the project or activity for which prior environmental clearance is sought. The Expert Appraisal Committee or State level Expert Appraisal Committee concerned shall determine the Terms of Reference on the basis of the information furnished in the prescribed application Form1/Form 1A including Terns of Reference proposed by the applicant, a site visit by a sub- group of Expert Appraisal Committee or State level Expert Appraisal Committee concerned only if considered necessary by the Expert Appraisal Committee or State Level Expert Appraisal Committee concerned, Terms of Reference suggested by the applicant if furnished and other information that may be available with the Expert Appraisal Committee or State Level Expert Appraisal Committee concerned. All projects and activities listed as Category 'B' in Item 8 of the Schedule (Construction/Township/Commercial Complexes /Housing) shall not require Scoping and will be appraised on the basis of Form 1/ Form 1A and the conceptual plan.
- (ii) The Terms of Reference (TOR) shall be conveyed to the applicant by the Expert Appraisal Committee or State Level Expert Appraisal Committee as concerned within sixty days of the receipt of Form 1. In the case of Category A Hydroelectric projects Item 1(c) (i) of the Schedule the Terms of Reference shall be conveyed along with the clearance for pre-construction activities. If the Terms of Reference are not finalized and conveyed to the applicant within sixty days of the receipt of Form 1, the Terms of Reference suggested by the applicant shall be deemed as the final Terms of Reference approved for the EIA studies. The approved Terms of

Reference shall be displayed on the website of the Ministry of Environment and Forests and the concerned State Level Environment Impact Assessment Authority.

(iii) Applications for prior environmental clearance may be rejected by the regulatory authority concerned on the recommendation of the EAC or SEAC concerned at this stage itself. In case of such rejection, the decision together with reasons for the same shall be communicated to the applicant in writing within sixty days of the receipt of the application.

#### **III. Stage (3) - Public Consultation:**

- (i) "Public Consultation" refers to the process by which the concerns of local affected persons and others who have plausible stake in the environmental impacts of the project or activity are ascertained with a view to taking into account all the material concerns in the project or activity design as appropriate. All Category 'A' and Category B1 projects or activities shall undertake Public Consultation, except the following:-
  - (a) modernization of irrigation projects (item 1(c) (ii) of the Schedule).
  - (b) all projects or activities located within industrial estates or parks (item 7(c) of the Schedule) approved by the concerned authorities, and which are not disallowed in such approvals.
  - (c) expansion of Roads and Highways (item 7 (f) of the Schedule) which do not involve any further acquisition of land.
  - (d) all Building /Construction projects/Area Development projects and Townships (item 8).
  - (e) all Category 'B2' projects and activities.
  - (f) all projects or activities concerning national defence and security or involving other strategic considerations as determined by the Central Government.
- (ii) The Public Consultation shall ordinarily have two components comprising of:-
- (a) a public hearing at the site or in its close proximity- district wise, to be carried out in the manner prescribed in Appendix IV, for ascertaining concerns of local affected persons;
- (b) obtain responses in writing from other concerned persons having a plausible stake in the environmental aspects of the project or activity.
- (iii) the public hearing at, or in close proximity to, the site(s) in all cases shall be conducted by the State Pollution Control Board (SPCB) or the Union territory Pollution Control Committee (UTPCC) concerned in the specified manner and forward the proceedings to the regulatory authority concerned within 45(forty five) of a request to the effect from the applicant.
- (iv) in case the State Pollution Control Board or the Union territory Pollution Control Committee concerned does not undertake and complete the public hearing within the specified period, and/or does not convey the proceedings of the public hearing within the prescribed period

directly to the regulatory authority concerned as above, the regulatory authority shall engage another public agency or authority which is not subordinate to the regulatory authority, to complete the process within a further period of forty five days..

- (v) If the public agency or authority nominated under the sub paragraph (iii) above reports to the regulatory authority concerned that owing to the local situation, it is not possible to conduct the public hearing in a manner which will enable the views of the concerned local persons to be freely expressed, it shall report the facts in detail to the concerned regulatory authority, which may, after due consideration of the report and other reliable information that it may have, decide that the public consultation in the case need not include the public hearing.
- (vi) For obtaining responses in writing from other concerned persons having a plausible stake in the environmental aspects of the project or activity, the concerned regulatory authority and the State Pollution Control Board (SPCB) or the Union territory Pollution Control Committee (UTPCC) shall invite responses from such concerned persons by placing on their website the Summary EIA report prepared in the format given in Appendix IIIA by the applicant along with a copy of the application in the prescribed form, within seven days of the receipt of a written request for arranging the public hearing. Confidential information including non-disclosable or legally privileged information involving Intellectual Property Right, source specified in the application shall not be placed on the web site. The regulatory authority concerned may also use other appropriate media for ensuring wide publicity about the project or activity. The regulatory authority shall, however, make available on a written request from any concerned person the Draft EIA report for inspection at a notified place during normal office hours till the date of the public hearing. All the responses received as part of this public consultation process shall be forwarded to the applicant through the quickest available means.
- (vii) After completion of the public consultation, the applicant shall address all the material environmental concerns expressed during this process, and make appropriate changes in the draft EIA and EMP. The final EIA report, so prepared, shall be submitted by the applicant to the concerned regulatory authority for appraisal. The applicant may alternatively submit a supplementary report to draft EIA and EMP addressing all the concerns expressed during the public consultation.

### IV. Stage (4) - Appraisal:

- (i) Appraisal means the detailed scrutiny by the Expert Appraisal Committee or State Level Expert Appraisal Committee of the application and other documents like the Final EIA report, outcome of the public consultations including public hearing proceedings, submitted by the applicant to the regulatory authority concerned for grant of environmental clearance. This appraisal shall be made by Expert Appraisal Committee or State Level Expert Appraisal Committee concerned in a transparent manner in a proceeding to which the applicant shall be invited for furnishing necessary clarifications in person or through an authorized representative. On conclusion of this proceeding, the Expert Appraisal Committee or State Level Expert Appraisal Committee concerned shall make categorical recommendations to the regulatory authority concerned either for grant of prior environmental clearance on stipulated terms and conditions, or rejection of the application for prior environmental clearance, together with reasons for the same.
- (ii) The appraisal of all projects or activities which are not required to undergo public consultation, or submit an Environment Impact Assessment report, shall be carried out on the basis of the prescribed application Form 1 and Form 1A as applicable, any other relevant

validated information available and the site visit wherever the same is considered as necessary by the Expert Appraisal Committee or State Level Expert Appraisal Committee concerned.

(iii) The appraisal of an application be shall be completed by the Expert Appraisal Committee or State Level Expert Appraisal Committee concerned within sixty days of the receipt of the final Environment Impact Assessment report and other documents or the receipt of Form 1 and Form 1 A, where public consultation is not necessary and the recommendations of the Expert Appraisal Committee or State Level Expert Appraisal Committee shall be placed before the competent authority for a final decision within the next fifteen days .The prescribed procedure for appraisal is given in Appendix V;

## 7(ii). Prior Environmental Clearance (EC) process for Expansion or Modernization or Change of product mix in existing projects:

All applications seeking prior environmental clearance for expansion with increase in the production capacity beyond the capacity for which prior environmental clearance has been granted under this notification or with increase in either lease area or production capacity in the case of mining projects or for the modernization of an existing unit with increase in the total production capacity beyond the threshold limit prescribed in the Schedule to this notification through change in process and or technology or involving a change in the product –mix shall be made in Form I and they shall be considered by the concerned Expert Appraisal Committee or State Level Expert Appraisal Committee within sixty days, who will decide on the due diligence necessary including preparation of EIA and public consultations and the application shall be appraised accordingly for grant of environmental clearance.

#### 8. Grant or Rejection of Prior Environmental Clearance (EC):

- (i) The regulatory authority shall consider the recommendations of the EAC or SEAC concerned and convey its decision to the applicant within forty five days of the receipt of the recommendations of the Expert Appraisal Committee or State Level Expert Appraisal Committee concerned or in other words within one hundred and five days of the receipt of the final Environment Impact Assessment Report, and where Environment Impact Assessment is not required, within one hundred and five days of the receipt of the complete application with requisite documents, except as provided below.
- (ii) The regulatory authority shall normally accept the recommendations of the Expert Appraisal Committee or State Level Expert Appraisal Committee or State Level Expert Appraisal Committee or State Level Expert Appraisal Committee concerned, the regulatory authority shall request reconsideration by the Expert Appraisal Committee or State Level Expert Appraisal Committee concerned within forty five days of the receipt of the recommendations of the Expert Appraisal Committee or State Level Expert Appraisal Committee or State Level Expert Appraisal Committee concerned while stating the reasons for the disagreement. An intimation of this decision shall be simultaneously conveyed to the applicant. The Expert Appraisal Committee or State Level Expert Appraisal Committee concerned, in turn, shall consider the observations of the regulatory authority and furnish its views on the same within a further period of sixty days. The decision of the regulatory authority after considering the views of the Expert Appraisal Committee or State Level Expert Appraisal Committee concerned shall be final and conveyed to the applicant by the regulatory authority concerned within the next thirty days.
- (iii) In the event that the decision of the regulatory authority is not communicated to the applicant within the period specified in sub-paragraphs (i) or (ii) above, as applicable, the

applicant may proceed as if the environment clearance sought for has been granted or denied by the regulatory authority in terms of the final recommendations of the Expert Appraisal Committee or State Level Expert Appraisal Committee concerned.

- (iv) On expiry of the period specified for decision by the regulatory authority under paragraph (i) and (ii) above, as applicable, the decision of the regulatory authority, and the final recommendations of the Expert Appraisal Committee or State Level Expert Appraisal Committee concerned shall be public documents.
- (v) Clearances from other regulatory bodies or authorities shall not be required prior to receipt of applications for prior environmental clearance—of projects or activities, or screening, or scoping, or appraisal, or decision by the regulatory authority concerned, unless any of these is sequentially dependent on such clearance either due to a requirement of law, or for necessary technical reasons.
- (vi) Deliberate concealment and/or submission of false or misleading information or data which is material to screening or scoping or appraisal or decision on the application shall make the application liable for rejection, and cancellation of prior environmental clearance granted on that basis. Rejection of an application or cancellation of a prior environmental clearance already granted, on such ground, shall be decided by the regulatory authority, after giving a personal hearing to the applicant, and following the principles of natural justice.

#### 9. Validity of Environmental Clearance (EC):

The "Validity of Environmental Clearance" is meant the period from which a prior environmental clearance is granted by the regulatory authority, or may be presumed by the applicant to have been granted under sub paragraph (iv) of paragraph 7 above, to the start of production operations by the project or activity, or completion of all construction operations in case of construction projects (item 8 of the Schedule), to which the application for prior environmental clearance refers. The prior environmental clearance granted for a project or activity shall be valid for a period of ten years in the case of River Valley projects (item 1(c) of the Schedule), project life as estimated by Expert Appraisal Committee or State Level Expert Appraisal Committee subject to a maximum of thirty years for mining projects and five years in the case of all other projects and activities. However, in the case of Area Development projects and Townships [item 8(b)], the validity period shall be limited only to such activities as may be the responsibility of the applicant as a developer. This period of validity may be extended by the regulatory authority concerned by a maximum period of five years provided an application is made to the regulatory authority by the applicant within the validity period, together with an updated Form 1, and Supplementary Form 1A, for Construction projects or activities (item 8 of the Schedule). In this regard the regulatory authority may also consult the Expert Appraisal Committee or State Level Expert Appraisal Committee as the case may be.

#### 10. Post Environmental Clearance Monitoring:

- (i) It shall be mandatory for the project management to submit half-yearly compliance reports in respect of the stipulated prior environmental clearance terms and conditions in hard and soft copies to the regulatory authority concerned, on 1<sup>st</sup> June and 1<sup>st</sup> December of each calendar year.
- (ii) All such compliance reports submitted by the project management shall be public documents. Copies of the same shall be given to any person on application to the concerned regulatory authority. The latest such compliance report shall also be displayed on the web site of the concerned regulatory authority.

#### 11. Transferability of Environmental Clearance (EC):

A prior environmental clearance granted for a specific project or activity to an applicant may be transferred during its validity to another legal person entitled to undertake the project or activity on application by the transferor, or by the transferee with a written "no objection" by the transferor, to, and by the regulatory authority concerned, on the same terms and conditions under which the prior environmental clearance—was initially granted, and for the same validity period. No reference to the Expert Appraisal Committee or State Level Expert Appraisal Committee concerned is necessary in such cases.

#### 12. Operation of EIA Notification, 1994, till disposal of pending cases:

From the date of final publication of this notification the Environment Impact Assessment (EIA) notification number S.O.60 (E) dated 27<sup>th</sup> January, 1994 is hereby superseded, except in suppression of the things done or omitted to be done before such suppression to the extent that in case of all or some types of applications made for prior environmental clearance and pending on the date of final publication of this notification, the Central Government may relax any one or all provisions of this notification except the list of the projects or activities requiring prior environmental clearance in Schedule I , or continue operation of some or all provisions of the said notification, for a period not exceeding one year from the date of issue of this notification.

[No. J-11013/56/2004-IA-II (I)]

(R.CHANDRAMOHAN)
JOINT SECRETARY TO THE GOVERNMENT OF INDIA

### **SCHEDULE**

## (See paragraph 2 and 7)

## LIST OF PROJECTS OR ACTIVITIES REQUIRING PRIOR ENVIRONMENTAL CLEARANCE

Project	or Activity	Category with threshold limit		Conditions if any
		A	В	
	1	Mining, extraction of natural resources and power generation (for a specified production capacity)		
(1)	(2)	(3)	(4)	(5)
1(a)		≥ 50 ha. of mining lease area  Asbestos mining irrespective of mining area	<50 ha ≥ 5 ha .of mining lease area.	Note Mineral prospecting (not involving drilling) are exempted provided the concession areas have got previous clearance for physical survey
1(b)	Offshore and onshore oil and gas exploration, development & production	All projects		Note Exploration Surveys (not involving drilling) are exempted provided the concession areas have got previous clearance for physical survey
1(c)	River Valley projects	<ul> <li>(i) ≥ 50 MW hydroelectric power generation;</li> <li>(ii) ≥ 10,000 ha. of culturable command area</li> </ul>	MW hydroelectric	General Condition shall apply
1(d)	Thermal Power Plants	≥ 500 MW (coal/lignite/naphta & gas based); ≥ 50 MW (Pet coke diesel and all other fuels -)	(coal/lignite/naptha &	General Condition shall apply

(1)	(2)	(3)	(4)	(5)
1(e)	Nuclear power projects and processing of nuclear fuel	All projects	-	
2		I	Primary Processing	
2(a)	Coal washeries	≥ 1 million ton/annum throughput of coal	<1million ton/annum throughput of coal	General Condition shall apply  (If located within mining area the proposal shall be
2 (b)	Mineral beneficiation	≥ 0.1million ton/annum mineral throughput	< 0.1million ton/annum mineral throughput	appraised together with the mining proposal)
				(Mining proposal with Mineral beneficiation shall be appraised together for grant of clearance)

3		Materials Production		
(1)	(2)	(3)	(4)	(5)
3(a)	Metallurgical industries (ferrous & non ferrous)	a)Primary metallurgical industry All projects	(-)	(6)
		b) Sponge iron manufacturing ≥ 200TPD	Sponge iron manufacturing <200TPD	General Condition shall apply for Sponge iron manufacturing
		c)Secondary metallurgical processing industry	Secondary metallurgical processing industry	
		All toxic and heavy metal producing units ≥ 20,000 tonnes /annum	i.)All toxic andheavymetal producing units <20,000 tonnes /annum	
		-	ii.)All other non –toxic secondary metallurgical processing industries	
			>5000 tonnes/annum	
3(b)	Cement plants	≥ 1.0 million tonnes/annum production capacity	<1.0 million tonnes/annum production capacity. All Stand alone grinding units	General Condition shall apply

4		Materials Processing		
	(0)		40	(2)
(1) 4(a)	(2) Petroleum refining	(3) All projects	(4)	(5)
<b>4</b> (a)	industry	All projects		
<b>4</b> (b)	Coke oven plants	≥2,50,000 tonnes/annum	<2,50,000 & ≥25,000 tonnes/annum	-
		-		
4(c)	Asbestos milling and asbestos based products	All projects	-	-
4(d)	Chlor-alkali industry	≥300 TPD production capacityor a unit located out side the notified industrial area/ estate		Specific Condition shall apply  No new Mercury Cell based plants will be permitted and existing units converting to membrane cell technology are exempted from this Notification
<b>4</b> (e)	Soda ash Industry	All projects	-	-
4(f)	Leather/skin/hide processing industry	New projects outside the industrial area or expansion of existing units out side the industrial area	projects located within a	Specific condition shall apply
5		Manufacturing/Fabrica	ation	
5(a)	Chemical fertilizers	All projects	-	-
5(b)	Pesticides industry and pesticide specific intermediates (excluding formulations)	All units producing technical grade pesticides	-	-

(1)	(2)	(3)	(4)	(5)
5(c)	Petro-chemical complexes (industries based on processing of petroleum fractions & natural gas and/or reforming to aromatics)	All projects	-	-
5(d)	Manmade fibres manufacturing	Rayon	Others	General Condition shall apply
5(e)	Petrochemical based processing (processes other than cracking & reformation and not covered under the complexes)		Located in a notified industrial area/ estate	Specific Condition shall apply
5(f)	Synthetic organic chemicals industry (dyes & dye intermediates; bulk drugs and intermediates excluding drug formulations; synthetic rubbers; basic organic chemicals, other synthetic organic chemicals and chemical intermediates)		Located in a notified industrial area/ estate	Specific Condition shall apply
5(g)	Distilleries	<ul><li>(i)All Molasses based distilleries</li><li>(ii) All Cane juice/ non-molasses based distilleries ≥30 KLD</li></ul>	All Cane juice/non-molasses based distilleries - <30 KLD	
5(h)	Integrated paint industry	-	All projects	General Condition shall apply

(1)	(2)	(3)	(4)	(5)
5(i)	Pulp & paper industry excluding manufacturing of paper from waste paper and manufacture of paper from ready pulp with out bleaching	Pulp manufacturing and  Pulp& Paper manufacturing industry -		General Condition shall apply
5(j)	Sugar Industry	-	≥ 5000 tcd cane crushing capacity	General Condition shall apply
5(k)	Induction/arc furnaces/cupola furnaces 5TPH or more	-	All projects	General Condition shall apply
6		Service Sectors		
6(a)	Oil & gas transportation pipe line (crude and refinery/ petrochemical products), passing through national parks /sanctuaries/coral reefs /ecologically sensitive areas including LNG Terminal	-		

(1)	(2)	(3)	(4)	(5)
6(b)	Isolated storage & handling of hazardous chemicals (As per threshold planning quantity indicated in column 3 of schedule 2 & 3 of MSIHC Rules 1989 amended 2000)	-	All projects	General Condition shall apply
7		Physical Infrastructure	including Environmental	Services
7(a)	Air ports	All projects	_	-
7(b)	All ship breaking yards including ship breaking units	All projects	-	-
7(c)	Industrial estates/ parks/ complexes/ areas, export processing Zones (EPZs), Special Economic Zones (SEZs), Biotech Parks, Leather Complexes.	in the proposed industrial estate falls under the Category A, entire industrial area shall be treated as Category A,	-Industrial estates housing at least one Category B industry and area <500 ha.	Special condition shall apply  Note: Industrial Estate of area below 500 ha. and not housing any industry of category A or B does not require clearance.
		area greater than 500	Industrial estates of area> 500 ha. and not housing any industry belonging to Category A or B.	
7(d)	Common hazardous waste treatment, storage and disposal facilities (TSDFs)	All integrated facilities having incineration &landfill or incineration alone	All facilities having land fill only	General Condition shall apply

(1)	(2)	(3)	(4)		(5)	
7(e)	Ports, Harbours	≥ 5 million TPA of cargo handling capacity (excluding fishing harbours)	handling capacity and/or	apply	Condition	shall
7(f)	Highways	ways; and ii) Expansion of	additional right of way greater than 20m involving land	apply	Condition	shall
7(g)	Aerial ropeways		All projects	General apply	Condition	shall
7(h)	Common Effluent Treatment Plants (CETPs)		All projects	General apply	Condition	shall
7(i)	Common Municipal Solid Waste Management Facility (CMSWMF)		All projects	General apply	Condition	shall

(1)	(2)	(3)	(4)	(5)	
8		Building /Construction	n projects/Area Developme	nt projects and Townships	
<b>8</b> (a)	Building and		≥20000 sq.mtrs and	#(built up area for covered	
	Construction		<1,50,000 sq.mtrs. of	construction; in the case of	
	projects		built-up area#	facilities open to the sky, it	
				will be the activity area)	
<b>8</b> (b)	Townships and		Covering an area $\geq 50$ ha	**All projects under Item	
	Area Development		and or built up area	8(b) shall be appraised as	
	projects.		≥1,50,000 sq .mtrs ++	Category B1	

#### Note:-

#### **General Condition (GC):**

Any project or activity specified in Category 'B' will be treated as Category A, if located in whole or in part within 10 km from the boundary of: (i) Protected Areas notified under the Wild Life (Protection) Act, 1972, (ii) Critically Polluted areas as notified by the Central Pollution Control Board from time to time, (iii) Notified Eco-sensitive areas, (iv) inter-State boundaries and international boundaries.

#### **Specific Condition (SC):**

If any Industrial Estate/Complex / Export processing Zones /Special Economic Zones/Biotech Parks / Leather Complex with homogeneous type of industries such as Items 4(d), 4(f), 5(e), 5(f), or those Industrial estates with pre –defined set of activities (not necessarily homogeneous, obtains prior environmental clearance, individual industries including proposed industrial housing within such estates /complexes will not be required to take prior environmental clearance, so long as the Terms and Conditions for the industrial estate/complex are complied with (Such estates/complexes must have a clearly identified management with the legal responsibility of ensuring adherence to the Terms and Conditions of prior environmental clearance, who may be held responsible for violation of the same throughout the life of the complex/estate).

### APPENDIX I

#### (See paragraph – 6)

#### FORM 1

<b>(I)</b>	Basic Information
	Name of the Project:
	Location / site alternatives under consideration:
	Size of the Project: *
	Expected cost of the project:
	Contact Information:
	Screening Category:

• Capacity corresponding to sectoral activity (such as production capacity for manufacturing, mining lease area and production capacity for mineral production, area for mineral exploration, length for linear transport infrastructure, generation capacity for power generation etc.,)

#### (II) Activity

1. Construction, operation or decommissioning of the Project involving actions, which will cause physical changes in the locality (topography, land use, changes in water bodies, etc.)

S.No.	Information/Checklist confirmation	Yes/No	Details thereof (with approximate quantities /rates, wherever possible) with source of information data
1.1	Permanent or temporary change in land use, land cover or topography including increase		
	in intensity of land use (with respect to local land use plan)		
1.2	Clearance of existing land, vegetation and buildings?		
1.3	Creation of new land uses?		
1.4	Pre-construction investigations e.g. bore houses, soil testing?		
1.5	Construction works?		

1.6	Demolition works?	
1.7	Temporary sites used for construction works or housing of construction workers?	
1.8	Above ground buildings, structures or earthworks including linear structures, cut and fill or excavations	
1.9	Underground works including mining or tunneling?	
1.10	Reclamation works?	
1.11	Dredging?	
1.12	Offshore structures?	
1.13	Production and manufacturing processes?	
1.14	Facilities for storage of goods or materials?	
1.15	Facilities for treatment or disposal of solid waste or liquid effluents?	
1.16	Facilities for long term housing of operational workers?	
1.17	New road, rail or sea traffic during construction or operation?	
1.18	New road, rail, air waterborne or other transport infrastructure including new or altered routes and stations, ports, airports etc?	
1.19	Closure or diversion of existing transport routes or infrastructure leading to changes in traffic movements?	
1.20	New or diverted transmission lines or pipelines?	
1.21	Impoundment, damming, culverting, realignment or other changes to the hydrology of watercourses or aquifers?	
1.22	Stream crossings?	
1.23	Abstraction or transfers of water form ground or surface waters?	
1.24	Changes in water bodies or the land surface affecting drainage or run-off?	

1.25	Transport of personnel or materials for construction, operation or decommissioning?	
1.26	Long-term dismantling or decommissioning or restoration works?	
1.27	Ongoing activity during decommissioning which could have an impact on the environment?	
1.28	Influx of people to an area in either temporarily or permanently?	
1.29	Introduction of alien species?	
1.30	Loss of native species or genetic diversity?	
1.31	Any other actions?	

2. Use of Natural resources for construction or operation of the Project (such as land, water, materials or energy, especially any resources which are non-renewable or in short supply):

S.No.	Information/checklist confirmation	Yes/No	Details thereof (with approximate quantities /rates, wherever possible) with source of information data
2.1	Land especially undeveloped or agricultural land (ha)		
2.2	Water (expected source & competing users) unit: KLD		
2.3	Minerals (MT)		
2.4	Construction material – stone, aggregates, and / soil (expected source – MT)		
2.5	Forests and timber (source – MT)		
2.6	Energy including electricity and fuels (source, competing users) Unit: fuel (MT), energy (MW)		
2.7	Any other natural resources (use appropriate standard units)		

3. Use, storage, transport, handling or production of substances or materials, which could be harmful to human health or the environment or raise concerns about actual or perceived risks to human health.

S.No.	Information/Checklist confirmation	Yes/No	Details thereof (with approximate quantities/rates, wherever possible) with source of information data
3.1	Use of substances or materials, which are hazardous (as per MSIHC rules) to human health or the environment (flora, fauna, and water supplies)		
3.2	Changes in occurrence of disease or affect disease vectors (e.g. insect or water borne diseases)		
3.3	Affect the welfare of people e.g. by changing living conditions?		
3.4	Vulnerable groups of people who could be affected by the project e.g. hospital patients, children, the elderly etc.,		
3.5	Any other causes		

## 

S.No.	Information/Checklist confirmation	Yes/No	Details thereof (with approximate quantities/rates, wherever possible) with source of information data
4.1	Spoil, overburden or mine wastes		
4.2	Municipal waste (domestic and or commercial wastes)		
4.3	Hazardous wastes (as per Hazardous Waste Management Rules)		

4.4	Other industrial process wastes	
4.5	Surplus product	
4.6	Sewage sludge or other sludge from effluent treatment	
4.7	Construction or demolition wastes	
4.8	Redundant machinery or equipment	
4.9	Contaminated soils or other materials	
4.10	Agricultural wastes	
4.11	Other solid wastes	

# 5. Release of pollutants or any hazardous, toxic or noxious substances to air (Kg/hr)

S.No.	Information/Checklist confirmation	Yes/No	Details thereof (with approximate quantities/rates, wherever possible) with source of information data
5.1	Emissions from combustion of fossil fuels from stationary or mobile sources		
5.2	Emissions from production processes		
5.3	Emissions from materials handling including storage or transport		
5.4	Emissions from construction activities including plant and equipment		
5.5	Dust or odours from handling of materials including construction materials, sewage and waste		

5.6	Emissions from incineration of waste	
	Emissions from burning of waste in open air (e.g. slash materials, construction debris)	
	Emissions from any other sources	

## 6. Generation of Noise and Vibration, and Emissions of Light and Heat:

S.No.	Information/Checklist confirmation	Yes/No	Details thereof (with approximate quantities/rates, wherever possible) with source of information data with source of information data
6.1	From operation of equipment e.g. engines, ventilation plant, crushers		
6.2	From industrial or similar processes		
6.3	From construction or demolition		
6.4	From blasting or piling		
6.5	From construction or operational traffic		
6.6	From lighting or cooling systems		
6.7	From any other sources		

## 7. Risks of contamination of land or water from releases of pollutants into the ground or into sewers, surface waters, groundwater, coastal waters or the sea:

S.No.	Information/Checklist confirmation	Yes/No	Details thereof (with approximate quantities/rates, wherever possible) with source of information data
7.1	From handling, storage, use or spillage of hazardous materials		
7.2	From discharge of sewage or other effluents to water or the land (expected mode and place of discharge)		
7.3	By deposition of pollutants emitted to air into the land or into water		
7.4	From any other sources		
7.5	Is there a risk of long term build up of pollutants in the environment from these sources?		

## 8. Risk of accidents during construction or operation of the Project, which could affect human health or the environment

S.No.	Information/Checklist confirmation	Yes/No	Details thereof (with approximate quantities/rates, wherever possible) with source of information data
8.1	From explosions, spillages, fires etc from storage, handling, use or production of hazardous substances		
8.2	From any other causes		
8.3	Could the project be affected by natural disasters causing environmental damage (e.g. floods, earthquakes, landslides, cloudburst etc)?		

9. Factors which should be considered (such as consequential development) which could lead to environmental effects or the potential for cumulative impacts with other existing or planned activities in the locality

S. No.	Information/Checklist confirmation	Yes/No	Details thereof (with approximate quantities/rates, wherever possible) with source of information data
9.1	Lead to development of supporting. lities, ancillary development or development stimulated by the project which could have impact on the environment e.g.:		
	• Supporting infrastructure (roads, power supply, waste or waste water treatment, etc.)		
	housing development		
	extractive industries		
	• supply industries		
	• other		
9.2	Lead to after-use of the site, which could have impact on the environment		
9.3	Set a precedent for later developments		
9.4	Have cumulative effects due to proximity to other existing or planned projects with similar effects		

## (III) Environmental Sensitivity

S.No.	Areas	Name/ Identity	Aerial distance (within 15 km.) Proposed project location boundary
1	Areas protected under international conventions, national or local legislation for their ecological, landscape, cultural or other related value		

2	Areas which are important or sensitive for ecological reasons - Wetlands, watercourses or other water bodies, coastal zone, biospheres,		
3	mountains, forests  Areas used by protected, important or sensitive species of flora or fauna for breeding, nesting, foraging, resting, over wintering, migration		
4	Inland, coastal, marine or underground waters		
5	State, National boundaries		
6	Routes or facilities used by the public for access to recreation or other tourist, pilgrim areas		
7	Defence installations		
8	Densely populated or built-up area		
9	Areas occupied by sensitive man-made land uses (hospitals, schools, places of worship, community facilities)		
10	Areas containing important, high quality or scarce resources (ground water resources, surface resources, forestry, agriculture, fisheries, tourism, minerals)		
11	Areas already subjected to pollution or environmental damage. (those where existing legal environmental standards are exceeded)		
12	Areas susceptible to natural hazard which could cause the project to present environmental problems (earthquakes, subsidence, landslides, erosion, flooding or extreme or adverse climatic conditions)		

## (IV). Proposed Terms of Reference for EIA studies

#### APPENDIX II

#### (See paragraph 6)

FORM-1 A (only for construction projects listed under item 8 of the Schedule)

#### CHECK LIST OF ENVIRONMENTAL IMPACTS

(Project proponents are required to provide full information and wherever necessary attach explanatory notes with the Form and submit along with proposed environmental management plan & monitoring programme)

#### 1. LAND ENVIRONMENT

#### (Attach panoramic view of the project site and the vicinity)

- 1.1. Will the existing landuse get significantly altered from the project that is not consistent with the surroundings? (Proposed landuse must conform to the approved Master Plan / Development Plan of the area. Change of landuse if any and the statutory approval from the competent authority be submitted). Attach Maps of (i) site location, (ii) surrounding features of the proposed site (within 500 meters) and (iii)the site (indicating levels & contours) to appropriate scales. If not available attach only conceptual plans.
- 1.2. List out all the major project requirements in terms of the land area, built up area, water consumption, power requirement, connectivity, community facilities, parking needs etc.
- 1.3. What are the likely impacts of the proposed activity on the existing facilities adjacent to the proposed site? (Such as open spaces, community facilities, details of the existing landuse, disturbance to the local ecology).
- 1.4. Will there be any significant land disturbance resulting in erosion, subsidence & instability? (Details of soil type, slope analysis, vulnerability to subsidence, seismicity etc may be given).
- 1.5. Will the proposal involve alteration of natural drainage systems? (Give details on a contour map showing the natural drainage near the proposed project site)
- 1.6. What are the quantities of earthwork involved in the construction activity-cutting, filling, reclamation etc. (Give details of the quantities of earthwork involved, transport of fill materials from outside the site etc.)
- 1.7. Give details regarding water supply, waste handling etc during the construction period.
- 1.8. Will the low lying areas & wetlands get altered? (Provide details of how low lying and wetlands are getting modified from the proposed activity)
- 1.9. Whether construction debris & waste during construction cause health hazard? (Give quantities of various types of wastes generated during construction including the construction labour and the means of disposal)

#### 2. WATER ENVIRONMENT

2.1. Give the total quantity of water requirement for the proposed project with the breakup of requirements for various uses. How will the water requirement met? State the sources & quantities and furnish a water balance statement.

- 2.2. What is the capacity (dependable flow or yield) of the proposed source of water?
- 2.3. What is the quality of water required, in case, the supply is not from a municipal source? (Provide physical, chemical, biological characteristics with class of water quality)
- 2.4. How much of the water requirement can be met from the recycling of treated wastewater? (Give the details of quantities, sources and usage)
- 2.5. Will there be diversion of water from other users? (Please assess the impacts of the project on other existing uses and quantities of consumption)
- 2.6. What is the incremental pollution load from wastewater generated from the proposed activity? (Give details of the quantities and composition of wastewater generated from the proposed activity)
- 2.7. Give details of the water requirements met from water harvesting? Furnish details of the facilities created.
- 2.8. What would be the impact of the land use changes occurring due to the proposed project on the runoff characteristics (quantitative as well as qualitative) of the area in the post construction phase on a long term basis? Would it aggravate the problems of flooding or water logging in any way?
- 2.9. What are the impacts of the proposal on the ground water? (Will there be tapping of ground water; give the details of ground water table, recharging capacity, and approvals obtained from competent authority, if any)
- 2.10. What precautions/measures are taken to prevent the run-off from construction activities polluting land & aquifers? (Give details of quantities and the measures taken to avoid the adverse impacts)
- 2.11. How is the storm water from within the site managed?(State the provisions made to avoid flooding of the area, details of the drainage facilities provided along with a site layout indication contour levels)
- 2.12. Will the deployment of construction labourers particularly in the peak period lead to unsanitary conditions around the project site (Justify with proper explanation)
- 2.13. What on-site facilities are provided for the collection, treatment & safe disposal of sewage? (Give details of the quantities of wastewater generation, treatment capacities with technology & facilities for recycling and disposal)
- 2.14. Give details of dual plumbing system if treated waste used is used for flushing of toilets or any other use.

#### 3. VEGETATION

3.1. Is there any threat of the project to the biodiversity? (Give a description of the local ecosystem with it's unique features, if any)

- 3.2. Will the construction involve extensive clearing or modification of vegetation? (Provide a detailed account of the trees & vegetation affected by the project)
- 3.3. What are the measures proposed to be taken to minimize the likely impacts on important site features (Give details of proposal for tree plantation, landscaping, creation of water bodies etc along with a layout plan to an appropriate scale)

#### 4. FAUNA

- 4.1. Is there likely to be any displacement of fauna- both terrestrial and aquatic or creation of barriers for their movement? Provide the details.
- 4.2. Any direct or indirect impacts on the avifauna of the area? Provide details.
- 4.3. Prescribe measures such as corridors, fish ladders etc to mitigate adverse impacts on fauna

#### **5. AIR ENVIRONMENT**

- 5.1. Will the project increase atmospheric concentration of gases & result in heat islands? (Give details of background air quality levels with predicted values based on dispersion models taking into account the increased traffic generation as a result of the proposed constructions)
- 5.2. What are the impacts on generation of dust, smoke, odorous fumes or other hazardous gases? Give details in relation to all the meteorological parameters.
- 5.3. Will the proposal create shortage of parking space for vehicles? Furnish details of the present level of transport infrastructure and measures proposed for improvement including the traffic management at the entry & exit to the project site.
- 5.4. Provide details of the movement patterns with internal roads, bicycle tracks, pedestrian pathways, footpaths etc., with areas under each category.
- 5.5. Will there be significant increase in traffic noise & vibrations? Give details of the sources and the measures proposed for mitigation of the above.
- 5.6. What will be the impact of DG sets & other equipment on noise levels & vibration in & ambient air quality around the project site? Provide details.

#### 6. AESTHETICS

- 6.1. Will the proposed constructions in any way result in the obstruction of a view, scenic amenity or landscapes? Are these considerations taken into account by the proponents?
- 6.2. Will there be any adverse impacts from new constructions on the existing structures? What are the considerations taken into account?
- 6.3. Whether there are any local considerations of urban form & urban design influencing the design criteria? They may be explicitly spelt out.
- 6.4. Are there any anthropological or archaeological sites or artefacts nearby? State if any other significant features in the vicinity of the proposed site have been considered.

#### 7. SOCIO-ECONOMIC ASPECTS

7.1. Will the proposal result in any changes to the demographic structure of local population? Provide the details.

- 7.2. Give details of the existing social infrastructure around the proposed project.
- 7.3. Will the project cause adverse effects on local communities, disturbance to sacred sites or other cultural values? What are the safeguards proposed?

#### 8. BUILDING MATERIALS

- 8.1. May involve the use of building materials with high-embodied energy. Are the construction materials produced with energy efficient processes? (Give details of energy conservation measures in the selection of building materials and their energy efficiency)
- 8.2. Transport and handling of materials during construction may result in pollution, noise & public nuisance. What measures are taken to minimize the impacts?
- 8.3. Are recycled materials used in roads and structures? State the extent of savings achieved?
- 8.4. Give details of the methods of collection, segregation & disposal of the garbage generated during the operation phases of the project.

#### 9. ENERGY CONSERVATION

- 9.1. Give details of the power requirements, source of supply, backup source etc. What is the energy consumption assumed per square foot of built-up area? How have you tried to minimize energy consumption?
- 9.2. What type of, and capacity of, power back-up to you plan to provide?
- 9.3. What are the characteristics of the glass you plan to use? Provide specifications of its characteristics related to both short wave and long wave radiation?
- 9.4. What passive solar architectural features are being used in the building? Illustrate the applications made in the proposed project.
- 9.5. Does the layout of streets & buildings maximise the potential for solar energy devices? Have you considered the use of street lighting, emergency lighting and solar hot water systems for use in the building complex? Substantiate with details.
- 9.6. Is shading effectively used to reduce cooling/heating loads? What principles have been used to maximize the shading of Walls on the East and the West and the Roof? How much energy saving has been effected?
- 9.7. Do the structures use energy-efficient space conditioning, lighting and mechanical systems? Provide technical details. Provide details of the transformers and motor efficiencies, lighting intensity and air-conditioning load assumptions? Are you using CFC and HCFC free chillers? Provide specifications.
- 9.8. What are the likely effects of the building activity in altering the micro-climates? Provide a self assessment on the likely impacts of the proposed construction on creation of heat island & inversion effects?

- 9.9. What are the thermal characteristics of the building envelope? (a) roof; (b) external walls; and (c) fenestration? Give details of the material used and the U-values or the R values of the individual components.
- 9.10. What precautions & safety measures are proposed against fire hazards? Furnish details of emergency plans.
- 9.11. If you are using glass as wall material provides details and specifications including emissivity and thermal characteristics.
- 9.12. What is the rate of air infiltration into the building? Provide details of how you are mitigating the effects of infiltration.
- 9.13. To what extent the non-conventional energy technologies are utilised in the overall energy consumption? Provide details of the renewable energy technologies used.

#### 10. Environment Management Plan

The Environment Management Plan would consist of all mitigation measures for each item wise activity to be undertaken during the construction, operation and the entire life cycle to minimize adverse environmental impacts as a result of the activities of the project. It would also delineate the environmental monitoring plan for compliance of various environmental regulations. It will state the steps to be taken in case of emergency such as accidents at the site including fire.

## APPENDIX III

## (See paragraph 7

### GENERIC STRUCTURE OF ENVIRONMENTAL IMPACT ASSESSENT DOCUMENT

S.NO	EIA STRUCTURE	CONTENTS
1.	Introduction	Purpose of the report
		Identification of project & project proponent
		• Brief description of nature, size, location of the project and its importance to the country, region
		• Scope of the study – details of regulatory scoping carried out (As per Terms of Reference)
2.	Project Description	• Condensed description of those aspects of the project (based on project feasibility study), likely to cause environmental effects. Details should be provided to give clear picture of the following:
		Type of project
		Need for the project
		• Location (maps showing general location, specific location, project boundary & project site layout)
		• Size or magnitude of operation (incl. Associated activities required by or for the project
		Proposed schedule for approval and implementation
		Technology and process description
		• Project description. Including drawings showing project layout, components of project etc. Schematic representations of the feasibility drawings which give information important for EIA purpose
		• Description of mitigation measures incorporated into the project to meet environmental standards, environmental operating conditions, or other EIA requirements (as required by the scope)
		Assessment of New & untested technology for the risk of technological failure

3.	Description of the	Study area, period, components & methodology
	Environment	• Establishment of baseline for valued environmental components, as identified in the scope
		Base maps of all environmental components
4.	Anticipated Environmental Impacts & Mitigation Measures	• Details of Investigated Environmental impacts due to project location, possible accidents, project design, project construction, regular operations, final decommissioning or rehabilitation of a completed project
		• Measures for minimizing and / or offsetting adverse impacts identified
		• Irreversible and Irretrievable commitments of environmental components
		Assessment of significance of impacts (Criteria for determining significance, Assigning significance)
		Mitigation measures
5.	Analysis of Alternatives (Technology & Site)	• In case, the scoping exercise results in need for alternatives:
		Description of each alternative
		Summary of adverse impacts of each alternative
		Mitigation measures proposed for each alternative and
		Selection of alternative
6.	Environmental Monitoring Program	• Technical aspects of monitoring the effectiveness of mitigation measures (incl. Measurement methodologies, frequency, location, data analysis, reporting schedules, emergency procedures, detailed budget & procurement schedules)
7.	Additional Studies	Public Consultation
		Risk assessment
		Social Impact Assessment. R&R Action Plans
8.	Project Benefits	<ul> <li>Improvements in the physical infrastructure</li> <li>Improvements in the social infrastructure</li> <li>Employment potential –skilled; semi-skilled and unskilled</li> <li>Other tangible benefits</li> </ul>

9.	Environmental Cost	If recommended at the Scoping stage
	Benefit Analysis	
10.	EMP	• Description of the administrative aspects of ensuring
		that mitigative measures are implemented and their
		effectiveness monitored, after approval of the EIA
11	Summary & Conclusion	• Overall justification for implementation of the project
	(This will constitute the	
	summary of the EIA	• Explanation of how, adverse effects have been
	Report )	mitigated
	_	
12.	Disclosure of	• The names of the Consultants engaged with their
	Consultants engaged	brief resume and nature of Consultancy rendered

## APPENDIX III A (See paragraph 7)

## CONTENTS OF SUMMARY ENVIRONMENTAL IMPACT ASSESSMENT

The Summary EIA shall be a summary of the full EIA Report condensed to ten A-4 size pages at the maximum. It should necessarily cover in brief the following Chapters of the full EIA Report: -

- 1. Project Description
- 2. Description of the Environment
- 3. Anticipated Environmental impacts and mitigation measures
- 4. Environmental Monitoring Programme
- 5. Additional Studies
- 6. Project Benefits
- 7. Environment Management Plan

#### APPENDIX IV

(See paragraph 7)

#### PROCEDURE FOR CONDUCT OF PUBLIC HEARING

1.0 The Public Hearing shall be arranged in a systematic, time bound and transparent manner ensuring widest possible public participation at the project site(s) or in its close proximity District -wise, by the concerned State Pollution Control Board (SPCB) or the Union Territory Pollution Control Committee (UTPCC).

#### 2. 0 The Process:

- 2.1 The Applicant shall make a request through a simple letter to the Member Secretary of the SPCB or Union Territory Pollution Control Committee, in whose jurisdiction the project is located, to arrange the public hearing within the prescribed statutory period. In case the project site is extending beyond a State or Union Territory, the public hearing is mandated in each State or Union Territory in which the project is sited and the Applicant shall make separate requests to each concerned SPCB or UTPCC for holding the public hearing as per this procedure.
- 2.2 The Applicant shall enclose with the letter of request, at least 10 hard copies and an equivalent number of soft (electronic) copies of the draft EIA Report with the generic structure given in Appendix III including the Summary Environment Impact Assessment report in English and in the local language, prepared strictly in accordance with the Terms of Reference communicated after Scoping (Stage-2). Simultaneously the applicant shall arrange to forward copies, one hard and one soft, of the above draft EIA Report along with the Summary EIA report to the Ministry of Environment and Forests and to the following authorities or offices, within whose jurisdiction the project will be located:
  - (a) District Magistrate/s
  - (b) Zila Parishad or Municipal Corporation
  - (c) District Industries Office
  - (d) Concerned Regional Office of the Ministry of Environment and Forests
- 2.3 On receiving the draft Environmental Impact Assessment report, the above-mentioned authorities except the MoEF, shall arrange to widely publicize it within their respective jurisdictions requesting the interested persons to send their comments to the concerned regulatory authorities. They shall also make available the draft EIA Report for inspection electronically or otherwise to the public during normal office hours till the Public Hearing is over. The Ministry of Environment and Forests shall promptly display the Summary of the draft Environmental Impact Assessment report on its website, and also make the full draft EIA available for reference at a notified place during normal office hours in the Ministry at Delhi.
- 2.4 The SPCB or UTPCC concerned shall also make similar arrangements for giving publicity about the project within the State/Union Territory and make available the Summary of the draft Environmental Impact Assessment report (Appendix III A) for inspection in select offices or public libraries or panchayats etc. They shall also additionally

make available a copy of the draft Environmental Impact Assessment report to the above five authorities/offices viz, Ministry of Environment and Forests, District Magistrate etc.

#### 3.0 Notice of Public Hearing:

- 3.1 The Member-Secretary of the concerned SPCB or UTPCC shall finalize the date, time and exact venue for the conduct of public hearing within 7(seven) days of the date of receipt of the draft Environmental Impact Assessment report from the project proponent, and advertise the same in one major National Daily and one Regional vernacular Daily. A minimum notice period of 30(thirty) days shall be provided to the public for furnishing their responses;
- 3.2 The advertisement shall also inform the public about the places or offices where the public could access the draft Environmental Impact Assessment report and the Summary Environmental Impact Assessment report before the public hearing.
- 3.3 No postponement of the date, time, venue of the public hearing shall be undertaken, unless some untoward emergency situation occurs and only on the recommendation of the concerned District Magistrate the postponement shall be notified to the public through the same National and Regional vernacular dailies and also prominently displayed at all the identified offices by the concerned SPCB or Union Territory Pollution Control Committee;
- 3.4 In the above exceptional circumstances fresh date, time and venue for the public consultation shall be decided by the Member –Secretary of the concerned SPCB or UTPCC only in consultation with the District Magistrate and notified afresh as per procedure under 3.1 above.

#### 4.0 The Panel

4.1 The District Magistrate or his or her representative not below the rank of an Additional District Magistrate assisted by a representative of SPCB or UTPCC, shall supervise and preside over the entire public hearing process.

#### 5.0 Videography

5.1 The SPCB or UTPCC shall arrange to video film the entire proceedings. A copy of the videotape or a CD shall be enclosed with the public hearing proceedings while forwarding it to the Regulatory Authority concerned.

#### 6.0 Proceedings

- 6.1 The attendance of all those who are present at the venue shall be noted and annexed with the final proceedings.
- 6.2 There shall be no quorum required for attendance for starting the proceedings.
- A representative of the applicant shall initiate the proceedings with a presentation on the project and the Summary EIA report.
- 6.4 Every person present at the venue shall be granted the opportunity to seek information or clarifications on the project from the Applicant. The summary of the public

hearing proceedings accurately reflecting all the views and concerns expressed shall be recorded by the representative of the SPCB or UTPCC and read over to the audience at the end of the proceedings explaining the contents in the vernacular language and the agreed minutes shall be signed by the District Magistrate or his or her representative on the same day and forwarded to the SPCB/UTPCC concerned.

- 6.5 A Statement of the issues raised by the public and the comments of the Applicant shall also be prepared in the local language and in English and annexed to the proceedings:
- The proceedings of the public hearing shall be conspicuously displayed at the office of the Panchyats within whose jurisdiction the project is located, office of the concerned Zila Parishad, District Magistrate ,and the SPCB or UTPCC. The SPCB or UTPCC shall also display the proceedings on its website for general information. Comments, if any, on the proceedings which may be sent directly to the concerned regulatory authorities and the Applicant concerned.

# 7.0 Time period for completion of public hearing

- The public hearing shall be completed within a period of 45 (forty five) days from date of receipt of the request letter from the Applicant. Therefore the SPCB or UTPCC concerned shall sent the public hearing proceedings to the concerned regulatory authority within 8(eight) days of the completion of the public hearing .The applicant may also directly forward a copy of the approved public hearing proceedings to the regulatory authority concerned along with the final Environmental Impact Assessment report or supplementary report to the draft EIA report prepared after the public hearing and public consultations.
- 7.2 If the SPCB or UTPCC fails to hold the public hearing within the stipulated 45(forty five) days, the Central Government in Ministry of Environment and Forests for Category 'A' project or activity and the State Government or Union Territory Administration for Category 'B' project or activity at the request of the SEIAA, shall engage any other agency or authority to complete the process, as per procedure laid down in this notification.

# APPENDIX –V (See paragraph 7)

#### PROCEDURE PRESCRIBED FOR APPRAISAL

- 1. The applicant shall apply to the concerned regulatory authority through a simple communication enclosing the following documents where public consultations are mandatory: -
- Final Environment Impact Assessment Report [20(twenty) hard copies and 1 (one) soft copy)]
- A copy of the video tape or CD of the public hearing proceedings
- A copy of final layout plan (20 copies)
- A copy of the project feasibility report (1 copy)
- 2. The Final EIA Report and the other relevant documents submitted by the applicant shall be scrutinized in office within 30 days from the date of its receipt by the concerned Regulatory Authority strictly with reference to the TOR and the inadequacies noted shall be communicated electronically or otherwise in a single set to the Members of the EAC /SEAC enclosing a copy each of the Final EIA Report including the public hearing proceedings and other public responses received along with a copy of Form -1or Form 1A and scheduled date of the EAC /SEAC meeting for considering the proposal .
- 3. Where a public consultation is not mandatory and therefore a formal EIA study is not required, the appraisal shall be made on the basis of the prescribed application Form 1 and a pre-feasibility report in the case of all projects and activities other than Item 8 of the Schedule .In the case of Item 8 of the Schedule, considering its unique project cycle, the EAC or SEAC concerned shall appraise all Category B projects or activities on the basis of Form 1, Form 1A and the conceptual plan and stipulate the conditions for environmental clearance . As and when the applicant submits the approved scheme /building plans complying with the stipulated environmental clearance conditions with all other necessary statutory approvals, the EAC /SEAC shall recommend the grant of environmental clearance to the competent authority.
- 4. Every application shall be placed before the EAC /SEAC and its appraisal completed within 60 days of its receipt with requisite documents / details in the prescribed manner.
- 5. The applicant shall be informed at least 15 (fifteen) days prior to the scheduled date of the EAC /SEAC meeting for considering the project proposal.
- 6. The minutes of the EAC /SEAC meeting shall be finalised within 5 working days of the meeting and displayed on the website of the concerned regulatory authority. In case the project or activity is recommended for grant of EC, then the minutes shall clearly list out the specific environmental safeguards and conditions. In case the recommendations are for rejection, the reasons for the same shall also be explicitly stated.

.

#### APPENDIX VI

#### (See paragraph 5)

COMPOSITION OF THE SECTOR/ PROJECT SPECIFIC EXPERT APPRAISAL COMMITTEE (EAC) FOR CATEGORY A PROJECTS AND THE STATE/UT LEVEL EXPERT APPRAISAL COMMITTEES (SEACs) FOR CATEGORY B PROJECTS TO BE CONSTITUTED BY THE CENTRAL GOVERNMENT`

1. The Expert Appraisal Committees (EAC(s) and the State/UT Level Expert Appraisal Committees (SEACs) shall consist of only professionals and experts fulfilling the following eligibility criteria:

**Professional:** The person should have at least (i) 5 years of formal University training in the concerned discipline leading to a MA/MSc Degree, or (ii) in case of Engineering /Technology/Architecture disciplines, 4 years formal training in a professional training course together with prescribed practical training in the field leading to a B.Tech/B.E./B.Arch. Degree, or (iii) Other professional degree (e.g. Law) involving a total of 5 years of formal University training and prescribed practical training, or (iv) Prescribed apprenticeship/article ship and pass examinations conducted by the concerned professional association (e.g. Chartered Accountancy ), or (v) a University degree, followed by 2 years of formal training in a University or Service Academy (e.g. MBA/IAS/IFS). In selecting the individual professionals, experience gained by them in their respective fields will be taken note of.

**Expert:** A professional fulfilling the above eligibility criteria with at least 15 years of relevant experience in the field, or with an advanced degree (e.g. Ph.D.) in a concerned field and at least 10 years of relevant experience.

**Age:** Below 70 years. However, in the event of the non-availability of /paucity of experts in a given field, the maximum age of a member of the Expert Appraisal Committee may be allowed up to 75 years

- 2. The Members of the EAC shall be Experts with the requisite expertise and experience in the following fields /disciplines. In the event that persons fulfilling the criteria of "Experts" are not available, Professionals in the same field with sufficient experience may be considered:
- Environment Quality Experts: Experts in measurement/monitoring, analysis and interpretation of data in relation to environmental quality
- **Sectoral Experts in Project Management**: Experts in Project Management or Management of Process/Operations/Facilities in the relevant sectors.
- Environmental Impact Assessment Process Experts: Experts in conducting and carrying out Environmental Impact Assessments (EIAs) and preparation of Environmental Management Plans (EMPs) and other Management plans and who have wide expertise and knowledge of predictive techniques and tools used in the EIA process
- Risk Assessment Experts
- Life Science Experts in floral and faunal management
- Forestry and Wildlife Experts

#### • Environmental Economics Expert with experience in project appraisal

- 3. The Membership of the EAC shall not exceed 15 (fifteen) regular Members. However the Chairperson may co-opt an expert as a Member in a relevant field for a particular meeting of the Committee.
- 4. The Chairperson shall be an outstanding and experienced environmental policy expert or expert in management or public administration with wide experience in the relevant development sector.
- 5. The Chairperson shall nominate one of the Members as the Vice Chairperson who shall preside over the EAC in the absence of the Chairman /Chairperson.
- 6. A representative of the Ministry of Environment and Forests shall assist the Committee as its Secretary.
- 7. The maximum tenure of a Member, including Chairperson, shall be for 2 (two) terms of 3 (three) years each.
- 8. The Chairman / Members may not be removed prior to expiry of the tenure without cause and proper enquiry.

#### Annexure-12

## FORM –8 FOR DISPOSAL OF BATTERIES MINISTRY OF ENVIRONMENT AND FORESTS NOTIFICATION

New Delhi, the 16th May, 2001

#### FORM - VIII

[see rule 10 (2)(ii)]

# FORM FOR FILING RETURNS OF USED BATTERIES

[To be submitted by the bulk consumer to the State Pollution Control Board (SPCB) by 30<sup>th</sup> June (for the period October-March) and 31<sup>st</sup> December (for the period April-September) every year]

1.	Name and address of the bulk consumer	
2.	Name of the Authorised person and full address with telephone and fax number	
3.	Number of new batteries of different categories purchased from the manufacturer / importer / dealer or any other agency during October-March and April-September Category: Automotives Four wheeler Two wheeler Industrial UPS Motive Power Stand-by Others	(i) No. of Batteries (ii) Approximate weight (in Metric Tonnes)
4.	Number or used batteries of categories mentioned in Sl. No. 3 and Tonnage of scrap sent to manufacturer / dealer / importer / registered recycler / or any other agency to whom the used batteries scrap was sent	

Place	Signature of the authorised person
Date	

Enclose list of manufacture / dealer / importer / registered recyclers / or any other agency to whom the used batteries scrap was sent.

# MINISTRY OF ENVIRONMENT AND FORESTS NOTIFICATION

New Delhi, the 24th September, 2008

S.O. 2265(E).—Whereas the draft rules, namely, the Hazardous Material (Management, Handling and Transboundary Movement) Rules 2007 was published by the Government of India in the Ministry of Environment and Forest vide number S.O.1676(E), dated 28<sup>th</sup> September, 2007 in the Gazette of India, Extraordinary of the same date inviting objection and suggestions from all persons likely to be affected thereby, before the expiry of the period of sixty days from the date on which copies of the Gazette containing the said notification were made available to the public;

AND WHEREAS copies of the said Gazette were made available to the public on the 28th day of September, 2007;

AND WHEREAS the objections and suggestions received within the said period from the public in respect of the said draft rules have been duly considered by the Central Government;

NOW, THEREFORE, in exercise of the powers conferred by sections 6, 8 and 25 of the Environment (Protection) Act, 1986 (29 of 1986), and in supersession of the Hazardous Wastes (Management and Handling) Rules, 1989, excepts in respect of things done or omitted to be done before such supersession, the Central Government hereby makes the following rules, namely:-

#### CHAPTER - I PRELIMINARY

- Short title and commencement: (1) These rules may be called the Hazardous Wastes(Management, Handling and Transboundary Movement) Rules, 2008.
- (2) They shall come into force on the date of their publication in the official Gazette.
- 2. Application: These rules shall apply to the handling of hazardous wastes as specified in Schedules and shall not apply to -
- (a) waste-water and exhaust gases as covered under the provisions of the Water (Prevention and Control of Pollution) Act, 1974 (6 of 1974) and the Air (Prevention and Control of Pollution) Act, 1981 (14 of 1981) and the rules made thereunder;

- (b) wastes arising out of the operation from ships beyond five kilometres of the relevant baseline as covered under the provisions of the Merchant Shipping Act, 1958 (44 of 1958) and the rules made thereunder;
- (c) radio-active wastes as covered under the provisions of the Atomic Energy Act, 1962 (33 of 1962) and the rules made thereunder;
- (d) bio-medical wastes covered under the Bio-Medical Wastes (Management and Handling) Rules, 1998 made under the Act; and
- (e) wastes covered under the Municipal Solid Wastes (Management and Handling) Rules, 2000 made under the Act;
- 3. Definitions: (1) In these rules, unless the context otherwise requires, -
- (a) "Act" means the Environment (Protection) Act, 1986 (29 of 1986);
- (b)"authorisation" means permission for generation, handling, collection, reception, treatment, transport, storage, recycling, reprocessing, recovery, reuse and disposal of hazardous wastes granted under sub-rule (4) of rule 5;
- ( c ) "Basel Convention" is the United Nations Environment Programme Convention on the Control of Transboundary Movement of Hazardous Wastes and their Disposal;
- (d) "Central Pollution Control Board" means the Central Pollution Control Board constituted under subsection (1) of section 3 of the Water (Prevention and Control of Pollution) Act, 1974 (6 of 1974);
- (e) "disposal" means any operation which does not lead to recycling, recovery or reuse and includes physico chemical, biological treatment, incineration and disposal in secured landfill;
- (f) "export" with its grammatical variations and cognate expressions, means taking out of India to a place outside India;
- (g) "exporter" means any person under the jurisdiction of the exporting country who exports hazardous waste including the country, which exports hazardous waste;
- ( h ) "environmentally sound management of hazardous wastes" means taking all steps required to ensure that the hazardous wastes are managed in a manner which shall protect health and the environment against the adverse effects which may result from such waste;
- (i) "environmentally sound technologies" means any technology approved by the Central Government from time to time;
- ( j ) "facility" means any establishment wherein the processes incidental to the handling, collection, reception, treatment, storage, recycling, recovery, reuse and disposal of hazardous wastes are carried out;
- ( k ) "Form" means a form appended to these rules;

- (1) "hazardous waste" means any waste which by reason of any of its physical, chemical, reactive, toxic, flammable, explosive or corrosive characteristics causes danger or is likely to cause danger to health or environment, whether alone or when in contact with other wastes or substances, and shall include
  - (1) waste specified under column (3) of Schedule-I,
  - (ii) wastes having constituents specified in Schedule-II if their concentration is equal to or more than the limit indicated in the said Schedule, and
  - (iii) wastes specified in Part A or Part B of the Schedule-III in respect of import or export of such wastes in accordance with rules 12,13 and 14 or the wastes other than those specified in Part A or Part B if they possess any of the hazardous characteristics specified in Part C of that Schedule;
- ( m ) "hazardous waste site" means a place of collection, reception, treatment, storage of hazardous wastes and its disposal to the environment which is approved by the competent authority;
- (n) "import" with its grammatical variations and cognate expressions, means bringing into India from a place outside India;
- ( e) "importer" means an occupier or any person who imports hazardous waste;
- (p) "manifest" means transporting document prepared and signed by the occupier or his representative authorized in accordance with the provisions of these rules.
- (q) "occupier" in relation to any factory or premises, means a person who has, control over the affairs of the factory or the premises and includes in relation to any hazardous waste the person in possession of the hazardous waste;
- (r) "operator of disposal facility" means a person who owns or operates a facility for collection, reception, treatment, storage or disposal of hazardous wastes;
- ( s ) "recycler or reprocessor or actual user " means an occupier who procures and processes hazardous waste for recycling or recovery or re-use;
- (1) "recycling" means reclamation and reprocessing of hazardous waste in an environmentally sound manner for the original purpose or for other purposes;
- ( u) "reuse" means use of hazardous waste for the purpose of its original use or other use;
- (v) "recovery" means any operation in the recycling activity wherein specific materials are recovered;

- ( w ) "Schedule" means a Schedule appended to these rules;
- (x) "State Government" in relation to a Union territory means, the Administrator thereof appointed under article 239 of the Constitution;
- (y) "State Pollution Control Board means the State Pollution Control Board or the Pollution Control Committee constituted under sub-section (1) of section 4 of the Water(Prevention and Control of Pollution) Act, 1974 (6 of 1974);
- (z) "storage" means storing any hazardous waste for a temporary period, at the end of which such waste is processed or disposed of;
- ( za ) "transboundary movement" means any movement of hazardous wastes from an area under the jurisdiction of one country to or through an area under the jurisdiction of another country or to or through an area not under the jurisdiction of any country, provided at least two countries are involved in the movement:
- ( zb ) "transport" means off-site movement of hazardous wastes by air, rail, road or water;
- ( zc ) "transporter" means a person engaged in the off-site transportation of hazardous waste by air, rail, road or water;
- ( zd ) "treatment" means a method, technique or process, designed to modify the physical, chemical or biological characteristics or composition of any hazardous waste so as to reduce its potential to cause harm:
- ( ze ) "used oil" means any oil -
  - (a) derived from crude oil or mixtures containing synthetic oil including used engine oil, gear oil, hydraulic oil, turbine oil, compressor oil, industrial gear oil, heat transfer oil, transformer oil, spent oil and their tank bottom sludges; and
  - (b) suitable for reprocessing, if it meets the specification laid down in Part-A of Schedule -V but does not include waste oil;
- (zf) "waste oil" means any oil which includes spills of crude oil, emulsions, tank bottom sludge and slop oil generated from petroleum refineries, installations or ships and can be used as fuel in furnaces for energy recovery, if it meets the specifications laid down in Part B of Schedule-5 either as such or after reprocessing.

Words and expressions used in these rules and not defined but defined in the Act shall have the meanings respectively assigned to them in the Act.

# CHAPTER II PROCEDURE FOR HANDLING HAZARDOUS WASTES

# Responsibilities of the occupier for handling of hazardous wastes.—

- The occupier shall be responsible for safe and environmentally sound handling of hazardous wastes generated in his establishment.
- (2) The hazardous wastes generated in the establishment of an occupier shall be sent or sold to a recycler or re-processor or re-user registered or authorized under these rules or shall be disposed of in an authorized disposal facility.
- (3) The hazardous wastes transported from an occupier's establishment to a recycler for recycling or reuse or reprocessing or to an authorized facility for disposal shall be transported in accordance with the provisions of these rules.
- (4) The occupier or any other person acting on his behalf who intends to get his hazardous wastes treated and disposed of by the operator of a Treatment, Storage and Disposal Facility shall give to the operator of a facility, such information as may be determined by the State Pollution Control Board.
- (5) The occupier shall take all adequate steps while handling hazardous wastes to:
  - contain contaminants and prevent accidents and limit their consequences on human beings and the environment; and
  - (ii) provide persons working on the site with the training, equipment and the information necessary to ensure their safety.

# 5. Grant of authorization for handling hazardous wastes.

- (1) Every person who is engaged in generation, processing, treatment, package, storage, transportation, use, collection, destruction, conversion, offering for sale, transfer or the like of the hazardous waste shall require to obtain an authorization from the State Pollution Control Board.
- (2) The hazardous waste shall be collected, treated, re-cycled, re-processed, stored or disposed of only in such facilities as may be authorized by the State Pollution Control Board for the purpose.

(3) Every person engaged in generation, processing, treatment, package, storage, transportation, use, collection, destruction, conversion, offering for sale, transfer or the like of the hazardous waste or occupier of the facility shall make an application in Form 1 to the State Pollution Control Board for authorization within a period of sixty days from the date of commencement of these rules:

Provided that any person authorized under the provisions of the Hazardous Waste (Management and Handling) Rules, 1989, prior to the date of coming into force of these rules, shall not require to make an application for authorization till the period of expiry of such authorization.

- (4) On receipt of the application complete in all respects for the authorization, the State Pollution Control Board may, after such inquiry as it considers necessary and on being satisfied that the applicant possesses appropriate facilities, technical capabilities and equipment to handle hazardous waste safely, grant within a period of one hundred and twenty days an authorization in Form 2 to the applicant which shall be valid for a period of five years and shall be subject to such conditions as may be laid down therein.
- (5) The State Pollution Control Board may after giving reasonable opportunity of being heard to the applicant refuse to grant any authorization.
- (6) Every person authorized under these rules shall maintain the record of hazardous wastes handled by him in Form 3 and prepare and submit to the State Pollution Control Board, an annual return containing the details specified in Form 4 on or before the 30<sup>th</sup> day of June following to the financial year to which that return relates.
- (7) An application for the renewal of an authorization shall be made in Form 1, before its expiry and the State Pollution Control Board may renew the authorization after examining each case on merit subject to the condition that there has been no report of violation of the provisions of the Act or the rules made thereunder or conditions specified in the authorization.
- (8) The occupier or operator of the facility shall take all the steps, wherever required, for reduction and prevention of the waste generated or for recycling or reuse and comply the conditions specified in the authorization.
- (9) The State Pollution Control Board shall maintain a register containing particulars of the conditions imposed under these rules for management of hazardous waste, and it shall be open for inspection during office hours to any person interested or affected or a person authorized by him on his behalf.

# 6. Power to suspend or cancel an authorization.

- (1) The State Pollution Control Board, may, if in its opinion the holder of the authorization has failed to comply with any of the conditions of the authorization or with any provisions of the Act or these rules and after giving him a reasonable opportunity of being heard and after recording reasons thereof in writing cancel or suspend the authorization issued under rule - 4 for such period as it considers necessary in the public interest.
- (2) Upon suspension or cancellation of the authorization the State Pollution Control Board may give directions to the person whose authorization has been suspended or cancelled for the safe storage of the hazardous wastes, and such person shall comply with such directions.

# 7. Storage of Hazardous Waste.

The occupiers, recyclers, re-processors, re-users, and operators of facilities may store the (1) hazardous wastes for a period not exceeding ninety days and shall maintain a record of sale, transfer, storage, recycling and reprocessing of such wastes and make these records available for inspection:

Provided that the State Pollution Control Board may extend the said period in following cases, namely:-

small generators up to ten tones per annum; (i)

recyclers, re-processors and facility operators up to six months of their (ii) annual capacity;

generators who do not have access to any Treatment, Storage, Disposal (iii)

Facility in the concerned State; or

the waste which needs to be specifically stored for development of a (iv) . process for its recycling, reusc.

#### CHAPTER - III

# PROCEDURE FOR RECYCLING, REPROCESSING OR REUSE OF HAZARDOUS WASTES

# 8. Procedure for grant of registration :

- Every person desirous of recycling or reprocessing the hazardous waste specified in Schedule -IV may make an application in Form 5 accompanied with a copy each of the following documents for the grant or renewal of the registration:
  - consent to establish granted by the State Pollution Control Board under the Water (Prevention and Control of Pollution) Act, 1974 ( 25 of 1974) and the Air (Prevention and Control of Pollution) Act, 1981( 21 of 1981);

- (b) certificate of registration issued by the District Industries Centre or any other government agency authorised in this regard;
- (c) proof of installed capacity of plant and machinery issued by the District Industries Centre or any other government agency authorised in this behalf; and
- (d) in case of renewal, certificate of compliance of effluent, emission standards and treatment and disposal of hazardous wastes, as applicable, from the State Pollution Control Board or the Concerned Zonal Office of Central Pollution Control Board.
- (2) The Central Pollution Control Board, on being satisfied that the applicant is utilizing environmentally sound technologies and possesses adequate technical capabilities, requisite facilities, and equipment to recycle, reprocess or reuse hazardous wastes, may grant registration to such applicants stipulating therein necessary conditions for carrying out safe operations in the authorized place only.
- (3) The Central Pollution Control Board shall dispose of the application for registration within a period of one hundred twenty days from the date of the receipt of such application complete in all respects.
- (4) The registration, issued under sub-rule (2) shall be valid for a period of five years from the date of its issue, unless the operation is discontinued by the unit or the registration is suspended or cancelled by the Central Pollution Control Board.
- (5) The Central Pollution Control Board may cancel or suspend the registration granted under these rules, if it has reasons to believe that the recycler or re-processor has failed to comply with any of the conditions of the registration, or with any provision of the Act or rules made thereunder.
- (6) The Central Pollution Control Board may after giving a reasonable opportunity of being heard to the applicant, by order, refuse to grant or renew the registration.
- (7) The recycler or re-processor shall maintain records of hazardous wastes purchased and processed and shall file an annual return of its activities of previous year in Form 6 to the State Pollution Control Board, on or before the 30<sup>th</sup> day of June of every year.

## 9. Conditions for sale or transfer of Hazardous Wastes for recycling.

The occupier generating the hazardous wastes specified in Schedule-IV may sell it only to the recycler having a valid registration from the Central Pollution Control Board for recycling or recovery.

#### 10. Standards for recycling.-

The Central Government and Central Pollution Control Board may issue the guidelines for standards of performance for recycling processes from time to time.

#### 11. Utilization of hazardous wastes.-

The utilisation of hazardous wastes as a supplementary resource or for energy recovery, or after processing shall be carried out by the units only after obtaining approval from the Central Pollution Control Board.

# CHAPTER IV IMPORT AND EXPORT OF HAZARDOUS WASTES

#### 12. Import and export (transboundary movement) of hazardous wastes.-

The Ministry of Environment and Forests shall be the nodal Ministry to deal with the trans-boundary movement of the hazardous wastes and to grant permission for transit of the hazardous wastes through any part of India.

## 13. Import and export of hazardous wastes. -

- (1) No import of the hazardous wastes from any country to India for disposal shall be permitted.
  - (2) The import of Hazardous Waste from any country shall be permitted only for the recycling or recovery or reuse.
  - (3) The export of hazardous wastes from India may be allowed to an actual user of the wastes or operator of a disposal facility with the Prior Informed Consent of the importing country to ensure environmentally sound management of the hazardous waste in question.
  - (4) No import or export of the hazardous wastes specified in Schedule –VI shall be permitted.

# 14. Import or export of Hazardous Waste for recycling, recovery and reuses.-

- (1) The import and export of the hazardous wastes specified in Schedule III, shall be regulated in accordance with the conditions laid down in the said schedule:
  - (2) Subject to the provisions contained in sub-rule (1), -
    - (i) the import or export of the Hazardous wastes specified in Part A of Schedule III shall require Prior Informed Consent of the country from where it is imported or exported to, and shall require the license from the Directorate General of Foreign Trade and the prior written permission of the Central Government;
    - (ii) the import of the hazardous wastes specified in Part B of Schedule III shall not require Prior Informed Consent of the country from where it is imported;
    - (iii) the import and export of the hazardous wastes not specified in Part A and Part B of Schedule III but having the hazardous characteristics outlined in Part C of the said Schedule shall require the prior written permission of the Central Government, before it is imported into or exported from India, as the case may be.

# 15. Procedure for export of Hazardous Wastes from India .-

- (1) Any person intending to export hazardous wastes specified in Schedule-III shall apply in Form 7 and Form 8 along with full cover insurance policy for consignment to the Central Government for the proposed transboundary movement of the hazardous wastes together with the Prior Informed Consent in writing from the importing country.
- (2) On receipt of such application, the Central Government may give a 'No Objection Certificate' for the proposed export within a period of sixty days from the date of submission of the application and may impose conditions as it may consider necessary.
- (3) The Central Government, shall forward a copy of the 'No Objection Certificate' granted under sub-rule (2), to the Central Pollution Control Board, the concerned State Pollution Control Board and the concerned Port and Customs authorities for ensuring compliance of the conditions, if any, of the export and to take appropriate steps for the safe handling of the waste shipment.
- (4) The exporter shall ensure that no consignment is shipped before the 'No Objection Certificate' is received from the importing country.
- (5) The exporter shall also ensure that the shipment is accompanied with the Movement Document in Form 9.

- (6) The exporter shall inform the Ministry of Environment and Forest upon completion of the trans-boundary movement.
- (7) The exporter of the hazardous wastes shall maintain the records of the hazardous wastes exported by him in Form 10 and the record so maintained shall be available for inspection.

## 16. Procedure for import of Hazardous Waste -

- (1) A person intending to import or transit for trans-boundary movement of hazardous wastes specified in Schedule-III shall apply in Form 7 and Form 8 to the Central Government of the proposed import wherever applicable, together with the Prior Informed Consent, which ever applicable and shall send a copy of the application, simultaneously, to the concerned State Pollution Control Board to enable them to send their comments and observations, if any, to the Ministry of Environment and Forests within a period of thirty days.
- (2) On receipt of the application in complete, the Ministry of Environment and Forests shall examine the application considering the comments and observations, if any, received from the State Pollution Control Boards, and may grant the permission for import within a period of sixty days subject to the condition that the importer has -
  - (i) the environmentally sound recycling, recovery or reuse facilities;
  - (ii) adequate facilities and arrangement for treatment and disposal of wastes generated; and
  - (iii) a valid registration from the Central Pollution Control Board and a proof of being an actual user, if required under these rules.
- (3) The Ministry of Environment and Forests shall forward a copy of the permission granted under sub-rule (2) to the Central Pollution Control Board, the concerned State Pollution Control Board and the concerned Port and Customs authorities for ensuring compliance of the conditions of imports and safe handling of the hazardous waste.
- (4) The Ministry of Environment and Forests shall communicate the permission to the importer.
- (5) The Port and Customs authorities shall ensure that shipment is accompanied by the Movement Document in Form 9 and the test report of analysis of the hazardous waste consignment in question, from a laboratory accredited by the exporting country.

- (6) The Customs authority shall collect three randomly drawn samples of the consignment (prior to clearing the consignment as per the provisions laid down under the Customs Act, 1962) for analysis and retain the report for a period of two years, in order to ensure that in the event of any dispute, as to whether the consignment conforms or not to the declaration made in the application and Movement Document.
- (7) The importer of the hazardous waste shall maintain records of the hazardous waste imported by him in Form 10 and the record so maintained shall be available for inspection.
- ( 8 ) The importer shall also inform the concerned State Pollution Control Board and the Central Pollution Control Board, the date and time of the arrival of the consignment of the hazardous waste ten days in advance.

## 17. Illegal Traffic.-

- (1) The export and import of hazardous wastes from and into India shall be deemed illegal if-
  - (i) it is without permission of the Central Government in accordance with these rules, or
  - (ii) the permission has been obtained through falsification, mis-representation or fraud; or
  - (iii) it does not conform to the shipping details provided in the movement documents; or
  - (iv) it results in deliberate disposal (i.e., dumping) of hazardous wastes in contravention of the Basel Convention and of general principles of International or National Law.
- (2). In case of illegal import of the hazardous wastes, the importer shall re-export the waste in question at his cost within a period of ninety days from the date of its arrival into India and its implementation will be ensured by the concerned State Pollution Control Board.

#### CHAPTER - V

# TREATMENT, STORAGE AND DISPOSAL FACILITY FOR HAZARDOUS WASTES

- 18. Treatment, Storage and Disposal Facility for hazardous wastes.-
- (i) The State Government, occupier, operator of a facility or any association of occupiers shall individually or jointly or severally be responsible for, and identify sites for establishing the facility for treatment, storage and disposal of the hazardous wastes in the State.
- (2) The operator of common-facility or occupier of a captive facility, shall design and set up the Treatment, Storage and Disposal Facility as per technical guidelines issued by the Central Pollution Control Board in this regard from time to time and shall obtain approval from the State Pollution Control Board for design and layout in this regard from time to time.

- (3) The State Pollution Control Board shall monitor the setting up and operation of the Treatment, Storage and Disposal Facilities regularly.
- (4) The operator of the Treatment, Storage and Disposal Facility shall be responsible for safe and environmentally sound operation of the Treatment, the Storage and Disposal Facility and its closure and post closure phase, as per guidelines issued by the Central Pollution Control Board from time to time.
- (5) The operator of the Treatment, Storage and Disposal Facility shall maintain records of hazardous wastes handled by him in Form 10.

#### CHAPTER - VI

# PACKAGING, LABELLING, AND TRANSPORT OF HAZARDOUS WASTE.

# Packaging and labeling.-

- (1) The occupier or operator of the Treatment, Storage and Disposal Facility or recycler shall ensure that the hazardous waste are packaged and labeled, based on the composition in a manner suitable for safe handling, storage and transport as per the guidelines issued by the Central Pollution Control Board from time to time.
- (2) The labeling and packaging shall be easily visible and be able to withstand physical conditions and climatic factors.

# 20. Transportation of Hazardous waste.-

- (1) The transport of the hazardous wastes shall be in accordance with the provisions of these rules and the rules made by the Central Government under the Motor Vehicles Act, 1988 and other guidelines issued from time to time in this regard.
- (2) The occupier shall provide the transporter with the relevant information in Form 11, regarding the hazardous nature of the wastes and measures to be taken in case of an emergency and shall mark the hazardous wastes containers as per Form 12.
- (3) In case of transport of hazardous wastes for final disposal to a facility for treatment, storage and disposal existing in a State other than the State where the hazardous waste is generated, the occupier shall obtain 'No Objection Certificate' from the State Pollution Control Board of both the States.
- (4) In case of transportation of hazardous wastes through a State other than the State of origin or destination, the occupier shall intimate the concerned State Pollution Control Boards before he hands over the hazardous wastes to the transporter.

# 21. Manifest system (Movement Document to be used within the country only).-

(1) The occupier shall prepare six copies of the manifest in Form 13 comprising of colour code indicated below and all six copies shall be signed by the transporter:

Copy number	Purpose	
with colour code	(2)	
Copy 1 (White)	To be forwarded by the occupier to the State Pollution Control Board or Committee.	
Copy 2 (Yellow)	To be carried by the occupier after taking signature on it form the transporter and the rest of the four copies to be carried by the transporter.	
Copy 3 (pink)	To be retained by the operator of the facility after signature.	
Copy 4 (orange)	To be returned to the transporter by the operator of facility/recycler after accepting waste.	
Copy5(green)	To be returned by the operator of the facility to State Pollution Control Board/Committee after treatment and disposal of wastes.	
Copy6(blue)	To be returned by the operator of the facility to the occupier after treatment and disposal of hazardous materials/wastes.	

- (2) The occupier shall forward copy 1 (white) to the State Pollution Control Board, and in case the hazardous wastes is likely to be transported through any transit State, the occupier shall prepare an additional copy each for intimation to such State and forward the same to the concerned State Pollution Control Board before he hands over the hazardous wastes to the transporter.
- (3) No transporter shall accept hazardous wastes from an occupier for transport unless it is accompanied by copies 3 to 6 of the manifest.
- (4) The transporter shall submit copies 3 to 6 of the manifest duly signed with date to the operator of the facility along with the waste consignment.

(5) Operator of the facility upon completion of treatment and disposal operations of the hazardous wastes shall forward copy 5 (green) to the State Pollution Control Board and copy 6 (blue) to the occupier and the copy 3 (pink) shall be retained by the operator of the facility.

#### CHAPTER VII MISCELLANIOUS

#### 22. Records and returns.-

- (1) The occupier generating hazardous wastes and operator of the facility for disposal of hazardous waste shall maintain records of such operations in Form 3.
- (2) The occupier and operator of a facility shall send annual returns to the State Pollution Control Board in Form 4.
- (3) The State Pollution Control Board shall prepare an inventory of the hazardous wastes within its jurisdiction and compile other related information like recycling of the hazardous wastes and treatment and disposal of the hazardous wastes based on the returns filed by respective occupier and operator of the facility.
- 23. Responsibility of Authorities.-The Authority specified in column 2 of the Schedule VII shall perform the duties as specified in column 3 of the Schedule subject to the provisions of these rules.
- 24. Accident reporting and follow-up.- Where an accident occurs at the facility or on a hazardous waste site or during transportation of the hazardous waste, the occupier or operator of the facility or the transporter, as the case may be, shall report immediately to the State Pollution Control Board about the accident in Form14.

#### 25. Liability of occupier, transporter, operator of a facility and importer.-

- (1) The occupier, importer, transporter and operator of the facility shall be liable for all damages caused to the environment or third party due to improper handling of the hazardous wastes or disposal of the hazardous wastes.
- (2) The occupier and the operator of the facility shall be liable to pay financial penalties as levied for any violation of the provisions under these rules by the State Pollution Control Board with the prior approval of the Central Pollution Control Board.

#### 26. Appeal. -

- (1) Any person aggrieved by an order of suspension or cancellation or refusal of authorization or its renewal passed by the State Pollution Control Board, may, within a period of thirty days from the date on which the order is communicated to him, prefer an appeal in Form 15 to the Appellate Authority comprising of the Environment Secretary of the State.
- (2) Any person aggrieved by an order of suspension or cancellation or refusal of registration or its renewal passed by the Central Pollution Control Board, may, within a period of thirty days from the date on which the order is communicated to him, prefer an appeal in Form 15 to the Appellate Authority comprising of the Secretary, to the Government of India in the Ministry of Environment and Forests.
- (3) The Appellate Authority may entertain the appeal after the expiry of the said period of thirty days if it is satisfied that the appellant was prevented by sufficient cause from filing the appeal in time.
- (4) Every appeal filed under this rule shall be disposed of within a period of sixty days from the date of its filing.

#### Schedule 1 [See rules 3 (1)]

#### List of processes generating hazardous wastes

Processes	Haz	zardous Waste *
Petrochemical processes and	1.1	Furnace/reactor residue and debris
pyrolytic operations	1.2	Tarry residues
	1.3	Oily sludge emulsion
-	1.4	Organic residues
= 7	1.5	Residues from alkali wash of fuels
	1.6	Still bottoms from distillation process
	1.7	Spent catalyst and molecular sieves
	1.8	Slop oil from wastewater
Drilling operation for oil and	2.1	Drill cuttings containing oil
gas production	2.2	Sludge containing oil
	2.3	Drilling mud and other drilling wastes
	Petrochemical processes and pyrolytic operations  Drilling operation for oil and	Petrochemical processes and 1.1 pyrolytic operations 1.2 1.3 1.4 1.5 1.6 1.7 1.8 Drilling operation for oil and gas production 2.1

3.	Cleaning, emptying and maintenance of petroleum oil	3.1 Oil-containing cargo residue, washing water and sludge
	storage tanks including ships	<ul> <li>3.2 Chemical-containing cargo residue and sludge</li> </ul>
		<ul><li>3.3 Sludge and filters contaminated with oil</li><li>3.4 Ballast water containing oil from ships.</li></ul>
4.	Petroleum refining/re-processing of used oil/recycling of waste oil	<ul> <li>4.1 Oily sludge/emulsion</li> <li>4.2 Spent catalyst</li> <li>4.3 Slop oil</li> <li>4.4 Organic residues from process</li> <li>4.5 Spent clay containing oil</li> </ul>
5.	1 71 NOS	<ul><li>5.1 Used/spent oil</li><li>5.2 Wastes/residues containing oil</li></ul>
6.	Secondary production and/or industrial use of zinc	<ul> <li>6.1 Sludge and filter press cake arising out of production of Zinc Sulphate and other Zinc Compounds.</li> <li>6.2 Zinc fines/dust/ash/skimmings (dispersible form)</li> </ul>
	# # # #	<ul><li>6.3 Other residues from processing of zinc ash/skimmings</li><li>6.4 Flue gas dust and other particulates</li></ul>
7.	Primary production of zinc/lead/copper and other non-ferrous metals except aluminium	<ul> <li>7.1 Flue gas dust from roasting</li> <li>7.2 Process residues</li> <li>7.3 Arsenic-bearing sludge</li> <li>7.4 Non ferrous metal bearing sludge and residue.</li> <li>7.5 Sludge from scrubbers</li> </ul>
8.	Secondary production of copper	<ul><li>8.1 Spent electrolytic solutions</li><li>8.2 Sludges and filter cakes</li><li>8.3 Flue gas dust and other particulates</li></ul>
9.	Secondary production of lead	<ul><li>9.1 Lead bearing residues</li><li>9.2 Lead ash/particulate from flue gas</li></ul>
10.	Production and/or industrial use of cadmium and arsenic and their compounds	, 5

11.	Production of miner	11110110
11.	secondary aluminium	11.1. Sludges from off-gas treatment 11.2. Cathode residues including pot lining
		wastes
gle Yes to		11.3. Tar containing wastes
		11.4. Flue gas dust and other particulates
27146		11.5. Wastes from treatment of salt slags and black drosses
12.	Metal surface treatment, such	12.1 Acid residues
	as etching, staining, polishing	12.2 Alkali residues
	galvanising, cleaning	12.3 Spent bath/sludge containing sulphide
erg i	degreasing, plating, etc.	cyanide and toxic metals
7		12.4 Sludge from bath containing organi
	te from E	12.5 Phosphate sludge
	=	12.6 Sludge from staining bath
		12.7 Copper etching residues
		12.8 Plating metal sludge
13.	Production of iron and steel	13.1 Sludge from acid recovery unit
	including other ferrous alloys	13.2 Benzol acid sludge
	(electric furnaces; steel	13.3 Decanter tank tar sludge
	rolling and finishing mills;	13.4 Tar storage tank residue
-	Coke oven and by product plant)	
14.		141.0
14.	Hardening of steel	14.1 Cyanide-, nitrate-, or nitrite-containing
- 30		sludge 14.2 Spent hardening salt
15.	Production of asbestos or	15.1 Ashestos-containing residues
1 50	asbestos-containing materials	
1011	200	15.3 Dust/particulates from exhaust gas
4 12		treatment.
16.	Production of caustic soda	16.1 Mercury bearing sludge
152	and chlorine	16.2 Residue/sludges and filter cakes
201 E	and the second	16.3 Brine sludge containing mercury
17.	Production of mineral acids	17.1 Residues, dusts or filter cakes
	S SUCHEON	17.2 Spent catalyst
	Production of nitrogenous and	18.1 Spent catalyst
Elber	complex fertilizers	18.2 Spent carbon
		18.3 Sludge/residue containing arsenic
		18.4 Chromium sludge from water cooling
		tower

20.	Production and/or industrial use of solvents	20.1Contaminated aromatic, aliphatic or napthenic solvents may or may not be fit for reuse.  20.2 Spent solvents  20.3 Distillation residues
21.	Production and/or industrial use of paints, pigments, lacquers, varnishes, plastics and inks	21.1 Process wastes, residues & sludges 21.2 Fillers residues
22.	Production of plastic raw materials	<ul> <li>22.1 Residues of additives used in plastics manufacture like dyestuffs, stabilizers, flame retardants, etc.</li> <li>22.2 Residues and waste of platicisers</li> <li>22.3 Residues from vinylchloride monomer production</li> <li>22.4 Residues from acrylonitrile production</li> <li>22.5 Non-polymerised residues</li> </ul>
23.	Production and/or industrial use of glues, cements, adhesive and resins	
24.	Production of canvas and textiles	24.1 Chemical residues
25.		25.1 Chemical residues 25.2 Residues from wood alkali bath
26.	Production or industrial use of synthetic dyes, dye-intermediates and pigments	containing acid or other toxic metals or
27.	Production of organo-silicone compounds	27.1 process residues
28.		28.1. Process Residues and wastes 28.2 Spent catalyst / spent carbon 28.3 Off specification products 28.4 Date-expired, discarded and off-specification drugs/ medicines 28.5. Spent organic solvents
29.	Production, and formulation of pesticides including stock-piles	<ul> <li>29.1 Process wastes/residues</li> <li>29.2 Chemical sludge containing residue pesticides</li> <li>29.3 Date-expired and off-specification pesticides</li> </ul>

30.	Leather tanneries	30.1 Chromium bearing residues and sludges
31.	Electronic Industry	31.1 Process residues and wastes 31.2 Spent etching chemicals and solvents
32.	Pulp & Paper Industry	32.1 Spent chemicals 32.2 Corrosive wastes arising from use of strong acid and bases 32.3 Process sludge containing adsorbable organic halides [AOx]
33.	Disposal of barrels / containers used for handling of hazardous wastes / chemicals	<ul> <li>33.1 Chemical-containing residue arising from decontamination.</li> <li>33.2 Sludge from treatment of waste water arising out of cleaning / disposal of barrels / containers</li> <li>33.3 Discarded containers / barrels / liners contaminated with hazardous wastes/chemicals</li> </ul>
34.	exhaust air, water & waste water from the processes in	34.3 Chemical sludge from waste water
35.	Purification process for organic compounds/solvents	35.1 Filters and filter material which have organic liquids in them, e.g. mineral oil, synthetic oil and organic chlorine compounds 35.2 Spent catalyst 35.3 Spent carbon
36.	Hazardous waste treatment processes, e.g. incineration, distillation, separation and concentration techniques	36.2 Ash from incineration of hazardous

<sup>\*</sup> The inclusion of wastes contained in this Schedule does not preclude the use of Schedule 2 to demonstrate that the waste is not hazardous. In case of dispute, the matter would be referred to the Technical Review Committee constituted by MoEF.

**Note:** The high volume low effect wastes such as fly ash, phosphogypsum, red mud, slags from pyrometallurgical operations, mine tailings and ore beneficiation rejects are excluded from the category of hazardous wastes. Separate guidelines on the management of these wastes shall be issued by CPCB.

# Schedule II

# [See rule 3(1)]

# List of Waste Constituents with Concentration Limits\*

#### Class A

Concentration limit: ☐ 50 mg/kg

- Al Antimony and antimony compounds
- A2 Arsenic and arsenic compounds
- A3 Beryllium and beryllium compounds
- A4 Cadmium and cadmium compounds
- A5 Chromium (VI) compounds
- A6 Mercury and mercury compounds
- A7 Selenium and selenium compounds
- A8 Tellurium and tellurium compounds
- A9 Thallium and thallium compounds
- All Inorganic cyanide compounds
- All Metal carbonyls
- A12 Napthalene
- A13 Anthracene
- A14 Phenanthrene
- A15 Chrysene, benzo (a) anthracene, fluoranthene, benzo (a) pyrene, benzo (K) fluoranthene, indeno (1, 2, 3-cd) pyrene and benzo (ghi) perylene
- A16 halogenated compounds of aromatic rings, e.g. polychlorinated biphenyls, polychloroterphenyls and their derivatives
- A17 Halogenated aromatic compounds
- A18 Benzene
- A19 Organo-chlorine pesticides
- A20 Organo-tin Compounds

#### Class B

Concentration limit: ☐ 5,000 mg/kg

- B1 Chromium (III) compounds
- B2 Cobalt compounds
- B3 Copper compounds
- B4 Lead and lead compounds
- B5 Molybdenum compounds
- B6 Nickel compounds
- B7 Inorganic Tin compounds
- B8 Vanadium compounds
- B9 Tungsten compounds
- B10 Silver compounds
- B11 Halogenated aliphatic compounds
- B12 Organo phosphorus compounds

- B13 Organic peroxides
- B14 Organic nitro-and nitroso-compounds
- B15 Organic azo-and azooxy compounds
- B16 Nitriles
- B17 Amines
- B18 (Iso-and thio-) cyanates
- B19 Phenol and phenolic compounds
- B20 Mercaptans
- B21 Asbestos
- B22 Halogen-silanes
- B23 Hydrazine (s)
- B24 Flourine
- B25 Chlorine
- B26 Bromine
- B27 White and red phosphorus
- B28 Ferro-silicate and alloys
- B29 Manganese-silicate
- B30 Halogen-containing compounds which produce acidic vapours on contact with humid air or water, e.g. silicon tetrachloride, aluminium chloride, titanium tetrachloride

#### Class C

Concentration limit; □ 20, 000 mg/kg

- C1 Ammonia and ammonium compounds
- C2 Inorganic peroxides
- C3 Barium compounds except barium sulphate
- C4 Fluorine compounds
- C5 Phosphate compounds except phosphates of aluminium, calcium and iron
- C6 Bromates, (hypo-bromites)
- C7 Chlorates, (hypo-chlorites)
- C8 Aromatic compounds other than those listed under A12 to A18
- C9 Organic silicone compounds
- C10 Organic sulphur compounds
- C11 Iodates
- C12 Nitrates, nitrites
- C13 Sulphides
- C14 Zinc compounds
- C15 Salts of per-acids
- C16 Acid amides
- C17 Acid anhydrides

#### Class D

Concentration limit: □ 50, 000 mg/kg

- D1 Total Sulphur
- D2 Inorganic acids

- D3 Metal hydrogen sulphates
- D4 Oxides and hydroxides except those of hydrogen, carbon, silicon, iron, aluminum, titanium, manganese, magnesium, calcium
- D5 Total hydrocarbons other than those listed under A12 to A18
- D6 Organic oxygen compounds
- D7 Organic nitrogen compounds expressed as nitrogen
- D8 Nitrides
- D9 Hydrides

## Class E

Regardless of concentration limit, Classified as hazardous wastes if the waste exhibits any of the following Characteristics.

- E1 Flammable
  - Flammable wastes with flash point 65.6°c or below.
- E2 Explosive

Wastes which may explode under the effect of flame, heat or photochemical conditions. Any other waste of explosive materials included in the Indian Explosive Act.

- E3 Corrosive
  - Wastes which may be corrosive, by chemical action, will cause severe damage when in contact with living tissue.
- E4 Toxic

Wastes containing or contaminated with established toxic and or eco-toxic constituents.

E5 Carcinogenicity, Mutagenecity and Endocrine disruptivity
Wastes contaminated or containing established carcinogens, mutagens and endocrine disruptors.

- (i) If a component of the waste appears in one of the five risk classes listed above (A,B,C,D or E) and the concentration of the component is equal to or more than the limit for the relevant risks class, the material is then classified as hazardous waste.
- (ii) If a chemical compound containing a hazardous constituent is present in the waste, the concentration limit does not apply to the compound, but only to the hazardous constituent itself.
- (iii) If multiple hazardous constituents from the same class are present in the waste, the concentrations are added together.
- (iv) If multiple hazardous constituents from different classes are present in the waste, the lowest concentration limit corresponding to the constituent(s) applies.
- (v) For determining the concentration of the hazardous constituents in the waste "Toxicity Characteristics Leaching Procedure (TCLP) as per ASTM-D5233-92 should be adopted.

<sup>\*</sup>Waste constituents and their concentration limits given in this list are based on erstwhile BAGA (the Netherlands Environment Protection Agency) List of Hazardous Substances. In order to decide whether specific wastes listed above is hazardous or not, following points be taken into consideration:

# Schedule III

[See rules 3(1),14(1),14(2) (i),(iii) and 15(1)]

# PART A

# Part A: List of Hazardous Wastes Applicable for Import with Prior Informed Consent [Annexure VIII of the Basel Convention\*]

AI	Description of Hazardous Wastes	
	Metal and Metal bearing wastes	
A1010	Metal wastes and waste consisting of alloys of any of the following	
****	- Antimony	
	- Cadmium	
	- Tellurium	
	- Lead	
A1020	Waste having as constituents or contaminants, excluding metal wastes in massive form as listed in B1020, any of the following:	
	- Cadmium, cadmium compounds.	
	- Antimony, antimony compounds.	
	- Tellurium, tellurium compounds.	
,	- Lead, lead compounds.	
A1040	Wastes having metal carbonyls as constituents	
A1050	Galvanic sludges	
A1060	Wastes Liquors from the pickling of metals.	
A1070	Leaching residues from zinc processing, dusts and sludges such as jarosite, hematite etc.,	
A1080	Waste Zinc residues not included on list B containing lead and cadmium i concentrations sufficient to exhibit hazard characteristics indicated in Part C of Schedule - 3	
A 1090	Ashes from the incineration of insulated copper wire	
A1100	Dusts and residues from gas cleaning systems of copper smelters.	
A1110	Spent electrolytic solutions from copper electrorefining and electrowinning operations	
A1120	Waste sludges, excluding anode slimes, from electrolytic purification systems in copper electrorefining and electrowinning operations.	
A1130	Spent etching solutions containing dissolved copper.	
A1150	Precious metal ash from incineration of printed circuit boards not included in list'	
A1160	Waste Lead acid batteries whole or crushed.	
A1170	Unsorted waste batteries excluding mixtures of List B batteries.	
A1180	Waste Electrical and electronic assembles or scrap containing, components such	

	as accumulators and other batteries included on list A, mercury-switches activated glass cullets from cathode-ray tubes and other activated glass and PCB-capacitors, or contaminated with Schedule 2 constituents (e.g. cadmium mercury, lead, polychlorinated biphenyl) to an extent that they exhibit hazard characteristics indicated in part C of this Schedule (refer B1110)
A2	Wastes containing principally inorganic constituents, which may contain metals and organic materials
A2010	Activated Glass cullets from cathode ray tubes and other activated glasses
A2030	Waste catalysts but excluding such wastes specified on List B of Schedule 3
A3	Wastes containing principally organic constituents which may contain metals and inorganic materials
A3010	Waste from the production or processing of petroleum coke and bitumen
A3020	Waste mineral oils unfit for their originally intended use
A3050	Wastes from production, formulation and use of resins, latex, plasticisers glues/adhesives excluding such wastes specified in List B (B4020)
A3070	Waste phenol, phenol compounds including chlorophenol in the form of liquid or sludges
A3080	Waste ethers not including those specified in List B
A3120	Fluff: light fraction from shredding
A3130	Waste organic phosphorus compounds
A3140	Waste non-halogenated organic solvents but excluding such wastes specified or List B
A3160	Waste halogenated or unhalogenated non-aqueous distillation residues arising from organic solvent recovery operations
A3170	Waste arising from the production of aliphatic halogenated hydrocarbons (sucl as chloromethanes, dichloroethane, vinylchloride, vinylidene chloride, ally chloride and epichlorhydrin)
A4	Wastes which may contain either inorganic or organic constituents
A4010	Wastes from the production and preparation and use of pharmaceutical product but excluding such wastes specified on List B
A4040	Wastes from the manufacture formulation and use of wood preserving chemical
A4070	Waste from the production, formulation and use of inks, dyes, pigments, paints lacquers, varnish excluding those specified in List B (B4010)
A4080	Wastes of an explosive nature excluding such wastes specified on List B
A4090	Waste acidic or basic solutions excluding those specified in List B (B2120)
A4100	Wastes from industrial pollution control devices for cleaning of industrial off-gases excluding such wastes specified on List B
A4120	Wastes that contain, consist of or are contaminated with peroxides.
A4130	Waste packages and containers containing any of the constituents mentioned in Schedule 2 to the extent of concentration limits specified therein.
A4140	Waste consisting of or containing off specification or out-dated chemical containing any of the constituents mentioned in Schedule 2 to the extent of concentration limits specified therein.
A4150	Waste chemical substances arising from research and development or teaching activities which are not identified and/or are new and whose effects on human health and/or the environment are not known
A4160	Spent activated carbon not included on List B (B2060)

<sup>\*</sup>This List is based on Annex.VIII of the Basel Convention on Transboundary Movement of Hazardous Wastes and comprises of wastes characterized as hazardous under Article 1, paragraph 1(a) of the Convention. Inclusion of wastes on this list does not preclude the use of hazard

characteristics given in Annex.VIII of the Basel Convention (Part C of this Schedule) to demonstrate that the wastes are not hazardous. Certain waste categories listed in the Schedule - 3 (Part-A) have been prohibited for import. Hazardous wastes in the Schedule - 3 (Part -A) are restricted and cannot be allowed to be imported without permission from Ministry of Environment & Forests and DGFT license.

#### PART B.

# List of Hazardous Wastes applicable for Import and Export not Requiring Prior Informed Consent

# [Annex IX of the Basel Convention\*]

Basel No.	Description of Wastes
B1	Metal and metal-bearing wastes
B1010	Metal and metal-alloy wastes in metallic, non-dispersible form:
	- Precious metals (gold, silver, platinum)**
	- Iron and steel scrap**
	- Nickel scrap**
1-	- Aluminum scrap**
	- Zinc scrap**
	- Tin scrap**
	- Tungsten scrap**
	- Molybdenum scrap**
	- Tantalum scrap**
	- Cohalt scrap**
	- Bismuth scrap**
	- Titanium scrap**
	- Zirconium scrap**
	- Manganese scrap **
	- Germanium scrap**
	- Vanadium scrap **
	- Hafnium scrap**
	- Indium scrap**
	- Niobium scrap**
	- Rhenium scrap**
	- Gallium scrap**
	- Magnesium scrap**
	- Copper scrap**
	- Thorium scrap
	- Rare earths scrap
741	- Chromium scrap**
31020	Clean, uncontaminated metal scrap, including alloys, in bulk finished form
terrine ter	(sheet, plates, beams, rods, etc.), of;
	- Antimony scrap****
(1)	- Cadmium scrap
1 + - 1	- Lead scrap (excluding lead acid batteries)
Alaman Pil	- Tellurium scrap****

B1030	Refractory metals containing residues****	
B1031	Molybdenum, tungsten, titanium, tantalum, niobium and rhenium metal and metal alloy wastes in metallic dispersible form (metal powder), excluding such wastes as specified in list A under entry A1050, Galvanic sludges****	
B1040	Scrap assemblies from electrical power generation not contaminated with lubricating oil, PCB or PCT to an extent to render them hazardous**	
B1050	Mixed non-ferrous metal, heavy fraction scrap, not containing any of the constituents mentioned in Schedule 2 to the extent of concentration limits specified therein**	
B1060	Waste selenium and tellurium in metallic elemental form including powder****	
B1070	Waste of copper and copper alloys in dispersible form, unless they contain any of the constituents mentioned in Schedule 2 to the extent of concentration limits specified therein***	
B1080	Zinc ash and residues including zinc alloys residues in dispersible form unless they contain any of the constituents mentioned in Schedule 2 to the extent of concentration limits specified therein***	
B1090	Waste batteries conforming to a standard battery specification, excluding those made with lead, cadmium or mercury.****	
B1100	Metal bearing wastes arising from melting, smelting and refining of metals:	
	- Hard Zinc Spelter**	
	- Zinc-containing drosses: **  ~ Galvanizing slab zinc top dross (>90% Zn)  ~ Galvanizing slab zinc bottom dross (>92% Zn)  ~ Zinc die casting dross (>85% Zn)  ~ Hot dip galvanizers slab zinc dross (batch) (>92% Zn  ~ Zinc skimmings (>90%Zn)	
	-Slags from copper processing for further processing or refining containing arsenic, lead or cadmium***	
	- Slags from precious metals processing for further refining**	
	- Wastes of refractory linings, including crucibles, originating from copper smelting	
	- Aluminum skimmings (or skims) excluding salt slag**	
	-Tantalum-bearing tin slags with less than 0.5% tin****	
B1110	Electrical and electronic assemblies	

	boards) not batteries ind tubes and ot with consti biphenyl) or do not poss	cal and electronic assemblies scrap (including printed circuit containing components such as accumulators and other cluded on list A, mercury-switches, glass from cathode-ray ther activated glass and PCB-capacitors, or not contaminated tuents such as cadmium, mercury, lead, polychlorinated from which these have been removed, to an extent that they less any of the constituents mentioned in Schedule 2 to the incentration limits specified therein ****
	electronic c	and electronic assemblies (including printed circuit boards, omponents and wires) destined for direct reuse and not for final disposal.
B1120	Spent catalysts excluding liquids used as catalysts, containing any of:	
		ls, excluding waste catalysts (spent catalysts, liquid used reatalysts) on list A:
	Scandium	Titanium
		Chromium
		Iron
		Nickel
		Zinc
		Zirconium
		Molybdenum
		Tantalum
	Tungsten	Rhenium
	Lanthanaides (ra	are earth metals):
	Lanthanum	Cerium
	Praseodymium	Neody
	Samarium	Europium
	Gadolinium	Terbium
	Dysprosium	Holmium
		Thulium
	Ytterbium	Lutetium
B1130	Cleaned spent pr	recious metal bearing catalysts
B1140	inorganic cyanid	
B1150	Precious metals and alloy wastes (gold, silver, the platinum group) in a dispersible form	
B1160		ash from the incineration of printed circuit boards (note the
B1170		h from the incineration of photographic film

31180	Waste photographic film containing silver halides and metallic silver	
B1190	Waste photographic paper containing silver halides and metallic silver	
B1200	Granulated slag arising from the manufacture of iron and steel	
B1210	Slag arising from the manufacture of iron and steel including slag as a source of Titanium dioxide and Vanadium	
B1220	Slag from zinc production, chemically stabilized, having a high iron content (above 20%) and processed according to industrial specifications mainly for construction	
B1230	Mill scaling arising from manufacture of iron and steel**	
B1240	Copper Oxide mill-scale***	
B2	Wastes containing principally inorganic constituents, which may contain metals and organic materials	
B2010	Wastes from mining operations in non-dispersible form:	
	- Natural graphite waste	
	- Slate wastes	
	- Mica wastes	
	- Leucite, nepheline and nepheline syenite waste	
	- Feldspar waste	
	- Fluorspar waste	
	- Silica wastes in solid from excluding those used in foundry operations	
B2020	Glass wastes in non-dispersible from:	
	- Glass Cullets and other wastes and scrap of glass except activated glass cullets from cathode ray tubes and other activated glasses	
B2030	Ceramic wastes in non-dispersible form:	
	Cermet wastes and scrap (metal ceramic composites) - Ceramic based fibres	
B2040	Other wastes containing principally inorganic constituents:	
	Partially refined calcium sulphate produced from flue gas desulphurisation (FGD)     Waste gypsum wallboard or plasterboard arising from the demolition of buildings.	
	buildings - Sulphur in solid form	

	- Limestone from production of calcium cyanamide (pH<9)	
	- Sodium, potassium, calcium chlorides	
	- Carborundum (silicon carbide)	
	- Broken concrete	
	- Lithium tantalum & Lillium-niobium containing glass scraps	
B2060	Spent activated carbon resulting from the treatment of potable water an processes of the food industry and vitamin production (note the related entron list A A4160)	
B2070	Calcium fluoride sludge	
B2080	Waste gypsum arising from chemical industry processes unless it contains an of the constituents mentioned in Schedule 2 to the extent of concentration limits specified therein	
B2090	Waste anode butts from steel or aluminium production made of petroleur coke or bitumen and cleaned to normal industry specifications (excludin anode butts from chlor alkali electrolyses and from other metallurgical industry)	
B2100	Waste hydrates of aluminum and waste alumina and residues from alumin production, arising from gas cleaning, flocculation or filtration process	
B2110	Bauxite residue ("red mud") (pH moderated to less than 11.5)	
B2120	Waste acidic or basic solutions with a pH greater than 2 and less than 11.5 which are not corrosive or otherwise hazardous (note the related entry on list A A4090)	
В3	Wastes containing principally organic constituents, which may contain metals and inorganic materials	
B3010	Solid plastic waste	
	The following plastic or mixed plastic waste, provided they are not mixed with other wastes and are prepared to a specification:	
	Scrap plastic of non-halogenated polymers and copolymers, including but not limited to the following:	
	Ethylene	
28	Styrene	
	Polypropylene	
	polyethylene terephthalate	
	Acrylonitrile	
	Butadiene	
	Polyacetals	
	1 Glyacetais	

	polybutylene tere-phthalate
	Polycarbonates
Lange	Polyethers
	polyphenylene sulphides
	acrylic polymers
	alkanes C10-C13 (plasticiser)
	polyurethane (not containing CFC's)
	Polysiloxanes
	polymethyl methacrylate
	polyvinyl alcohol
	polyvinyl butyral
7.	Polyvinyl acetate
	- Cured waste resins or condensation products including the following:
	urea formaldehyde resins
	phenol formaldehyde resins
	melamine formaldehyde resins
# = ##	epoxy resins
	alkyd resins
	polyamides
social -	<ul> <li>The following fluorinated polymer wastes (excluding post-consumer wastes):</li> </ul>
	Perfluoroethylene/ propylene
	Perfluoroalkoxy alkane
	Metafluoroalkoxy alkane
	polyvinylfluoride
	polyvinylidenefluoride
B3020	Paper, paperboard and paper product wastes****
	The following materials, provided they are not mixed with hazardous wastes:  Waste and scrap of paper or paperboard of:
	<ul> <li>unbleached paper or paperboard or of corrugated paper or paperboard</li> </ul>
	<ul> <li>other paper or paperboard, made mainly of bleached chemical pulp, not coloured in the mass</li> </ul>
	<ul> <li>paper or paperboard made mainly of mechanical pulp (for example, newspapers, journals and similar printed matter)</li> </ul>
	<ul> <li>other, including but no t limited to 1) laminated paperboard 2) unsorted scrap.</li> </ul>
B3130	Waste polymer ethers and waste non-hazardous monomer ethers incapable of forming peroxides
B3140	Waste pneumatic tyres, excluding those which do not lead to resource recovery, recycling, reclamation or direct reuse

B4	Wastes which may contain either inorganic or organic constituents
B4010	Wastes consisting mainly of water-based/latex paints, inks and hardened varnishes not containing organic solvents, heavy metals or biocides to an extent to render them hazardous (note the related entry on list A A4070)
B4020	Wastes from production, formulation and use of resins, latex, plasticizers, glues/adhesives, not listed on list A, free of solvents and other contaminants to an extent that they do not exhibit Part C of Schedule 3 characteristics
B4030	Used single-use cameras, with batteries not included on list A

- \* This List is based on Annex. IX of the Basel Convention on Transboundary Movement of Hazardous Wastes and comprises of wastes not characterized as hazardous under Article – I of the Basel Convention.
- \*\* Import permitted in the country without any license or restriction.
- \*\*\* Import permitted in the country for recycling/reprocessing by units registered with MoEF/CPCB and having DGFT license.
- \*\*\*\* Import permitted in the country by the actual users with MoEF permission and DGFT license.

All other wastes listed in this Schedule -3 (Par - B) having no 'Star/s'(\*...) can only be imported in to the country with the permission of MoEF.

#### Note:

- (1) Copper dross containing copper greater than 65% and lead and cadmium equal to or less than 1.25% and 0.1% respectively; spent cleaned metal catalyst containing copper; and Copper reverts, cake and residues containing lead and cadmium equal to or less than 1.25% and 0.1% respectively are allowed for import without DGFT licence to units (actual users) registered with MoEF upto an annual quantity limit indicated in the Registration letter. Copper reverts, cake and residues containing lead and cadmium greater than 1.25% and 0.1% respectively are under restricted category for which import is permitted only against DGFT licence for the purpose of processing or reuse by units registered with MoEF (actual users).
- (2) Zinc ash/skimmings in dispersible form containing zinc more than 65% and lead and cadmium equal to or less than 1.25% and 0.1% respectively and spent cleaned metal catalyst containing zinc are allowed for import without DGFT licence to units registered with MoEF (actual users) upto an annual quantity limit indicated in Registration Letter. Zinc ash and skimmings containing less than 65% zinc and lead and cadmium equal to or more than 1.25% and 0.1% respectively and hard zinc spelter and brass dorse containing lead greater than 1.25% are under restricted category for which import is permitted against DGFT licence and only for purpose of processing or reuse by units registered with MoEF (actual users).

### PART C List of Hazardous Characteristics

### Code Characteristic

### H 1 Explosive

An explosive substance or waste is a solid or liquid substance or waste (or mixture of substances or wastes) which is in itself capable by chemical reaction of producing gas at such a temperature and pressure and at such speed as to cause damage to the surroundings (UN Class 1; III)

### H 3 Flammable Liquids

The word "flammable" has the same meaning as "inflammable". Flammable liquids are liquids, or mixtures of liquids, or liquids containing solids in solution or suspension (for example, paints, varnishes, lacquers, etc. but not including substances or wastes otherwise classified on account of their dangerous characteristics) which give off a flammable vapour at temperatures of not more than 60.5°C, closed-cup test, or not more than 65.5°C, open-cup test. (Since the results of open-cup tests and of closed-cup tests are not strictly comparable and even individual results by the same test are often variable, regulations varying from the above figures to make allowance for such differences would be within the spirit of this definition).

### H 4.1 Flammable Solids

Solids, or waste solids, other than those classed as explosives, which under conditions encountered in transport are readily combustible, or may cause or contribute to fire through friction.

### H 4.2. Substances or wastes liable to spontaneous combustion

Substances or wastes which are liable to spontaneous heating under normal conditions encountered in transport, or to heating up on contact with air, and being then liable to catch fire.

### H 4.3 Substances or wastes which, in contact with water emit flammable gases

Substances or wastes which, by interaction with water, are liable to become spontaneously flammable or to give off flammable gases in dangerous quantities.

### H 5.1 Oxidizing

Substances or wastes which, while in themselves not necessarily combustible, may, generally by yielding oxygen cause, or contribute to, the combustion of other materials.

### H 5.2 Organic Peroxides

Organic substances or wastes which contain the bivalent-O-O- structure are thermally unstable substances which may undergo exothermic self-accelerating decomposition.

### H 6.1 Poisons (Acute)

Substances or wastes liable either to cause death or serious injury or to harm health if swallowed or inhaled or by skin contact.

#### H 6.2 Infectious substances

Substances or wastes containing viable micro organisms or their toxins which are known or suspected to cause disease in animals or humans.

#### H 8 Corrosives

Substances or wastes which, by chemical action, will cause severe damage when in contact with living tissue, or, in the case of leakage, will materially damage, or even destroy, other goods or the means of transport; they may also cause other hazards.

#### H 10 Liberation of toxic gases in contact with air or water

Substances or wastes which, by interaction with air or water, are liable to give off toxic gases in dangerous quantities.

#### H 11 Toxic (Delayed or chronic)

Substances or wastes which, if they are inhaled or ingested or if they penetrate the skin, may involve delayed or chronic effects, including carcinogenicity).

#### H 12 Ecotoxic

Substances or wastes which if released present or may present immediate or delayed adverse impacts to the environment by means of bioaccumulation and/or toxic effects upon biotic systems.

H 13 Capable by any means, after disposal, of yielding another material, e.g., Leachate, which possesses any of the characteristics listed above.

# Schedule IV [(See rules), 8 (1) and 9]

### List of Hazardous Wastes requiring Registration for Recycling/Reprocessing

SI. No.	Wastes		
l-	Brass Dross		
2 -	Copper Dross		
3	Copper Oxide mill scale		
4	Copper reverts, cake and residue		
5	Waste Copper and copper alloys in dispersible form.		
6	Slags from copper processing for further processing or refining		
7	Insulated Copper Wire Scrap/copper with PVC sheathing including ISRI-code material namely "Druid"		
8	Jelly filled copper cables		
9	Spent cleared metal catalyst containing copper		
10	Spent catalyst containing nickel, cadmium, zinc, copper, arsenic, vanadium and cobalt		
11	Zinc Dross-Hot dip Galvanizers SLAB		
12	Zinc Dross-Bottom Dross		
13	Zinc ash/skimmings arising from galvanizing and die casting operations		
14	Zinc ash/skimming/other zinc bearing wastes arising from smelting and refining		
15	Zinc ash and residues including zinc alloy residues in dispersible form		
16	Spent cleared metal catalyst containing zinc		
17	Lead acid battery plates and other lead scrap/ashes/residues not covered under Batteries (Management and Handling)Rules, 2001.  [*Battery scrap, namely: Lead battery plates covered by ISRI, Code word "Rails" Battery lugs covered by ISRI, Code word "Rakes". Scrap drained/dry while intact, lead batteries covered by ISRI, Code word "Rains".		
18	Components of waste electrical and electronic assembles comprising accumulators and other batteries included on list A, mercury-switches, activated glass cullets from cathode-ray tubes and other activated glass and PCB-capacitors, or any other component contaminated with Schedule 2 constituents (e.g. cadmium, mercury, lead, polychlorinated biphenyl) to an extent that they exhibit hazard characteristics indicated in part C of this Schedule.		
19	Paint and ink Sludge/residues		
20	Used Oil and Waste Oil - As per specifications prescribed from time to time .		

### Schedule V [See rule 3 (ze) and (zf)] PART A

### Specifications of used oil suitable for reprocessing / recycling

S. No.	Parameter	Maximum permissible Limits
(1)	(2)	(3)
1.	Polychlorinated biphenyls (PCBs)	<2 ppm *
2.	Lead	100 ppm
3.	Arsenic	5 ppm
4.	Cadmium+Chromium+Nickel	500 ppm
5	Polyaromatic hydrocarbons (PAH)	6%

# PART B Specifications of fuel derived from Waste Oil

S. No.	Parameter	Maximum permissible Limits
(1)	(2)	(3)
1.	Sediment	0.25 %
2.	Lead	100 ppm
3.	Arsenic	5 ppm
4.	Cadmium+Chromium+Nickel	500 ppm
5.	Polyaromatic hydrocarbons (PAH)	6%
6.	Total halogens	4000 ppm
7.1	Polychlorinated biphenyls (PCBs)	<2 ppm *
8.	Sulfur	4.5 %
9.	Water Content	1 %

The detection limit is 2 ppm by Gas Liquid Chromatography (GLC) using Electron Capture detector (ECD)

### Schedule VI [See rule 13(4)]

### Hazardous Wastes Prohibited for Import and Export

S.No.	Basel No	Description of Hazardous Wastes		
1.	A1010	Mercury bearing wastes		
2.	A1030	Waste having Mercury: Mercury Compounds as constituents or contaminants		
3.	A1010	Beryllium bearing wastes		
4.	A1020	Waste having Beryllium: Beryllium Compounds as constituents or contaminants		
5.	A1010	Arsenic bearing wastes		
6.	A1030	Waste having Arsenic: Arsenic compounds as constituents or contaminants		
7.	A1010	Selenium bearing wastes		
8.	A1020	Waste having Sclenium; Selenium Compounds as constituents or contaminants		
9.	A1010	Thallium bearing wastes		
10.	Λ1030	Waste having Thallium; Thallium Compounds as constituents or contaminants		
11.	A1040	Hexavalent Chromium Compounds bearing wastes		
12.	A1140	Wastes Cupric Chloride and Copper Cyanide Catalysts bearing wastes		
13	A1190	Waste metal cables coated or insulated with plastics containing or contaminated with coal tar, PCB", lead, cadmium, other organohalogen compounds or other constituents as mentioned in schedule 2 to the extent of concentration limits specified therein.		
14.	A2020	Waste inorganic fluorine compounds in the form of liquids or sludge but excluding calcium fluoride sludge		
15.	A2040	Waste gypsum arising from chemical industry processes if it contains any of the constituents mentioned in Schedule 2 to the extent of concentration limits specified therein		
16.	A2050	Waste Asbestos (Dust and Fibres)		
17.	A3030	Wastes that consist of or are contaminated with leaded anti-knock compound sludge or leaded petrol (gasoline) sludges.		
18.	A3040	Waste Thermal (heat transfer) fluids		
19.	A3060	Waste Nitrocellulose		
20.	Λ3090	Waste Leather dust, ash, sludges or flours when containing hexavalent chromium compounds or biocides		

21.	A3100	Waste paring and other wastes of leather or of composition leather not suitable for the manufacture of leather articles, containing hexavalent chromium compounds and biocides		
22.	A3110	Fellmongery wastes containing hexavalent chromium compounds or biocides or infectious substances		
23.	A3150	Halogenated organic solvents		
24.	A3180	Waste, Substances and articles containing, consisting of or contaminated with polychlorinated biphenyles (PCB) and/or polychlorinated terphenyls, (PCT) and/or polychlorinated naphthalenes (PCN) and/or polybrominated biphyenyles (PBB) or any other polybrominated analogues of these compounds		
25.	A3190	Waste tarry residues (excluding asphalt cements) arising from refining, distillation and pyrolitic treatment of organic materials)		
26.	A4020	Clinical and related wastes; that is wastes arising from medical, nursing, dental, veterinary, or similar practices and wastes generated in hospital or other facilities during the investigation or treatment of patients, or research projects.		
27.	A4030	Waste from the production, formulation and use of biocides and phyto-pharmaceuticals, including waste pesticides and hebicides which are off-specification, out-dated, and/or unfit for their originally intended use.		
28.	A4050	Waste that contain, consist of, or are contaminated with any of the following; Inorganic cyanides, excepting precious metal bearing residues in solid form containing traces of inorganic cyanides. Organic cyanides		
29.	A4060	Waste oil/water, hydrocarbons/water mixtures, emulsions		
30.	A4110	Wastes that contain, consist of or are contaminated with any of the following:  Any congenor of polychlorinated dibenzofuran  Any congenor of polychlorinated dibenzo-dioxin.		

### Schedule VII [See rule 23]

### List of Authorities and Corresponding Duties

S.No.	Authority	Corresponding Duties		
1.	Ministry of Environment and Forests under the Environment (Protection) Act, 1986	i. Identification of hazardous wastes		
2.	Central Pollution Control Board constituted under the Water (Prevention and Control of Pollution) Act, 1974	<ul> <li>i. Co-ordination of activities of State Pollution control Boards/ Committees</li> <li>ii. Conduct training courses for authorities dealing with management of hazardous wastes</li> <li>iii. Recommend standards and specifications for treatment and disposal of wastes and leachates Recommend procedures for characterization of hazardous wastes.</li> <li>iv. Sector specific documentation to identify waste for inclusion in Hazardous Wastes (Management, Handling and Transboundary Movement) Rules, 2008.</li> <li>v. Prepare guidelines to prevent/reduce/minimize the generation and handling of hazardous wastes</li> <li>vi. Registration and renewal of registration of Recyclers/Re-processors</li> <li>vii. Any other function under Rules delegated by the Ministry of Environment &amp; Forests.</li> </ul>		
3.	State Government/Union Territory Government/Administration	i. Identification of site(s) for common Hazardous Waste Treatment Storage and Disposal Facility (TSDF)  ii. Assess EIA reports and convey the decision of approval of site or otherwise iii. Acquire the site or inform operator of		

		facility or occupier or association of occupiers to acquire the site iv. Notification of sites
		v. Publish periodically an inventory of all disposal sites in the State/Union Territory
4.	State Pollution Control Boards or Pollution Control Committees constituted under the Water (Prevention and Control of Pollution) Act, 1974	<ul> <li>i. Inventorisation of hazardous wastes</li> <li>ii. Grant and renewal of authorization</li> <li>iii. Monitoring of compliance of various provisions and conditions of authorization including conditions of permission for</li> </ul>
	Condition of Foundation, 1997.	issued by MoEF exports and imports iv. Examining the applications for imports submitted by the importers and forwarding the same to Ministry of Environment and Forests
-35g		v. Implementation of programmes to prevent/reduce/minimize the generation of hazardous wastes vi. Action against violations of Hazardous Wastes (Management, Handling and Transboundary Movement) Rules, 2008 vii. Any other function under these
		vii. Any other function under these Rules assigned by MoEF from time to time.
5.	Directorate General of Foreign Trade constituted under the Foreign Trade (Development and Regulation) Act, 1992	Grant of licence for import of hazardous wastes     Refusal of licence for hazardous wastes prohibited for imports and export
6.	Port Authority under Indian Ports Act, 1908 (15 of 1908) and Customs Authority under the Customs Act, 1962 (52 of 1962)	i. Verify the documents ii. Inform the Ministry of Environment and Forests of any illegal traffic iii. Analyse wastes permitted for imports and exports iv. Train officials on the provisions of the (Management, Handling and Transboundary Movement) Rules, 2008 and in the analysis of hazardous wastes
		v. Take action against exporter/importer for violations under the Indian Ports Act, 1908/Customs Act, 1962

[See rules 5(3) and (7)]

### APPLICATION FOR OBTAINING AUTHORISTION FOR COLLECTION/RECEPTION/TREATMENT/TRANSPORT/STORAGE /DISPSOAL OF HAZARDOUS WASTE\*

From:	
	e i de la companya del companya de la companya de la companya del companya de la companya del companya de la companya de la companya de la companya de la companya del companya de la comp
To	
	The Member Secretary,
Sir,	
	I / We hereby apply for authorisation/renewal of authorisation under sub-rule (3) of Rule the Hazardous Waste (Management, Handling and Transboundary Movement) Rules, 2008 election/reception/treatment/ transport/storage/disposal of hazardous wastes.
	For Office Use Only
5.	Code No.
6.	Whether the unit is situated in a critically polluted area as identified by Ministry of Environment and Forests;
	To be filled in by Applicant
	Part A: General
3.	(a) Name and address of the unit and location of activity:
	(b) Authorisation required for ( Please tick mark appropriate activity / activities :
	G) collection
	(i) collection (ii) reception
	2.5
	(vi) disposal
	(c) In case of renewal of authorisation previous authorisation number and date
*	delete whichever is not applicable

4.		ether the unit is generating hazardous waste as defined in these Rule	ș:			
	(b) If so	the type and quantity of wastes (in Tonnes/KL)	:			
5.	(a) Tota	al capital invested on the project (in Rupees)				
		r of commencement of production	: -			
		ether the industry works general/ 2 shifts/ round the clock				
6.	(a) List	and quantum of products and by-products (in Tonnes/KL)				
		and quantum of raw material used (in Tonnes/KL)	:			
7.	Furnish a flow diagram of manufacturing process showing input and output in terms of products, waste generated including for captive power generation and demineralised water.					
		Part B: Hazardous Waste				
8.	Hazard	ous Wastes:				
	(a)	Type of hazardous wastes generated as defined under these Rules	:			
	(b)	Quantum of hazardous waste generated				
	(c)	Sources and waste characteristics	: (	Also		
	. /	indicate wastes amenable to recycling, re-processing and reuse)	10			
	(d)	Mode of storage within the plant, method of disposal and ca	pácity: (p	rovide		
		details).				
9.		dous Wastes generated as per these Rules from storage of hazardo d under the Manufacture, Storage and Import of Hazardous Chemica				
		Part C: Treatment, Storage and Disposal Facility				
10.	Detaile	d proposal of the facility (to be attached) to include	:	14		
	(i)	Location of site (provide map)				
	(ii)	Name of waste processing technology	:	,		
	(iii)	Details of processing technology				
	(iv)	Type and Quantity of waste to be processed per day				
	(v)	Site clearance (from local authority, if any)				
	(vi)	Utilization programme for waste processed (Product Utilization)				
	(vii)	Method of disposal (details in brief-be given)				
	(vii)	Quantity of waste to be disposed per day	*			
	(ix)	Nature and composition of waste				
	- 7	하는 일반 경기 전 경기				
	(x)	Methodology and operational details of land filling/incineration	•			
	(xi)	Measures to be taken for prevention and control of				
	7 111	environmental pollution including treatment of leachate	:			
	(xii)	Investment on Project and expected returns	:			
	(xiii)	Measures to be taken for safety of workers working in the plant	:			
Plac	e:	Signature :				
Date		Designation:				
~		Designation				

[See rule 5(4)]

FORM FOR GRANT/RENEWAL OF AUTHORISATION BY SPCB/PCC FOR OCCUPIERS, REPROCESSORS, REUSERS AND OPERATORS OF FACILITIES FOR COLLECTION, RECEPTION, TREATMENT, STORAGE, TRANSPORT, AND DISPOSAL OF HAZARDOUS WASTE

1.	Number of authorisation and date of issue :
2.	operate a facility for collection, reception, treatment, storage, transport and disposal of hazardous waste on the premises situated at.
3.	The authorisation granted to operate a facility for generation, collection, reception, treatment, storage, transport and disposal of hazardous wastes.
4	The authorisation shall be in force for a period of
5	The authorisation is subject to the conditions stated below and the such conditions as may be specified in the rules for the time being in force under the Environment (Protection) Act, 1986.
	Date: Signature of Issuing Authority Designation and Seal
Terr	ns and conditions of authorisation
1.	The authorisation shall comply with the provisions of the Environment (Protection) Act

- 1986, and the rules made there under.
- The authorisation or its renewal shall be produced for inspection at the request of an 2. officer authorised by the SPCB/PCC.
- The person authorised shall not rent, lend, sell, transfer or otherwise transport the 3. hazardous wastes without obtaining prior permission of the SPCB/PCC.
- Any unauthorized change in personnel, equipment as working conditions as mentioned in 4. the application by the person authorised shall constitute a breach of his authorisation.
- It is the duty of the authorised person to take prior permission of the SPCB/PCC to close 5. down the facility.
- An application for the renewal of an authorisation shall be made as laid down under these 6. Rules.
- Any other conditions for compliance as per the Guidelines issued by the MoEF or CPCB. 7.

[See rule 5 (6), and 22 (1) ]

### FORMAT FOR MAINTAINING RECORDS OF HAZARDOUS WASTES BY THE OCCUPIER OR OPERATOR OF A FACILITY

Jescrip	tion of hazardo	us waste	0 319		:		
Physio descri	eal form with	Chemical	form	Total volume (n	n <sup>3</sup> ) and weight (in kg.)		
			27				
				-	W		
Descrip Date	tion of storage	storage of		Method of tr	: eatment of hazardo		
		storage of			: eatment of hazardo		
	Method of	storage of		Method of tr	: eatment of hazardor		
	Method of	storage of		Method of tr	: eatment of hazardor		
	Method of	storage of		Method of tr	: eatment of hazardor		
Date	Method of	storage of astes	Date	Method of tr wastes			

6. Details of disposal of hazardous waste

Date of disposal	Concentration of hazardous constituents in the final waste form	Site Of (identify location relevant drawing reference)		Method disposal	of	Persons involved disposal	in
			4				

7. Data on environmental surveillance

Date of measu-	Analysis water	of g	round	Analysis of soil samples Analysis of samples		Analysis of soil samples		Analysis of air samples		Analysis of any	
rement	Locatin of sampling	Depth of sampling	Data	Location of sampling	Depth of sampling	Data	Location of sampling	Data	other samples (give details)		
-											

- Details of hazardous waste sold/auctioned to the recyclers or reprocessors or re-users:
- 9. Details of hazardous waste reused or recycled

Date	Total Quantity of Hazardous Wastes generated	Details of hazardous waste minimization activity	Materials received	Final Quantity of waste generated	Net reduction in waste generation quantity and percentage

D	24 1		
-	-	-	-

Name and signature of the Head of facility

Place:

[See rules 5(6) and 22 (2)]

# FORM FOR FILING ANNUAL RETURNS BY THE OCCUPIER OR OPERATOR OF FACILITY

[To be submitted by occupier/operator of disposal facility to State Pollution Control Board/ Pollution Control Committee by 30<sup>th</sup> June of every year for the preceding period April to March]

1.	Name and address of the generator/operator of facility	:				
2.	Name of the authorised person and full address with telephone and fax number	:				
3.	Description of hazardous waste	:	Physical for description	rm with	Chemical fo	rm
4.	Quantity of hazardous wastes (in MTA)		Type of hazardo (a) (b) (c)	ous waste	Quantity (in	n Tonnes /KL)
5.	Description of Storage	:			1	
6.	Description of Treatment	:				
7.	Details of transportation	:	Name & address of consignee	Mode of packing	Mode of transportation	Date of transportation
8.	Details of disposal of hazardous waste	:		Mode of packing	Mode of transportatio	Date of transportation
9.	Quantity of useful materials sent back to the manufacturers* and others#	:	Name and material sent b Manufacturers Others	type of oack to	Quantity in T	onnes/KL

ę.	6	lelete	Wh	rich	ever	is	not	appl	licable	2
	#	enclo	se	list	of or	the	ras	genci	ies.	

	Signature	
Date:	Designation	
Place ·	E.S. 39	

[See rule 8(1) ]

# FORM OF APPLICATION FOR GRANT/RENEWAL OF REGISTRATION OF INDUSTRIAL UNITS POSSESSING ENVIRONMENTALLY SOUND MANAGEMENT FACILITIES FOR REPROCESSING/RECYCLING

{To be submitted to the Central Pollution Control Board in triplicate by the Reprocessor/Recycler} Name and Address of the unit Name of the occupier or owner of the unit with designation, Tel / Fax: Date of commissioning of the unit: No. of workers (including contract 4 labourers ) a) Water (Prevention & Control of Pollution) Consent Validity Act, 1974 valid up to..... b) Air (Prevention & Control of Pollution) Act, 1981 valid up to...... Name of Quantity Product Manufactured during the last the 6. in Metric Tonnes Product three years (Tonnes / Year ) or KL a) b) c) Raw material consumption during last Name the Quantity Raw Material in Metric Tonnes three years (Tonnes/ year) or KL consumed a) b) (2 Please attach manufacturing process flow diagram Manufacturing Process for each product (s) 9. Water Consumption Domestic......m<sup>3</sup>/day 10 Water Cess paid up to (date) Industrial/Domestic per Waste water generation 11 Actual......m3/day (avg. of last 3 months) consent......m3/day Waste water treatment (provide flow Industrial Domestic diagram of the treatment scheme)

Wastc water discharge	Analy such	ion sis of tr as pH, BC	eated wast	e water for parameters SS, O&G and any other	
Air Pollution Control				1 co ( attach details)	
a. Flow diagram for emission control system (s) installed for each process unit, utilities etc.				183	
<ul> <li>Dctails of facilities provided control of fugitive emission due to material handling, process, utilities etc.</li> </ul>			,	# 1 51	
c. Fuel consumption	Nam	ic of fuel		Quantity per Day/Month :	
	a)			•	
	b)				
d. Stack emission monitoring results	Stack Emiss attached to: NO, a		NO, and	sions (for SPM, SO <sub>2</sub> , and Metals (like Pb etc.)	
			35		
e. Ambient air quality	qual	ity	Paramete Pb, any c	ers (SPM, SO <sub>2</sub> , NO <sub>x,</sub> other ) in µg/ m <sup>3</sup>	
Hazardous waste management					
a. Waste generation :	S. No.	Name	Categor	Quantity (last 3 years)	
b. Details on collection, treatment and transport:					
(i) Please attach Details of the disposal facilities		-			
(ii) Please attach analysis report of characterisation of hazardous waste generated (including leachate test if applicable)					
Details of hazardous wastes proposed to be acquired through sale/negotiation/ contract or import as the case may be for use as raw material.	2. Qt 3. W A	ıantity red aste listir nnex IX (	ng & No. i List B) of I	n Annex VIII (List A)/ Basel Convention (BC)	
	Air Pollution Control  a. Flow diagram for emission control system (s) installed for each process unit, utilities etc.  b. Details of facilities provided control of fugitive emission due to material handling, process, utilities etc.  c. Fuel consumption  d. Stack emission monitoring results  e. Ambient air quality  Hazardous waste management:  a. Waste generation:  b. Details on collection, treatment and transport:  c. Disposal  (i) Please attach Details of the disposal facilities  (ii) Please attach analysis report of characterisation of hazardous waste generated (including leachate test if applicable)  Details of hazardous wastes proposed to be acquired through sale/negotiation/ contract or import as the case may be for use as raw	Air Pollution Control  a. Flow diagram for emission control system (s) installed for each process unit, utilities etc.  b. Details of facilities provided control of fugitive emission due to material handling, process, utilities etc.  c. Fuel consumption  Nam  a)  b)  d. Stack emission monitoring results  Stace attace  e. Ambient air quality  Hazardous waste management:  a. Waste generation:  S. No.  b. Details on collection, treatment and transport:  c. Disposal  (i) Please attach Details of the disposal facilities  (ii) Please attach analysis report of characterisation of hazardous waste generated (including leachate test if applicable)  Details of hazardous wastes proposed to be acquired through sale/negotiation/ contract or import as the case may be for use as raw  A set provided through sale/negotiation/ contract or import as the case may be for use as raw  A set provided through sale/negotiation/ contract or import as the case may be for use as raw  A set provided through sale/negotiation/ contract or import as the case may be for use as raw	Location	Analysis of treated wast such as pH. BOD, COD, as stipulated by the SPCB.  Air Pollution Control  a. Flow diagram for emission control system (s) installed for each process unit, utilities etc.  b. Details of facilities provided control of fugitive emission due to material handling, process, utilities etc.  c. Fuel consumption  d. Stack emission monitoring results  Stack attached to:  No, and in partice  a. Waste generation  h. Details on collection , treatment and transport  c. Disposal  (i) Please attach Details of the disposal facilities  (ii) Please attach analysis report of characterisation of hazardous waste generated (including leachate test if applicable)  Details of hazardous wastes proposed to be acquired through sale/negotiation/ contract or import as the case may be for use as raw  Location.  Name Category  No.  I Name  2. Quantity required per y 3. Waste listing & No. i Annex IX (List B) of J. Annex IX (List B) of J	

17	Occupational safety and Health aspects	Please provide details of facilities provided
18	Remarks	
	(i) whether industry has provided adequate pollution control system/ equipment to meet the standards of emission/effluent.	
	(ii) whether HW collection and Treatment, Storage and Disposal Facility (TSDF) are operating satisfactorily.	
	(iii) Whether conditions exists or likely to exists of the hazardous waste being handled /processed of posing immediate or delayed adverse impacts on the Environment.	
	(iv) Whether conditions exists or is likely to exists of the wastes being handled / processed by any means capable of yielding another material eg, leachate which may possess eco-toxicity.	
19	Any other Information i) ii) iii)	
20	List of enclosures as per rule	

Signature	;
Designation	:

Date:.....

### FORM 6 [see rules 8 (7)]

## FORM FOR FILING ANNUAL RETURNS AND RECORDS ON RECYCLABLE HAZARDOUS WASTES BY THE RECYCLERS

[To be submitted by recyclers to State Pollution Control Board/Pollution Control Committee by 30<sup>th</sup> June of every year for the preceding period April to March]

1. Name and address of the recycler

1							
	Name of the authorized person and full address with telephone and fax number:						
	Installed annual capacity to recycle or dispose the hazardous waste (in MTA):		0.9				
1.	Quantity hazardous waste (in MTA) purchased/sold	Type of wastes	Source purchase/so	of old	Quantit (in MT.	T.	
				W. S			
5.	Quantity of hazardous wastes processed:	Type processe	of wastes	100000	antity MTA)		
5.	Quantity and type of material recovered (in MTA)	Type of recovered	of material	1000	antity MTA)		
7.	Quantity of useful materials sent back to the generators/ manufacturers* and others*	material to	Manufacturers*		antity nnes/KL	in	
3.	Quantity of hazardous waste generated (in MTA) and its disposal methods.	Type of wastes	Quantity (in MTA)	100000000	thod psoal	of	
	elete whichever is not applicable enclose list of other agencies				Signatur Designat		
Inte	e :						

[See rule 15 (1) and 16 (1)]

# APPLICATION FOR IMPORT OR EXPORT OF HAZARDOUS WASTE FOR REPROCESSING/RECYCLING/REUSE

From						n
	Constraint Section					
			8			
			TO BE MAI	LED BY IMP	ORTER	
		9				
To			34			
	The Me	mber Secretar	y,			
				rol Board/	Pollution	Control Committee
Sir,						
I/we	apply for p	permission for	import of rec	yclahle hazardo	ous wastes.	
			FOR OF	FICE USE O	NLY	
1.	Code No.	ž			:	
2.	Whether	the unit is situ	ated in a critic	allv		20
۷.		area as identif				
			nt and Forests		: If yes	provide details.
					161	
			TO DE EU L	ED IN BY AP	DIICANT	
			TO BE FILL	ED IN DI AF.	FLICANI	
1				ter with telepho		· · · · · · · · · · · · · · · · · · ·
2.	Details	The second secon			d for recyclin	g/reprocessing/rcuse:
	S.No.	Particulars	Six digit	Constituent	Quantity MT/KL	Any special handling
	177 (4)	of hazardous	Code No.*	(s) expected	WII/KL	requirement?
		wastes			+	
				9:		
						3

*	(Here	enter	as	reference	nomenclature,	the	equivalent	śix	digit	code	no.	from
					issued pursua							
75/442	Z/EEC o	n wast	e or	its equival	lent as the case	may	be).					

- The hazardous waste permitted shall be fully insured for transit as well as for any accidental occurrence and its cleanup operation.
- 4. The exported wastes shall be taken back, if it creates a genuine environmental hazard or shall take all such measures to treat and dispose in an environmentally benign manner upto the satisfaction of concerned SPCB/PCC. All such costs involved in such operation shall be borne by Exporter and/or Importer
- Name and Address of the importer with telephone number :
- 6. Whether authorization obtained

(Enclose the copy).

Whether you have received such imported hazardous waste in the past and if yes give
details.

S.No	Description of hazardous wastes	Country of Export	- Year	Quantity in tones
			1	

- Whether the importer has
  - (a) Adequate facility to handle imported hazardous waste :(If yes details).
  - (b) Adequate facility to handle the hazardous wastes generated by the use of such imported hazardous wastes :( Provide details)
- 9. Break-up of the imported wastes

a. The total quantity applied for

:..... Tonnes

furnish

 Out of (a) above, how much quantity after initial in-situ purification, will be available as raw material

... Tonnes

c. Out of (b) above, how much quantity will be converted into the useful product or co-product

:..... Tonnes

10. Means of Transport (Road, Rail, inland waterway, sea, air) including country of export, transit and import, also point of entry and exit where these have been designated.

11.	Information on special handling requirements	including emergency provision in case of
	accident	: (Attach details)

### 12. Undertaking

I hereby solemnly undertake that

- (i) The full consignment shall be cleared in one lot by arranging authorised transporter under my supervision with due prior intimation to the SPCB/PCC, District Collector and Police Station and the imported waste shall be admitted in an enclosure especially provided in the premises.
- (ii) The waste permitted shall be fully insured for transit as well as for any accidental occurrence and its clean-up operation.
- (iii) The record of consumption and fate of the imported waste shall be monitored and report sent to the SPCB/PCC every fortnight.
- (iv) At every step of consumption of 25, 50, 75 and 100% of the imported waste, the situation in the store shall be shown to the SPCB/PCC at our cost.
- (v) The hazardous waste which gets generated in our premises by the use of imported hazardous wastes in the form of raw material shall be treated and disposed of and only as per conditions of authorisation.
- (vi) I agree to bear the cost of export and mitigation of damages if any.
- (vii) I am aware that there are significant penalties for submitting a false certificate/ undertaking/ disobedience of the rules and lawful orders including the possibility of fine and imprisonment.

	Signature of the Applicant
Date	Designation
Place	

### Form 8

# [See rules 15 (1) and 16 (1]) APPLICATION FOR TRANSBOUNDARY MOVEMENT OF HAZARDOUS WASTE

S. No.	Description	Details to be furnished by the Exporter/Importer
1.	Exporter (Name & Address)	
	Contact person :	
	Tel/fax :	
	Reason for export :	
2.	Importer/Recycler (Name & Address)	
	Contact person :	
*	Tel/fax :	
3.	Application concerning (1)	
	Applicants reference number	= -
	A. Single / Multiple movement	
	B. Recovery/Reprocessing Operation :	3
	C. Pre-authorized recovery/reprocessing facility (1):	
4.	Total intended number of shipments :	1
5.	Estimated quantity (3) in Kg/Liters :	
6.	Intended date(s) or period of time for shipment(s) :	
7.	Intended carrier(s) (name, address) (2)	
	Contact person: Tel/fax. :	
8.	Waste generator (s) (Name, address) (2)	
	Contact Person Tel/fax	
	Site of generation & Process	
9.	Method(s) of recycling (4)	
	R Code :	
	Technology employed :	
10.	Means of transport (4)	
11.	Packaging type(s) (4)	
12.	(i) Designation and complete chemical composition of waste (attach details)	of

	(ii) Special handling requirements :	
13.	Physical characteristics (4)	
14.	Waste identification code :	
	Basel No :	3 1
	OECD No. :	
	UN No.	
	ITC (IIS) :	
	Customs Code (H.S.)	
	Other (specify)	
15	OECD classification (1) (attach details)	
100000	(a) amber/red/other	
	(b) Number	
16.	Y- Number (4)	
10.		-
17.	H-Number (4)	
18.	(a) UN identification Number	
1 1 1 1 1 1 1 1 1 1 1 1 1 1 1 1 1 1 1 1	(b) UN shipping name :	
0.05	(c) UN class (4)	
	(d) Other :	-
19.	Concerned states, code number of competent authoritics, and specific points of entry and exit :  State of export :	
	States of transit	
	State of import :	
20.	Customs offices of entry and/or departure	
	Entry: Departure :	
21.	Exporter's / Generator's declaration: I certify that the information is complete and correct to my best knowledge. I also certify that Legally-enforceable written contractual obligations have been entered into and that any applicable insurance or other financial guarantees are or shall be in force covering the transboundary movement.	
200	Name: Signature:	5
22.	Number of annexes attached	

	FOR USE BY COMPETENT AUTH	ORITES
23.	To be completed by competent authority of Import :	F.M.
	Notification Received on :	
	Transit ( Basel) :	
	a) Acknowledgement sent on :	1
	b) Name of Competent authority, Stamp and/or signature	
4	Consent to the movement provided by the competent authority of (Country)	36
	a) Consent given on :	
	b) Consent expires on :	
	c) Specific condition :	(Yes/No) (Please attach)
	d)Name of Competent authority, Stamp	( Least attach)
	and/or signature :	- N
		-
!5	COUNTRY OF EXPORT/DISPATCH OR CUSTOMS OFFICE OF EIXIT	
25	CUSTOMS OFFICE OF EIXIT	
25	CUSTOMS OFFICE OF EIXIT  The waste described overleaf has left the country on:	
:5	CUSTOMS OFFICE OF EIXIT  The waste described overleaf has left the country on: Stamp:	
:5	CUSTOMS OFFICE OF EIXIT  The waste described overleaf has left the country on:	
	CUSTOMS OFFICE OF EIXIT  The waste described overleaf has left the country on: Stamp : Signature :	
	CUSTOMS OFFICE OF EIXIT  The waste described overleaf has left the country on: Stamp : Signature :  COUNTRY OF IMPORT/DESTINATION :	
26.	CUSTOMS OFFICE OF EIXIT  The waste described overleaf has left the country on: Stamp : Signature :	
	CUSTOMS OFFICE OF EIXIT  The waste described overleaf has left the country on: Stamp : Signature :  COUNTRY OF IMPORT/DESTINATION : The waste described overleaf has entered the country	
	CUSTOMS OFFICE OF EIXIT  The waste described overleaf has left the country on: Stamp : Signature :  COUNTRY OF IMPORT/DESTINATION : The waste described overleaf has entered the country on :	
26.	CUSTOMS OFFICE OF EIXIT  The waste described overleaf has left the country on: Stamp : Signature :  COUNTRY OF IMPORT/DESTINATION : The waste described overleaf has entered the country on : Stamp : Stamp :	
	CUSTOMS OFFICE OF EIXIT  The waste described overleaf has left the country on: Stamp : Signature :  COUNTRY OF IMPORT/DESTINATION : The waste described overleaf has entered the country on : Stamp :	Name of Entry Departure
6.	CUSTOMS OFFICE OF EIXIT  The waste described overleaf has left the country on: Stamp:: Signature::  COUNTRY OF IMPORT/DESTINATION: The waste described overleaf has entered the country on: Stamp:: Stamp:: Signature:: STAMPS OF CUSTOMS OFFICES OF TRANSIT	Name of Entry Departure
6.	CUSTOMS OFFICE OF EIXIT  The waste described overleaf has left the country on: Stamp:: Signature::  COUNTRY OF IMPORT/DESTINATION: The waste described overleaf has entered the country on: Stamp:: Stamp:: Signature:: STAMPS OF CUSTOMS OFFICES OF TRANSIT	
6.	CUSTOMS OFFICE OF EIXIT  The waste described overleaf has left the country on: Stamp:: Signature::  COUNTRY OF IMPORT/DESTINATION: The waste described overleaf has entered the country on: Stamp:: Stamp:: Signature:: STAMPS OF CUSTOMS OFFICES OF TRANSIT	

Notes: (1) Enter X in appropriate box; (2) Attach list if more than one; (3) Attach detailed list of multiple shipment; (4) See following codes

### List of abbreviations used in the Movement Document

RECOV	VERY OPERATIONS (S.No. 9)
RI	Use as a fuel (other than in direct incineration) or other means to generate energy
R 2	Solvent reclamation/regeneration
R 3	Recycling/reclamation of organic substances which are not used as solvens
R 4	Recycling/reglamation of metals and metal compounds
R 5	Recycling/reclamation of other inorganic materials
R 6	Regeneration of acids or bases
R 7	Recovery of components used for pollution abatement
R 8	Recovery of components from catalyst
R 9	Lland oil to refining or other reuses of previously used oil
R 10	Land treatment resulting in benefit to agriculture or ecological improvement
R 11	these of residual materials obtained from any of the operations numbered K 1 to 10
R 12	Exphange of wastes for submission to any of the operations numbered K I to K II
R 13	Accumulation of material intended for any operation numbered R 1 to R 12

MEANS OF FRANSPORT (S.No.10)	PACKAGING TYPES (S.No.11)	H NUMB	ER (S.No.17)	AND UN CLASS (S.No. 18)
R= Road	1. Drum	UN	Н	Designation
T= Train/Rail	2.Wooden	Class	Number_	Explosive
	barrel	1	H1	Inflammable liquids
S=Sea	3. Jerrican	3	H 3	Inflammable solids
A= Air	4. Box	4.1	H 4.1	Constituents or wastes
W=Inland Waterways	5. Bag 6.Composite	4.2	H 4.2	liable to spontaneous combustion
	packaging 7.Pressure receptacle 8. Bulk	4.3	H 4.3	Constituents or wastes which, in contact with Water emit inflammable gases
	9.Other	5.1	H 5.1	Oxidizing
	(specify)	5.2	H 5.2	Organic peroxides
	(specify)	6.1	H 6.1	Poisonous (acute)
		6.2	H 6.2	Infectious wastes
		8	H 8	Corrosives
		9	H 10	Liberation of toxic gases in contact with air or water
		9	H 11,	Toxic ( delayed or chronic)
		9	H 12	Ecotoxic
		9	H 13	Capable, by any means after disposal of yielding another material e.g leachate, which Possesses any of the characteristics listerabove

PHYSICAL CHARACTERISTICS (Sl. No. 13)	1. Powdery/powder
	2. Solid
	3. Viscous/paste
	4. Sludge
	5. Liquid
	6. Gaseous
	7.Other (specify)

# FORM 9 [See rules 15 (5) and 16 (5)] TRANSBOUNDARY MOVEMENT - MOVEMENT DOCUMENT

S. No.	Description		Details to be furnished by the Exporter/Importer
1.	(i) Exporter (Name & Address)	:	
	Contact person	:	
	Tel./Fax	:	
	(ii) Waste Generator (name and address) (1)	:	
	Contact person with Tel./Fax	1	
State 1	Site of generation		2.7
2	Importer/recycler (name & address)	:	
	Contact person with Tel./Fax	:	
3.	Corresponding to applicant Ref. No.	:	
	Movement subject to single/multiple.		
4.	Serial number of shipment	:	The second secon
5.	(a) 1 <sup>st</sup> Carrier (Name, address)	:	
	Registration number	:	
	Tel/fax		
	Identity of Means of Transport (3)	÷	
	Date of Transfer	;	
-	Signature of Carrier's representative	:_	
	(b) 2 <sup>nd</sup> Carrier (name, address)	;	
	Registration number Tel/fax		
	Identity of Means of Transport (3)		
	Date of Transfer		-
	Signature of Carrier's representative		2
	(c) Last Carrier (name, address) (4)	· ·	
	Registration number		60
	Tel/fax		
	Identity of Means of Transport (3)		
	Date of Transfer		<i>P</i>
	Signature of Carrier's representative		(ii
6.	Disposer (name, address)		

	Contact person	:	
	Actual site of disposal		
	Tel/fax	:	Test at
7.	Method(s) of recovery	:	
	R code	:	
	Technology employed* *(Attach details	if necessary).	
8.	Designation and chemical composition of	the waste :	
9.	Physical characteristics (3),		1
10.	Actual quantity Kg/litre		
11.	Waste identification code	:	
	Basel No	: 1	
	OECD No.	:	
	UN No.	: 1	
	ITC (HS)	;	
	Customs Code (II.S.)	1	
	Other (specify)	: :	
12.	OECD Classification (2) (a)amber/red/other[attach details] (b) number		
13.	Packaging Type <sup>(3)</sup>	:	
	Number	:	West-
14.	UN Classification		
	UN shipping name	:	
	UN identification No.	:	
	UN Class (3)	4.	
	11 Number (3)		
	Y Number	:	
15.	Special handling requirements	:	
16.	Actual date of shipment	:	
17.	Exporter's declaration: I certify that the information in SI No.1 of and correct to my best knowledge. I also enforceable written contractual obligation into, that any applicable insurance or other are in force covering the transboundary in necessary authorizations have been received authorities of the States concerned.  Date: Signature:  Name:	s have been entered or financial guarantees overment and that all	

ТО	BE COMPLETED BY IMPORTER/RECYCLER	
18.	Shipment received by Importer/Recycler	
	Quantity received Kg/litres  Date: Name: Signature	
19.	Shipment received at recycler :	10 to
	Quantity received at recycler: Kg/litres	
	Quantity received and accepted: Kg/litres  Date: Name: Signature	
20.	Approximate date of recycling :	To see 1 East 2
21	Method of recycling	
22.	I certify that the Recycling of the wastes described above will be completed as per HW (M, H and TM) Rules Signature: Date:	
23.	SPECIFIC CONDITIONS ON CONSENTING TO THE MOVEMENT :	( attach details)

Notes:- (1) Attach list, if more than one; (2) Enter X in appropriate box; (3) See codes on the reverse (x) Immediately contact Competent Authority; (4) if more than three carriers, attach information as required in Sl.No. 5.

### List of abbreviations used in the Movement Document

RECO	VERY OPERATIONS (S.No. 7)
RI	Use as a fuel (other than in direct incincration) or other means to generate energy
R 2	Solvent reclamation/regeneration
R3	Recycling/reclamation of organic substances which are not used as solvents
R 4	Recycling/reclamation of metals and metal compounds
R.5	Recycling/reclamation of other inorganic materials
R 6	Regeneration of acids or bases
R 7	Recovery of components used for pollution abatement
R 8	Recovery of components from catalysts
R9	Used oil re-refining or other reuses of previously used oil
R 10	Land treatment resulting in benefit to agriculture or ecological improvement
RII	Uses of residual materials obtained from any of the operations numbered R 1 to 10
R 12	Exchange of wastes for submission to any of the operations numbered R 1 to R 11
R 13	Accumulation of material intended for any operation numbered R 1 to R 12

MEANS OF TRANSPORT (S.No.5)	PACKAGING TYPES (S.No.13)	H NUMBE 14)	ER (S.No.14)	AND UN CLASS (S.No.
R= Road	1. Drum	UN	H	Designation
T= Train/Rail	2. Wooden barrel	Class	Number	
S=Sea	3. Jerrican	1	H1	Explosive
∧= Air	4. Box	3	H 3	Inflammable liquids
W=Inland	5. Bag	4.1	H 4.1	Inflammable solids
Waterways		4.2	H 4.2	Constituents or wastes
	6.Composite packaging	100000		liable to spontaneous combustion
ii.	7.Pressure	4.3	H 4.3	Constituents or wastes which, in contact with
	8. Bulk			Water emit inflammable gases
145	9. Other (specify)	5.1	H 5.1	Oxidizing
112-		5.2	11 5.2	Organic peroxides
	46, 47, 4	6.1	H 6.1	Poisonous (acute)
	3 Bet	6.2	H 6.2	Infectious wastes
		8	118	Corrosives
1.0		9	H 10	Liberation of toxic gases in contact with air or water
٠		9	H 11	Toxic ( delayed or chronic)
		9	H 12	Ecotoxic
gartes "		9	H 13	Capable, by any means, after disposal
				of yielding another material e.g. leachate, which Possesses any of the characteristics listed above

PHYSICAL CHARACTERISTICS (SI. No. 09)	1. Powdery/powder	
I II I SICAL CILITATION ( )	2. Solid	
	3. Viscous/paste	
	4. Sludge	
	5, Liquid	
	6. Gaseous	
	7.Other (specify)	

Y Number (S.No.13) refer to categories of waste listed in Annexure I and II of the Basel Convention as well as more detailed information can be found in an instruction manual available from the Secretariat of the Basel Convention

### FORM 10 [See rule 15 (7) and 16 (7)]

# FORMAT FOR MAINTAINING RECORDS OF HAZARDOUS WASTE IMPORTED AND EXPORTED

1.	Name and address of the importer/exporter	:
2.	Date and reference number of issuance of	

permission to import/export hazardous wastes

3. Description of hazardous waste

S.No	Dates of import/export and relevant consignment numbers	222	Total volume and weight (in kilograms)	Physical form	Chemical form	Test report

Description of storage, treatment and reuse of hazardous waste

S.No	Dates of import/export and relevant consignment numbers	Total volume and weight (in kilograms)	Test report	Method of Storage	Method of treatment and reuse (give details)
-					7.000
		45-2			
	F-12- F - 100-8				
			7-7-		
					* ***** ******************************

[See rule 20 (2)]

### TRANSPORT EMERGENCY (TREM) CARD

[To be carried by the transporter during transportation of hazardous wastes, provided by the Occupier or Operator of a Facility]

1. Characteristics of hazardous wastes

No.	Type of Waste	Physical Properties/	Chemical Constituents	Exposure Hazards	First Aid Requirements
17.					

- Procedure to be followed in case of fire
- Procedure to be followed in case of spillage/accident/explosion
- For expert services, please contact
  - i) Name & Address
  - ii) Telephone No.

(Name and Signature of Occupier/authorized representative)

### FORM 12 [See rule 20(2)]

### MARKING OF HAZARDOUS WASTE CONTAINER

#### HAZARDOUS WASTE \*

Handle with Care

Waste Category No	Compatible Group
Total Quantity	Date of Storage
Contents and State of the Waste	:
Sender's Name & Address	Receiver's Name & Address
Phone	Phone
E-mail	E-mail
Tel. & Fax No	Tel.& Fax No
Contact Person	Contact Person
In case of emergency please contact	
	94 Table 9

#### Note:

- I. Background colour of lab I fluorescent yellow.
- 2. The words 'HAZARDOUS WASTES' & 'HANDLE WITH CARE' to be prominent and written in red in Hindi, English and in Vernacular Language
- 3. Label should be of non-washable material.
  - \* delete which ever is not applicable

# [See rule 21 (1)] HAZARDOUS WASTE MANIFEST

1.	Occupier's Name & Mai (including Phone No.)	iling Address				
2.	Occupier's Registration No.			-		
3.	Manifest Document No.					
4.		& Address		- VI		
5.	Type of Vehicle	;	(Truck/Tanker/	Special Ve	hicle)	
6.	Transporter's Registration No.					
7.	Vehicle Registration No.	:				
8.	Designated Facility Name & Site	Address :				+
9.	Facility's Registration No.	:				
10.	Facility's Phone	:				
11.	Waste Description	:				
12.	Total Quantity	-:				
13.	Consistency	\$ -t	(Solid/Semi-So	lid/Sludge	/Oily /Tarry	/Slurry)
14.	Transport Description of Wastes					
15.	Containers	:	Number	Typ	oe .	5
		W				
16.	Total Quantity	:			m³ or MT	
17.	Unit Wt/Vol.				m <sup>3</sup> or M	T
18.	Waste Category Number					
19.	Special Handling Instructions Information	& Additional :		2		
20.	OCCUPIER'S CERTIFICATE	:	I hereby deci			
			above by pro			
			categorised, pa			
			arc in all res			
0.0 2.8			transport by national govern			applicable
	Typed Name & Stamp:	Signature:	Month	Day	Year	
21.	'Transporter Acknowledgement Wastes	of Receipt of			-	
	Typed Name & Stamp:	Signature:	Month	Day	Year	
22.	Discrepancy Note Space					· · · · · · · · · · · · · · · · · · ·
23.	Facility Owner or Operator's Cer	tification of Rece	eipt of Hazardou	s Waste		
	Typed Name & Stamp:	Signature :	Month	Day	Year	
990	S.F.	- 13			1 1	
			F (E-27)		4 4 4 4	

### (See rule 24)

### FORMAT OF ACCIDENT REPORT -

[To be submitted by the occupier or operator of a facility and the transporter to the SPCB/PCC]

1.	The date and time of the accident		
2.	Sequence of events leading to accident	:	
3.	The hazardous waste involvement in accident	1	ť
4.	The date for assessing the effects of the accident on health or		
	the environment	2	
5.	The emergency measures taken	3	
6.	The steps taken to alleviate the effects of accidents	4	
7.	The steps taken to prevent the recurrence of such an accident		
[Place		Signature:	
Date:		Designation]	

## FORM 15

[see rule 26 (1) and (2)]

# APPLICATION FOR FILING APPEAL AGAINST THE ORDER PASSED BY CPCB/SPCB/PCC OF THE UNION TERRITORY

1.	Name and address of the person making the	appeal	:			
2.	Number, date of order and address of the au to which passed the order, against which app being made			ified copy o ttached).	f the	orde
3.	Ground on which the appeal is being made		:			
4.	Relief sought for		:			
5.	List of enclosures other than the order referr in para 2 against which the appeal is being f		:		33	
	a .					
		Signature			•••••	
1	Date:	Name and ad	ldress			

[F. No. 23-17/2006-HSMD] R. K. VAISH, Jt. Secy.

# FORM – 2 [See rule 4(8), 5(5) and 9 (5)]

# Form for Maintaining Records of E-Waste Handled / Generated Quantity in Metric Tonnes (MT) or Kilograms (Kg) per year

1.	Name & Address:		
	Producer /Collection Centre/Dismantler?		
	Recycler/ Bulk consumer *		
2.	Date of Issue of		
	Authorization*		
	Registration *		
3.	Validity of Authorization*		
	/Registration*		
4.	Types & Quantity of e-waste handled/	Category	Quantity
	generated	Item Description	
5.	Types & Quantity of e-waste stored	Category	Quantity
		Item Description	
6.	Types & Quantity of e-waste sent to authorized	Category	Quantity
	collection centre/ registered dismantler or		
	recycler	Item Description	
7.	Types & Quantity of e-waste transported*	Category	Quantity
		Quantity	
	Name, address and contact details of the		
	destination		
8.	Types & Quantity of e-waste refurbished*	Category	Quantity
		Item Description	•
	Name, address and contact details of the		
	destination of refurbished materials		
9.	Types & Quantity of e-waste dismantled*	Category	Quantity
		Item Description	
	Name, address and contact details of the		
10	destination		
10.	Types & Quantity of e-waste recycled*	Category	Quantity
		T. D.	
	Types & Quantity of materials recovered	Item Description	
		0	
	Name of the second of the seco	Quantity	
	Name, address and contact details of the		
11	destination	Catagory	Quantity
11.	Types & Quantity of waste treated & disposed	Category	Quantity
		Itam Description	
		Item Description	

<sup>\*</sup> Strike off whichever is not applicable

## FORM 3 [See rule 4(9), 5(4), 6(2), 7 (7), 8 (5) and 9 (5)]

## FORM FOR FILING ANNUAL RETURNS

[To be submitted by producer/collection centre/dismantler/recycler by 30th June following to the financial year to which that return relates].

Quantity in Metric Tonnes (MT) or Kilograms (Kg) per year

Name and address of the producer/collection centre/dismantler/recycler		
Name of the authorized person and complete address with telephone and fax numbers and email address		
Total quantity e-waste sold/purchased / sent for processing during the year of electrical and electronic equipment listed in the Schedule I (Attach list)		
Details of the above	Туре	Quantity
<b>DISMANTLERS:</b> Quantity of e-waste in MT purchased & sent to (category wise):		
<b>RECYCLERS:</b> Quantity of e-waste in MT purchased/processed (category wise):		
Name and full address of the destination with respect to 3 (A-B) above		
Type and quantity of materials segregated/recovered form e-waste of different categories as applicable to 3(A) & 3(B)	Туре	Quantity
	Name of the authorized person and complete address with telephone and fax numbers and email address  Total quantity e-waste sold/purchased / sent for processing during the year of electrical and electronic equipment listed in the Schedule I (Attach list)  Details of the above  DISMANTLERS: Quantity of e-waste in MT purchased & sent to (category wise):  RECYCLERS: Quantity of e-waste in MT purchased/processed (category wise):  Name and full address of the destination with respect to 3 (A-B) above  Type and quantity of materials segregated/recovered form e-waste of different	Name of the authorized person and complete address with telephone and fax numbers and email address  Total quantity e-waste sold/purchased / sent for processing during the year of electrical and electronic equipment listed in the Schedule I (Attach list)  Details of the above  Type  DISMANTLERS: Quantity of e-waste in MT purchased & sent to (category wise):  RECYCLERS: Quantity of e-waste in MT purchased/processed (category wise):  Name and full address of the destination with respect to 3 (A-B) above  Type and quantity of materials segregated/recovered form e-waste of different

Note: The applicant shall provide details of funds received (if any) from producers and its utility with an audited certificate.

✓ Enclose the list of recyclers to whom e-waste have been sent for recycling.

*	Strike	off whic	chever	is	not	applic	able

Place	
Date	Signature of the authorized person

# PRO-FORMA FOR ENVIRONMENT AND SOCIAL DETAILS FOR TRANSMISSION LINE AND SUB-STATIONS

	Environmental and Social details for Transmission Lines						
SN	DESCRIPTION	ALIGNMENT-I	ALIGNMENT-II	ALIGNMENT-III			
1.	Route particulars						
i)	Length						
ii)	Terrain						
2.	Environmental Details						
i)	Town in) Alignment (Near By)						
ii)	House within ROW						
iii)	Forest In Km / Ha						
a)	Type of forest						
b)	Density of forest						
c)	Type of Fauna & Flora						
d)	Endangered species if any						
e)	Historical/Cultural monument						
f)	Any other relevant information						
3.	Compensation cost						
i)	Crop						
ii)	Forest						
4.	No. of Crossing						
i)	Railway						
ii)	Transmission line						
iii)	River Xing etc						
5.	Construction Problem						
6.	O & M Problem						
7.	Overall Remarks						
8.	Reasons for selection of final route:						

Environment and Social details for Sub-station							
SI. No.	Study Point	Alt. I	Alt. II	Alt. III	Remarks		
01.	Location						
02.	Village Name						
03.	Size of Land						
04.	Type of Land (Govt./Pvt./others)						
05.	General Geography of Area						
06.	Agricultural/Cropping Pattern						
	Main types of crops Irrigation Facility						
07. i)	Socio-economic condition of area: Profession of existing population Agricultural (Self employment, Merchants, manufacturer, Transporters & Handicrafts etc.)						
ii)	Wage Earner (Skilled/Unskilled Labour)						
iii)	Others if any						
iv)	Natural Resource base						
v)	Political Influence						
08.	No./Name of villages effected I. Partly II. Fully						
09.	Total No. of families likely to be effected						
10.	No. of families whose part holding likely to be acquired						
11.	No. of families whose total holding likely to be acquired Land + Home Land Only Home only						
12.	Caste of PAPs/PAFs a) GC b) OBC c) SC/ST						
13.	General Pattern of Cultivation i.e. By owner On lease (Registered/ Un-						

	registered)		
14.	Loss of Structure House/Shop along with the status of occupants (Owner/Tenant/ Lease holder/squatter)		
15.	Others a) Common property resources like School, Ponds Grazing Ground, Religious Places b) Drainage facility		
16.	Tree/Plantation/Orchards (Approx.)		
17.	Cost of Land		
18.	Reasons for selection/rejection		

# STATEMENT FOR DETAILS OF SITES IDENTIFIED FOR SUB-STATIONS

SI. No.	Criteria	Site-I	Site-II	Site-III
1.0	Land			
1.1	Size (Acre) (M x M)			
1.2	Govt./Private/Forest land			
1.3	Agriculture/Wasteland			
1.4	Development			
1.5	Approximate cost			
1.6	Type of soil			
1.7	No. of owners			
1.8	Environment/Pollution in the vicinity			
1.9	Location with reference to nearest town			
1.10	H.F.L. Data			
1.11	Diversion of Nallah/Canal required			
1.12	Slope			
1.13	Extent of levelling required			
1.14	Land acquisition feasibility			
1.15	Rate of Govt. land			
1.16	No. of owners			
1.17	Exten. of approach			
1.18	Planned/unplanned development			
1.19	Size of sites			
1.20	No. of families displaced			
1.21	Required Government value			
1.22	Level of site with ref. to road level			
1.23	Distance from sea shore			
2.0	Approach			
2.1	What are the Obstacles in reaching site			

SI. No.	Criteria	Site-I	Site-II	Site-III
2.2	Approach road			
2.3	Length of approach road			
2.4	Distance from main road			
2.5	Unloading facility at Railway Station			
2.6	No. of Culverts required			
3.0	Community Facilities			
3.1	Drinking Water			
3.2	Drainage			
3.3	a) Post Office			
	b) Telephone			
	c) Telex			
3.4	Market			
3.5	Security			
3.6	Amendability			
3.7	Availability of construction water			
3.8	Availability of water			
3.9	Nearest EHC line			
3.10	Length of line between this site & nearest substation			
3.11	Length of line estimate			
3.12	Additional crossings			
3.13	Frontage for line take off			
3.14	Telephone/Telegraph line			
4.0	Others			

## SAMPLE TERMS OF REFERENCE (TOR) FOR BIODIVERSITY ASSESSMENT STUDY

## 1.0 Background:

Power transmission is a less intrusive activity. Its operational activities are totally different from other linear transportation corridors. However, it may have some negative impacts on area it traverses and affect any sensitive receptors in its vicinity. In order to ensure that there is minimum impact on any important biodiversity area encountered along the routes, if any, a specific Biodiversity Assessment Study for this stretch shall be undertaken by independent agency to provide necessary mitigation measures that can be incorporated into overall Environment Management Plan (EMP) of the project.

## 2.0 Objectives & Scope of the Study:

The above study aims in identifying potential impacts on flora and fauna and to suggest relevant compensatory and mitigatory measures to protect/conserve biodiversity in the likely impacted area along RoW of transmission line due to the project activity. To achieve this agency/consultant shall carry out a comprehensive study on biological, socio-economic aspects along the proposed routes (RoW) limited to affected biodiversity area and assess the potential impacts and risks (direct as well as indirect/ induced) due to the project activities and shall suggest appropriate measures for compensating & mitigating measures for managing the same. This study will describe the biodiversity values present on the development site and the impact of the project activity on these values and also identify reasonable measures and strategies that can be taken to avoid and minimise impacts on biodiversity.

### 3.0 Approach and Methodology of the Study:

The study will essentially carried out in two parts:

- i) Baseline study in order to determine what flora & fauna species of concern might be found along the route in such sensitive areas through review of data from secondary sources like important data base (IBAT Business), using Satellite imaginary like GIS and GPS technique, IUCN Red data lists, other literatures/publications, various notifications/gazette, forest/wildlife management plans and other studies, if available
- ii) Field study and collection of primary data along the route in protected/sensitive areas on key parameters like
  - a) Details of flora & fauna with special reference to endemic/threatened species population reported from the study area.
  - b) Description of habitat for such endemic/threatened species, , ecology and like threat including the breeding, foraging pattern and its conservation plan/biodiversity action plan undertaken, if any
  - c) Socio-economic values of the affected area vis-à-vis biodiversity values.
  - d) Consultations with forest/wildlife officials, local communities, technical & managerial staff of Utility and survey team.

## 4.0 Output:

The agency will submit biodiversity assessment report including management plan broadly covering following aspects:

- 1) Baseline status of diversity values project affected area: Biodiversity assessment shall include details on forest/ tree cover with species and girth distribution, density/crown, description of understory and middle storey flora & fauna, if any, survey of fauna including species abundance, major habitats, current distribution etc. The study also cover distribution of species in terms of seasonal issues related to breeding and feeding ecology and geographical issues related with the movement of wild species including species from cryptic habitats. This study also identify any rare, endangered, threatened, and endemic species of flora and fauna present along the route. If such species are present, the assessment shall also include geographical features and other associations important for survival of these species and their role in community ecology.
- 2) Study of ecological, environmental and socio-economic impacts: The study should concentrate on the likely impacts on flora & fauna including their role in community ecology due to project activities. The study shall include impact on socio-economic aspect and also impact on ancillary activities such as provision of access roads to site, on other resources on biodiversity value in the affected area.
- 3) Management Plan for bio-diversity conservation: Based on the assessment, suitable management plan shall be prepared describing adequate compensation, mitigation and management measures with respect to identified impacts, if any. It should focus on measures for conserving important resources, recommending avoidance of impacts by modifying design of specific activities/components if practical, minimum compensatory measures required by GoI/State government for mitigation and/or management measures for indirect or induced impacts, institutional arrangements including co-ordination mechanisms that need strengthening, description of roles and responsibilities, and budgetary resources required.

## **5.0 Resource Requirements:**

It is anticipated that the assignment will require a Biodiversity Expert assisted by a field team of support professionals including Ecologist, Wildlife Biologist, and Zoologist & Environmental Management/Planning Specialist etc.

### **6.0** Completion Schedule & Final Deliverables:

It is expected that the above study will be completed within 8-14 weeks from the date of issuance of Work Order. The agency will submit final report in both hard & soft copy with within 2 weeks of acceptance of report.

## Annexure- 18

# 13. FORM OF SAFETY PLAN TO BE SUBMITTED BY THE CONTRACTOR WITHIN SIXTY DAYS OF AWARD OF CONTRACT

# [TO BE EXECUTED ON A NON JUDICIAL STAMP PAPER WORTH RS. TWENTY ONLY]

### SAFETY PLAN

					under the				
firm/prop <i>suitably</i> success	prietary of for JV Cosors and p	concern hontractor] cermitted	naving its (hereinaft assigns)	Registered er called as for approval	Office at 'Contractor' v of(insert	which e name	[to expression sh of the Emplo	be modit all include byer),	fied tits a
(inse	ert registe	ered addr	ess of the	Employer).	Act, 1956 had	Contrac	t for		
	•			•	o <i>yer</i> ) ha of Award/Co				
issued)	(hereinaft	er called	the "Contr	act") in term	<ul> <li>(applicable s of which the e Engineer Ir</li> </ul>	e Contra	actor is requir	ed to sub	mit
					Award for its a			iliayel Ul	uie

NOW THEREFORE, the Contractor undertakes to execute the Contract as per the safety plan as follows:

- 1. THAT the Contractor shall execute the works as per provisions of Bidding Documents including those in regard to Safety Precautions / provisions as per statutory requirements.
- 2. THAT the Contractor shall execute the works in a well planned manner from the commencement of Contract as per agreed mile stones of work completion schedule so that planning and execution of construction works goes smoothly and consistently through out the contract duration without handling pressure in last quarter of the financial year/last months of the Contract and the shall be finalized in association with EMPLOYER Engineer In-charge/Project Manager from time to time as required.
- 3. THAT the Contractor has prepared the safe work procedure for each activity i.e. foundation works including civil works, erection, stringing (as applicable), testing & commissioning, disposal of materials at site / store etc. to be executed at site, which is enclosed at **Annexure 1A (SP)** for acceptance and approval of Engineer Incharge/Project Manager. The Contractor shall ensure that on approval of the same from Engineer In-charge/Project Manager, the approved copies will be circulated to Employer's personnel at site [Supervisor(s)/Executive(s)] and Contractor's personnel at site [Gang leader, supervisor(s) etc.] in their local language / language understood by gang.

THAT the Contractor has prepared minimum manpower deployment plan, activity wise as stated above, which is enclosed at **Annexure – 1B (SP)** for approval of Engineer Incharge/Project Manager.

- 4. THAT the Contractor shall ensure while executing works that they will deploy minimum 25% of their own experienced work force who are on the permanent roll of the company and balance 75% can be a suitable mixed with the hired gangs / local workers / casual workers if required. The above balance 75% work force should be provided with at least 10 days training by the construction agencies at sites and shall be issued with a certificate. No worker shall be engaged without a valid certificate. Hired gang workers shall also follow safe working procedures and safety norms as is being followed by company's workmen. It should also be ensured by the contractor that certified fitters who are climbing towers / doing stringing operations can be easily identifiable with a system like issue of Badge / Identification cards (ID cards) etc. Colour identification batches should be worn by the workers. Contractor has to ensure that inexperience workers / unskilled workers should not be deployed for skilled job.
- 5. THAT the Contractor's Gang leader / Supervisor / Senior most member available at every construction site shall brief to each worker daily before start of work about safety requirement and warn about imminent dangers and precautions to be taken against the imminent dangers (Daily Safety Drill). This is to be ensured without fail by Contractor and maintain record of each gang about daily safety instructions issued to workers and put up to EMPLOYER site In-charge for his review and record.
- 6. THAT the Contractor shall ensure that working Gangs at site should not be left at the discretion of their Gang Leaders who are generally hired and having little knowledge about safety. Gang leader should be experienced and well versed with the safe working procedures applicable for transmission line/ Sub Station works. In case gang is having Gang leader not on permanent roll of the company then additional Supervisor from company's own roll having thorough knowledge about the works would be deployed so as to percolate safety instructions upto the grass root level in healthy spirits. Contractor has to ensure close supervision while executing critical locations of transmission lines / sub stations and ensures that all safety instructions are in place and are being followed.
- 7. THAT the Contractor shall maintain in healthy and working condition all kind of Equipments / Machineries / Lifting tools / Lifting tackles / Lifting gears / All kind of Ropes including wire ropes / Polypropylene ropes etc. used for Lifting purpose during execution of the project and get them periodically examined and load tested for safe working load in accordance with relevant provisions and requirement of Building & other construction workers Regulation of Employment and Conditions of Services Act and Central Rule 1998, Factories Act 1948, Indian Electricity Act 2003 before start of the project. A register of such examinations and tests shall be properly maintained by the contractor and will be promptly produced as and when desired by the Engineer In-charge/Project Manager or by the person authorised by him. The Contractor has to ensure to give special attention on the formation / condition of eye splices of wire rope slings as per requirement of IS 2762 Specification for wire rope slings and sling legs.

THAT the Contractor has prepared a list of all Lifting machines, lifting Tools / Lifting Tackles / Lifting Gears etc. / All types of ropes and Slings which are subject to safe

working load is enclosed at **Annexure – 2 (SP)** for review and approval of Engineer Incharge/Project Manager.

8. THAT the Contractor has to procure sufficient quantity of Personal Protective Equipment (PPE)conforming to Indian / International standards and provide these equipment to every workman at site as per need and to the satisfaction of Engineer-in-charge/Project Manager of EMPLOYER. The Contractor's Site Supervisor/ Project Manager has to ensure that all workmen must use Personal Protective Equipment at site. The Contractor shall also ensure that Industrial Safety helmets are being used by all workmen at site irrespective of their working (at height or on ground). The Contractor shall further ensure use of safety shoes by all ground level workers and canvas shoes for all workers working at height, Rubber Gum Boots for workers working in rainy season and concreting job, Use of Twin Lanyard Full body Safety Harness with attachment of light weight such as aluminium alloy etc. and having features of automatic locking arrangement of snap hook, by all workers working at height for more than three meters and also for horizontal movement on tower shall be ensured by contractor. The Contractor shall not use ordinary half body safety harness at site. The Contractor has to ensure use of Retractable type fall arrestors by workers for ascending / descending on suspension insulator string and other similar works etc., Use of Mobile fall arrestor for ascending / descending from tower by all workers. The contractor has to provide cotton / leather hand gloves as per requirement, Electrical Resistance Hand gloves for operating electrical installations / switches, Face shield for protecting eyes while doing welding works and Dust masks to workers as per requirement. The Contractor will have to take action against the workers not using Personal Protective Equipment at site and those workers shall be asked to rest for that day and also their Salary be deducted for that day. EMPLOYER may issue warning letter to Project Manager of contractor in violation of above norms.

THAT the Contractor shall prepare a detailed list of PPEs, activity wise, to commensurate with manpower deployed, which is enclosed at **Annexure – 3 (SP)** for review and approval of Engineer In-charge/Project Manager. It shall also be ensured that the sample of these equipment shall be got approved from EMPLOYER supervisory staff before being distributed to workers. The contractor shall submit relevant test certificates as per IS / International Standard as applicable to PPEs used during execution of work. All the PPE's to be distributed to the workers shall be checked by EMPLOYER supervisory staff before its usage.

The Contractor also agrees for addition / modification to the list of PPE, if any, as advised by Engineer In-Charge/Project Manager.

9. THAT the Contractor shall procure, if required sufficient quantity of Earthing Equipment / Earthing Devices complying with requirements of relevant IEC standards (Generally IECs standards for Earthing Equipments / Earthing Devices are – 855, 1230, 1235 etc.) and to the satisfaction of Engineer In-Charge/ Project Manager and contractor to ensures to maintained them in healthy condition.

THAT the Contractor has prepared / worked out minimum number of healthy Earthing Equipments with Earthing lead confirming to relevant IS / European standards per gang wise during stringing activity/as per requirement, which is enclosed herewith at **Annexure** 

**– 4 (SP)** for review and acceptance of Engineer In-Charge/ Project Manager prior to execution of work.

- 10. THAT the Contractor shall provide communication facilities i.e. Walky Talkie / Mobile Phone, Display of Flags / whistles for easy communication among workers during Tower erection / stringing activity, as per requirement.
- 11. THAT the Contractor undertakes to deploy qualified safety personnel responsible for safety as per requirements of Employer/Statutory Authorities.

THAT the Contractor employing more than 250 workmen whether temporary, casual, probationer, regular or permanent or on contract, shall employ at least one full time officer exclusively as qualified safety officer having diploma in safety to supervise safety aspects of the equipment and workmen who will coordinate with Engineer In-charge /Project Manager/Safety Co-ordinator of the Employer. In case of work being carried out through sub contractors the sub – contractor's workmen / employees will also be considered as the contractor's employees / workmen for the above purpose. If the number of workers are less than 250 then one qualified safety officer is to be deployed for each contract. He will report directly to his head of organization and not the Project Manager of contractor He shall also not be assigned any other work except assigning the work of safety. The curriculum vitae of such person shall be got cleared from EMPLOYER Project Manager / Construction staff.

The name and address of such safety officers of contractor will be promptly informed in writing to Engineer In-charge with a copy to safety officer - In-charge before start of work or immediately after any change of the incumbent is made during the currency of the contract. The list is enclosed at **Annexure – 5A (SP)**.

THAT the Contractor has also prepared a list including details of Explosive Operator (if required), Safety officer / Safety supervisor / nominated person for safety for each erection / stringing gang, list of personnel trained in First Aid Techniques as well as copy of organisation structure of the Contractor in regard to safety. The list is enclosed at **Annexure – 5B (SP)**.

- 12. The Project Manager shall have the right at his sole discretion to stop the work, if in his opinion the work is being carried out in such a way that it may cause accidents and endanger the safety of the persons and/or property, and/or equipment. In such cases, the Contractor shall be informed in writing about the nature of hazards and possible injury/accident and he shall comply to remove shortcomings promptly. The Contractor after stopping the specific work can, if felt necessary, appeal against the order of stoppage of work to the Project Manager within 3 days of such stoppage of work and decision of the Project Manager in this respect shall be conclusive and binding on the Contractor.
- 13. THAT, if, any Employer's Engineer/ supervisor at site observes that the Contractor is failing to provide safe working environment at site as per agreed Safety Plan / EMPLOYER Safety Rule/ Safety Instructions / Statutory safety requirement and creates hazardous conditions at site and there is possibility of an accident to workmen or workmen of the other contractor or public or the work is being carried out in an un safe manner or he continues to work even after being instructed to stop the work by Engineer / Supervisor

at site / RHQ / Corp. Centre, the Contractor shall be bound to pay a penalty of Rs. 10,000/ - per incident per day till the instructions are complied and as certified by Engineer / Supervisor of Employer at site. The work will remain suspended and no activity will take place without compliance and obtaining clearance / certification of the Site Engineer / Supervisor of the Employer to start the work.

THAT, if the investigation committee of Employer observes any accident or the Engineer In-charge/Project Manager of the Employer based on the report of the Engineer/Supervisor of the Employer at site observes any failure on the Contractor's part to comply with safety requirement / safety rules/ safety standards/ safety instruction as prescribed by the Employer or as prescribed under the applicable law for the safety of the equipment, plant and personnel and the Contractor does not take adequate steps to prevent hazardous conditions which may cause injury to its own Contractor's employees or employee of any other Contractors or Employer or any other person at site or adjacent thereto, or public involvement because of the Contractor's negligence of safety norms, the Contractor shall be liable to pay a compensation of Rs. 10,00,000/- (Rupees Ten Lakh only) per person affected causing death and Rs. 1,00,000/- (Rupees One Lakh only) per person for serious injuries / 25% or more permanent disability to the Employer for further disbursement to the deceased family/ Injured persons. The permanent disability has the same meaning as indicated in Workmen's Compensation Act 1923. The above stipulations is in addition to all other compensation payable to sufferer as per workmen compensation Act / Rules

THAT as per the Employer's instructions, the Contractor agrees that this amount shall be deducted from their running bill(s) immediately after the accident, That the Contractor understands that this amount shall be over and above the compensation amount liable to be paid as per the Workmen's Compensation Act /other statutory requirement/ provisions of the Bidding Documents.

- 15. THAT the Contractor shall submit Near-Miss-Accident report alongwith action plan for avoidance such incidence /accidents to Engineer In-charge/ Project Manager. Contractor shall also submit Monthly Safety Activities report to Engineer In-charge/ Project Manager and copy of the Monthly Safety Activities report also to be sent to Safety In-charge at RHQ of the Employer for his review record and instructions.
- 16. THAT the Contractor is submitting a copy of Safety Policy/ Safety Documents of its Company which is enclosed at **Annexure 6 (SP)** and ensure that the safety Policy and safety documents are implemented in healthy spirit.
- 17. THAT the Contractor shall make available of First Aid Box [Contents of which shall be as per Building & other construction workers (Regulation of Employment and Conditions of Services Act and Central Rule 1998 / EMPLOYER Guidelines)] to the satisfaction of Engineer In-Charge/ Project Manager with each gang at site and not at camp and ensures that trained persons in First Aid Techniques with each gang before execution of work.
- 18. THAT the Contractor shall submit an 'Emergency Preparedness Plan' for different incidences i.e. Fall from height, Electrocution, Sun Stroke, Collapse of pit, Collapse of Tower, Snake bite, Fire in camp / Store, Flood, Storm, Earthquake, Militancy etc. while carrying out different activities under execution i.e. foundation works including civil works,

erection, stringing (as applicable), testing & commissioning, disposal of materials at site / store etc. which is enclosed at **Annexure – 7 (SP)** for approval of the Engineer In-Charge/ Project Manager before start of work.

19. THAT the Contractor shall organise Safety Training Programs on Safety, Health and Environment and for safe execution of different activities of works i.e. foundation works including civil works, erection, stringing (as applicable), testing & commissioning, disposal of materials at site / store etc. for their own employees including sub contractor workers on regular basis.

The Contractor, therefore, submits copy of the module of training program, enclosed at **Annexure – 9 (SP)**, to Engineer In-charge/Project Manager for its acceptance and approval and records maintained.

- THAT the Contractor shall conduct safety audit, as per Safety Audit Check Lists enclosed at Annexure - 8 (SP), by his Safety Officer(s) every month during construction of Transmission Lines / Sub Stations / any other work and copy of the safety audit report will be forwarded to the Employer's Engineer In-charge / Site In-charge/Project Manager for his comments and feedback. During safety audit, healthiness of all Personal Protective Equipments (PPEs) shall be checked individually by safety officer of contractor and issue a certificate of its healthiness or rejection of faulty PPEs and contractor has to ensure that all faulty PPEs and all faulty lifting tools and tackles should be destroyed in the presence of EMPLOYER construction staff. Contractor has to ensure that each gang be safety audited at least once in two months. During safety audit by the contractor, Safety officer's feedback from EMPLOYER concerned shall be taken and recorded. The Employer's site officials shall also conduct safety audit at their own from time to time when construction activities are under progress. Apart from above, the Employer may also conduct surveillance safety audits. The Employer may take action against the person / persons as deemed fit under various statutory acts/provisions under the Contract for any violation of safety norms / safety standards.
- 21. THAT the Contractor shall develop and display Safety Posters of construction activity at site and also at camp where workers are generally residing.
- 22. THAT the Contractor shall ensure to provide potable and safe drinking water for workers at site / at camp.
- 23. THAT the Contractor shall do health check up of all workers from competent agencies and reports will be submitted to Engineer In-Charge within fifteen (15) days of health check up of workers as per statutory requirement.
- 24. THAT the Contractor shall submit information alongwith documentary evidences in regard to compliance to various statutory requirements as applicable which are enclosed at **Annexure 10A (SP)**.

The Contractor shall also submit details of Insurance Policies taken by the Contractor for insurance coverage against accident for all employees are enclosed at **Annexure – 10B** (SP).

25. THAT a check-list in respect of aforesaid enclosures alongwith the Contractor's remarks, wherever required, is attached as **Annexure – Check List** herewith.

THE CONTRACTOR shall incorporate modifications/changes in this 'Safety Plan' necessitated on the basis of review/comments of the Engineer In-Charge/Project Manager within fourteen (14) days of receipt of review/comments and on final approval of the Engineer In-Charge/Project Manager of this 'Safety Plan', the Contractor shall execute the works under the Contract as per approved 'Safety Plan'. Further, the Contractor has also noted that the first progressive payment towards Services Contract shall be made on submission of 'Safety Plan' alongwith all requisite documents and approval of the same by the Engineer In-Charge/Project Manager.

IN WITNESS WHEREOF, the Contractor has hereunto set its hand through its authorised representative under the common seal of the Company, the day, month and year first above mentioned.

	For and on benait of
	M/s
WITNESS  1. Signature	Signature
Name	Name
Address	Address
2. Signature	Authorised representative
Name	(Common Seal)
Address	(In case of Company)

## Note:

All the annexure referred to in this "Safety Plan" are required to be enclosed by the contractor as per the attached "Check List"

1. Safety Plan is to be executed by the authorised person and (i) in case of contracting Company under common seal of the Company or (ii) having the power of attorney issued under common seal of the company with authority to execute such contract documents etc., (iii) In case of (ii), the original Power of Attorney if it is specifically for this Contract or a Photostat copy of the Power of Attorney if it is General Power of Attorney and such documents should be attached to this Safety Plan.

2. For all safety monitoring/ documentation, Engineer In-charge / Regional In-charge of safety at RHQ will be the nodal Officers for communication.

## **CHECK LIST FOR SEFETY PLAN**

S. N.	Details of Enclosure	Status of Submission of information/ documents	Remarks
1.	Annexure – 1A (SP)  Safe work procedure for each activity i.e. foundation works including civil works, erection, stringing (as applicable), testing & commissioning, disposal of materials at site / store etc. to be executed at site.	Yes/No	
2.	Annexure – 1B (SP)  Manpower deployment plan, activity wise foundation works including civil works, erection, stringing (as applicable), testing & commissioning, disposal of materials at site / store etc.	Yes/No	
3.	Annexure – 2 (SP)  List of Lifting Machines i.e. Crane, Hoist, Triffor, Chain Pulley Blocks etc. and Lifting Tools and Tackles i.e. D shackle, Pulleys, come along clamps, wire rope slings etc. and all types of ropes i.e. Wire ropes, Poly propylene Rope etc. used for lifting purposes along with test certificates.	Yes/No	
4.	<ul> <li>Annexure – 3 (SP)</li> <li>List of Personal Protective Equipment (PPE), activity wise including the following along with test certificate of each as applicable:</li> <li>1. Industrial Safety Helmet to all workmen at site. (EN 397 / IS 2925) with chin strap and back stay arrangement.</li> <li>2. Safety shoes without steel toe to all ground level workers and canvas shoes for workers working on tower.</li> <li>3. Rubber Gum Boot to workers working in rainy season / concreting job.</li> <li>4. Twin lanyard Full Body Safety harness with shock absorber and leg strap arrangement</li> </ul>	Yes/No	

S. N.	Details of Enclosure	Status	Remarks
		of Submission	
		of information/ documents	
	for all workers working at height for more than three meters. Safety Harness should be with attachments of light weight such as of aluminium alloy etc. and having a feature of automatic locking arrangement of snap hook and comply with EN 361 / IS 3521 standards.  5. Mobile fall arrestors for safety of workers during their ascending / descending from tower / on tower. EN 353 -2 (Guided type fall		
	arresters on a flexible anchorage line.) 6. Retractable type fall arrestor (EN360: 2002) for ascending / descending on suspension insulator string etc.		
	<ol> <li>Providing of good quality cotton hand gloves         / leather hand gloves for workers engaged in handling of tower parts or as per requirement at site.     </li> </ol>		
	8. Electrical Resistance hand gloves to workers for handling electrical equipment / Electrical connections. IS: 4770		
	<ol> <li>Dust masks to workers handling cement as per requirement.</li> <li>Face shield for welder and Grinders. IS: 1179 / IS: 2553</li> </ol>		
	11. Other PPEs, if any, as per requirement etc.		
5.	Annexure – 4 (SP)		
	List of Earthing Equipment / Earthing devices with Earthing lead conforming to IECs for earthing equipments are – (855, 1230, 1235 etc.) gang wise for stringing activity/as per requirement	Yes/No	
6.	Annexure – 5A (SP)  List of Qualified Safety Officer(s) alongwith their contact details	Yes/No	
7.	Annexure – 5B (SP)	Yes/No	
	Details of Explosive Operator (if required), Safety officer / Safety supervisor for every erection / stinging gang, any other person nominated for safety, list of personnel trained in First Aid as well as brief information about safety set up by the	1 69/140	

S. N.	Details of Enclosure	Status of Submission of information/ documents	Remarks
	Contractor alongwith copy of organisation of the Contractor in regard to safety		
8.	Annexure – 6 (SP) Copy of Safety Policy/ Safety Document of the Contractor's company	Yes/No	
9.	Annexure – 7 (SP)  'Emergency Preparedness Plan' for different incidences i.e. Fall from height, Electrocution, Sun Stroke, Collapse of pit, Collapse of Tower, Snake bite, Fire in camp / Store, Flood, Storm, Earthquake, Militancy etc. while carrying out different activities under execution i.e. foundation works including civil works, erection, stringing (as applicable), testing & commissioning, disposal of materials at site / store etc.	Yes/No	
10.	Annexure – 8 (SP)  Safety Audit Check Lists ( Formats to be enclosed)	Yes/No	
11.	Annexure – 9 (SP)  Copy of the module of Safety Training Programs on Safety, Health and Environment, safe execution of different activities of works for Contractor's own employees on regular basis and sub contractor employees.	Yes/No	
12.	Annexure – 10A (SP)  Information alongwith documentary evidences in regard to the Contractor's compliance to various statutory requirements including the following:		
(i)	Electricity Act 2003  [Name of Documentary evidence in support of compliance]	Yes/No	
(ii)	Factories Act 1948	Yes/No	

S. N.	Details of Enclosure	Status	Remarks
		of Submission of information/	
		documents	
	[Name of Documentary evidence in support of compliance]		
(iii)	Building & other construction workers (Regulation of Employment and Conditions of Services Act and Central Act 1996) and Welfare Cess Act 1996 with Rules.	Yes/No	
	[Name of Documentary evidence in support of compliance]		
(iv)	Workmen Compensation Act 1923 and Rules.	Yes/No	
	[Name of Documentary evidence in support of compliance]		
(v)	Public Insurance Liabilities Act 1991 and Rules.	Yes/No	
	[Name of Documentary evidence in support of compliance]		
(vi)	Indian Explosive Act 1948 and Rules.	Yes/No	
	[Name of Documentary evidence in support of compliance]		
(vii)	Indian Petroleum Act 1934 and Rules.	Yes/No	
	[Name of Documentary evidence in support of compliance]		
(viii)	License under the contract Labour (Regulation & Abolition) Act 1970 and Rules.	Yes/No	
	[Name of Documentary evidence in support of compliance]		
(ix)	Indian Electricity Rule 1956 and amendments if	Yes/No	

S. N.	Details of Enclosure	Status of Submission of information/ documents	Remarks
	any, from time to time.		
	[Name of Documentary evidence in support of compliance]		
(x)	The Environment (Protection) Act 1986 and Rules.	Yes/No	
	[Name of Documentary evidence in support of compliance]		
(xi)	Child Labour (Prohibition & Regulation) Act 1986.	Yes/No	
	[Name of Documentary evidence in support of compliance]		
(xii)	National Building Code of India 2005 (NBC 2005).	Yes/No	
	[Name of Documentary evidence in support of compliance]		
(xiii)	Indian standards for construction of Low/ Medium/ High/ Extra High Voltage Transmission Line	Yes/No	
	[Name of Documentary evidence in support of compliance]		
(iv)	Any other statutory requirement(s) [please specify]	Yes/No	
	[Name of Documentary evidence in support of compliance]		
13.	Annexure – 10B (SP)		
	Details of Insurance Policies alongwith documentary evidences taken by the Contractor for the insurance coverage against accident for all employees as below:		

S. N.	Details of Enclosure	Status of Submission of information/ documents	Remarks
(i)	Under Workmen Compensation Act 1923 and Rules.	Yes/No	
	[Name of Documentary evidence in support of insurance taken]		
(ii)	Public Insurance Liabilities Act 1991	Yes/No	
	[Name of Documentary evidence in support of insurance taken]		
(iii)	Any Other Insurance Policies	Yes/No	
	[Name of Documentary evidence in support of insurance taken]		

\_\_\_\_

# **EMPLOYER**

## CHECKLIST FOR INSPECTION OF TRANSMISSION/DISTRIBUTION LINES AND SUBSTATIONS

TRANSMISSION LINES			
NON-SHUT DOWN			MONTH DATE
		A. FOUNDATION	
A 1		Soil erosion/uneven settlement	
A 2		Any crack/damage to foundation	
A 3		ny crack/damage to retaining wall/revetment	
A 4		Missing/Damage/Earthwire/Strip	
A 5		Earth Cutting from vicinity of foundation	
		B. TOWER	
B 1		Damaged/Missing Member BWL	
	B 2	Damaged/Missing Member AWL	
В 3		Damaged/Missing nuts &bolts BWL	
	B 4	Damaged/Missing nuts &bolts AWL	
B 5		Danger plate missing	
B 6		Number plate missing	
В 7		nase plate missing	
B 8		Protective coating disappeared	
В 9		Step bolts missing	
B 10	Foreign material on Tower viz birds nest		
		C. HARDWARE FITTINGS & INSULATORS	
	C 1	Surface pollution	
	C 2	Unusual deflection of string	
	C 3	Flash over/Burning mark	
	C 4	No. of fitting damage	
	C 5	No. of disc damage	
		D. CONDUCTOR AND EARTHWIRE	
	D 1	Strands cut and open	
	D 2	Loose jumpers of conductor	
	D 3	Hanging earthwire	
	D 4	Dislocated/Loose VD of conductor	
	D 5	Missing VD of Conductor	
	D 6	Dislocated/Loose VD of earthwire	
	D 7	Missing VD of earthwire	
	D 8	Spacers Missing	
	D 9	Spacers Dislocated/Loose	
	D 10	Jumper/Hard Spacer missing	

D 11 Jumper/Hard spacer loose/dislocated D 12 Copper bonds missing D 13 Copper bonds dislocated  E. ELECTRICAL CLEARANCE  E 1 Details of trees causing/may cause problems E 2 Infringement in clearance of bottom conductors to ground E 3 Infringement in clearance of earthwire to conductor  E 4 Any new construction seen within the line E 5 Well blasting below the line Patrolling done by	IONTH DATE	
D 13 Copper bonds dislocated  E. ELECTRICAL CLEARANCE  E 1 Details of trees causing/may cause problems  E 2 Infringement in clearance of bottom conductors to ground  E 3 Infringement in clearance of earthwire to conductor  E 4 Any new construction seen within the line  E 5 Well blasting below the line		
E. ELECTRICAL CLEARANCE  E 1 Details of trees causing/may cause problems  E 2 Infringement in clearance of bottom conductors to ground  E 3 Infringement in clearance of earthwire to conductor  E 4 Any new construction seen within the line  E 5 Well blasting below the line		
E 1 Details of trees causing/may cause problems  E 2 Infringement in clearance of bottom conductors to ground  E 3 Infringement in clearance of earthwire to conductor  E 4 Any new construction seen within the line  E 5 Well blasting below the line		
E 2 Infringement in clearance of bottom conductors to ground E 3 Infringement in clearance of earthwire to conductor  E 4 Any new construction seen within the line  E 5 Well blasting below the line		
E 3 Infringement in clearance of earthwire to conductor  E 4 Any new construction seen within the line  E 5 Well blasting below the line		
E 4 Any new construction seen within the line E 5 Well blasting below the line		
E 5 Well blasting below the line		
5	Any new construction seen within the line	
Patrolling done by		
Signature		
Counter Signature by Line Section I/C		
1) Comments with signature of Line Section In-charge Date		

	SUB-STATION		
SL. NO	ACTIVITY	TEST RESULTS TO BE APPROVED BY	S/D PERIOD
1	AC PLANT		
1.1	AHU		
1.2	Compressors		
1.3	Condenser Unit		
1.4	Cooling Towers		
1.5	Electrical Motor		
1.6	LT Panels		
1.7	Water Treatment		
2	BATTERY SYSTEMS		
3	BUSBARS		
4	CAPACITANCE VOLTAGE TRANSFORMER		
5	CIRCUIT BREAKERS		
5.1	Air Blast CB		
5.2	CB Operation		
5.3	Control Cabinet		
5.4	Measurement		
5.5	SF <sub>6</sub> CB		

SUB-STATION			
SL. NO	ACTIVITY	TEST RESULTS TO BE APPROVED BY	S/D PERIOD
6	CURRENT TRANSFORMER		
7	DG SET		
8	FIRE PROTECTION		
8.1	Compressor		
8.2	Deluge System		
8.3	Diesel Engine		
8.4	Electrical Panel		
8.5	Fire Alarm System		
8.6	Fire Extinguish		
8.7	General		
8.8	Hydrant System		
8.9	Jockey Pump		
8.10	Motors		
8.11	Pumps		
8.12	Strainers		
9	ISOLATORS & E/S		
9.1	Earth Switch		
9.2	Main Contacts		
9.3	Marshalling Box		
9.4	Operating mech.		
10	LIGHTNING ARRESTORS		
11	CT SW. GEARS (ACDB)		
12	PLCC SYSTEM		
13	PROTECTION SYSTEMS		
14	SHUNT REACTORS		
15	TELEPHONE EXCHANGE		
16	WAVE TRAPS		

# TABLE OF CONTENT FOR INITIAL ENVIRONMENT ASSESSMENT REPORT (IEAR) FOR SUB PROJECT

**Section - I: Project Description:** Brief description of the background, objective of the project, resultant benefit and scope of the work

**Section – II: Base line data:** Description of the relevant physical, physiographical, and socioeconomic condition of the project area including description of natural resources base like forest resources or any other environment sensitive areas like National Park sanctuary etc. along with description of climatic condition, population and other demographic features of the project area.

**Section -III: Policy, Legal and Regulatory framework:** Description of the policy, Legal and Regulatory framework applicable to transmission project and the environmental requirement under which environment assessment has been carried out.

**Section – IV: DPN Approach for Route Selection:** Brief description of the environmental criteria for selection of route and sub-station(if applicable) description of alternative studies made for proposed route of transmission line including systematic analysis of different alternative studied with reference to particular environmental & social parameters like involvement of forest, protected areas, significant economic benefit associated with the project and without the project etc. and reason for selection of proposed route.

Section – V: Screening of potential Environmental impact, evaluation and mitigation measures: Description of the criteria for identification of potential impact due to project location, construction and operation on the environment (clearing of forest/vegetation) public health, landscape etc. its extent magnitude, duration and significance. The section will also list different measures like design modification, variation in alignment compensation etc. to either completely avoid or to mitigate such impact to the extent possible. Section also details out process of public consultation for the given project and peoples reaction/suggestion if any and a conclusion regarding further studies required for selected impacts if any.

**Section – VI: Monitoring and organization support structure:** Describing of the monitoring plan reporting pattern/frequency, cost estimate, external monitoring requirement/timing for potential environment & social issues with detailed Environment Management Plan (EMP) and proposed organization support structure for the same including training needs if so felt. Enclosures:

- 1) Original Topo map (SOI) with alternative route marked
- 2) Public Consultation details like list of participants, photos etc.
- 3) Any other supporting documents.

# TABLE OF CONTENT FOR COMPENSATION PLAN FOR TEMPORARY DAMAGES (CPTD) FOR SUB PROJECT

**Section - I: Project Description:** Brief description of the background, benefits of the project, objective of compensation plan.

**Section – II: Project Impacts :** Minimization of impacts, description of alternative studies made for proposed route of transmission line including systematic analysis of different alternative studied with reference to particular environmental & social parameters like involvement of forest, protected areas, significant economic benefit associated with the project and without the project etc. and reason for selection of proposed route, analysis of impacts

Section – III: Socio-economic and Environmental Analysis for CPTD: Description of the physical, physiographical, socio-economic condition of the project area including other demographic features of the project area, Preliminary Social assessment, Impact due to project location and design and Critical social review criteria

**Section -IV: Compensation Framework:** Description of compensation plan, Procedure for tree/crops/land compensation.

**Section – V: Stakeholders Participation & Compensation:** Public Consultation during Preliminary Survey and peoples reaction/suggestion if any, Plan for further consultation during implementation

**Section – VI: Institutional Arrangements for Implementation and Monitoring:** Describing the implementation schedule, Grievances Redressal Mechanism, Disclosure, Evaluation and monitoring plan. Budget provision for compensation

# TABLE OF CONTENT FOR FINAL ENVIRONMENT ASSESSMENT REPORT (FEAR) FOR TRANSMISSION AND DISTRIBUTION PROJECT

**Section - I: Project Description:** Brief description of the background, objective of the project, resultant benefit and scope of the work

**Section** – **II: Base line data:** Description of the relevant physical, physiographical, and socioeconomic condition of the project area including description of natural resources base like forest resources or any other environment sensitive areas like National Park sanctuary etc. along with description of climatic condition, population and other demographic features of the project area.

**Section -III: Policy, Legal and Regulatory framework:** Description of the policy, Legal and Regulatory framework applicable to transmission project and the environmental requirement under which environment assessment has been carried out.

Section – IV: Major Features of Final Route & Environment Impact: Brief description of the environmental criteria for selection of route and major features of final route alignment, details of forest involvement including number of trees and species of the trees likely to be effected. The details of forest clearance and environmental impact matrix describing in brief the extent of impact of transmission line.

Section – V: Potential Environmental Impact, Evaluation and its Management: Description of the measures adopted and under implementation for identified impact due to project location, design, construction, O&M details of public consultation and its documentation, details of contractual conditions regarding safeguard issues under scope of contract for compliance and conclusion listing the category of the project based on the impact and analysis.

**Section – VI: Monitoring and Organization Support Structure:** Description of the monitoring plan, reporting pattern/frequency, external monitoring requirement/timing for potential environment & social issues with compliance status of Environment Management Plan (EMP) and organization support structure.

### **Enclosures:**

- 1) Original Topo / GIS map with Final route marked
- 2) Public Consultation details like list of participants, photos etc.
- 3) Copy of Forest proposal and Compensatory Afforstation plan.
- 4) Forest approval letters
- 5) Tree, crop & tower footing compensation details
- 6) Contract conditions regarding safeguard issues.
- 7) Budget/Expenditure
- 8) Compliance details of safety checklist/measures

### **DPN's Public Consultation Process**

Public consultation forms an integral part of DPN's project cycle, and will be carried out in local language for wider/better understanding. The process of consultation and its documentation shall be as follows:

### TRANSMISSION LINES

- When planning a transmission line, public consultation is used as an integral tool for screening, assessment and finalisation of route alignment. During initial screening and walkover survey, DPN's staffs meet the public in the route of proposed transmission line. Observations and problems arising from these discussions are given due consideration while finalising the route.
- 2. During the survey for tower spotting, DPN's site officials meet the public i.e. people coming in the route of the line. This enables DPN to gauge public opinion. At the time of construction, every individual on whose land a tower is to be erected is met with. People coming in the way of the ROW are consulted and their views and suggestions are incorporated thus allowing for public participation.
- 3. During construction DPN pays the compensation for any damages to each land owner and obtains their final acknowledgement.
- 4. During maintenance, DPN consults the individual landowners, obtains their approval and pays compensation for any damage to property.

### **Substations:**

- 1. DPN identifies locations of the substation. If it is private/panchayat land DPN shall request GoN for acquisition for their purpose after selecting suitable one as per RFCTLARRA, 2013. Preliminary Social Assessment shall be done by DPN as per funding agency requirement and public views shall be recorded too, till this point.
- 2. Further processing shall be done by concerned dept. of GoN as per RFCTLARRA, 2013and after acquisition GoN will give possession to DPN.

In order to further streamline the consultation process for transmission/distribution line and to facilitate documentation of the same, the followings aspects may be shared during public discussion:

> complete project plan (i.e. its route and terminating point and substations, if any, in between

- design standards in relation to approved international standards;
- > health impacts in relation to EMF;
- > measures taken to avoid public utilities such as school, hospitals, etc.;
- ➤ other impacts associated with TL/DL and DPN's approach to minimising and solving them;

DPN shall practise to use one or more of the following consultation techniques at various stages. These include:

- (1) Public meetings: DPN will hold public meetings during its EAMP process at appropriate locations along the length of the transmission line. Public meetings will include one to one meetings with land owners during transmission tower spotting. Larger group meetings will be organised at strategic distances along the length of the transmission line. These will consist of all or at least most of the people to be directly affected by the concerned project and their local Gram Panchayat leaders.
- (2) Informal small group meetings: Informal small group meetings will be conducted during walkover survey to find out local environmental and social issues along the proposed transmission line route. These meetings will be conducted by Site staff at appropriate intervals.
- (3) Information brochures and Pamphlets: DPN will make available information and project specific details to the public through Information brochures and Pamphlets. These brochures and pamphlets will contain information on: the overall project plan; design and construction standards; prudent deviations from design standards from transmission towers near schools, hospitals, human habitation; potential impacts and generic mitigation measures; resettlement and rehabilitation; and, compensation.
- (4) Operating field offices: Information regarding the proposed transmission line can be accessed by the public from operating field offices. Information will be provided through brochures and pamphlets and any further queries will be responded by DPN's staff.
- (5) Local planning visits and site visits: DPN staff will visit field sites. During this time informal contacts will be established with the local people. Reactions of the public to the project will be informally gauged.
- (6) Response to public Enquires: Circle office will respond to public enquiries by post or through notices in local news papers.
- (7) **Press release inviting comments:** DPN will publish details of proposed transmission routes in two local newspapers. Public will be invited to comment in writing or by meeting concerned DPN officials within a specified period. DPN will then incorporate relevant objections and suggestions.

- (8) **Project coordination committees:** DPN will set up grievance redressal committees to address the complaints and objections that PAP's may have regarding the project, its impacts or mitigation measures.
- (9) Ombudsman or representative: For building a consensus on the project its impacts and mitigation measures, the PAPs will be encouraged to elect or appoint a trusted ombudsman or representative.
- (10) Public Displays: DPN will show their model projects to public/small representative groups.

### **DOCUMENTATION**

The proceedings of the above consultation shall be documented. Details recorded will include date of the meeting, venue, number and possibly the names of the people attended, issues discussed and the outcome of the meeting.

The manager at Circle office/site will apply combinations of the appropriate techniques at various activities of a project depending upon the field conditions as shown below:

Milestones	Process	Techniques
1. Environmental & social screening & scoping for TL/DL	<ul> <li>Screen &amp;scope TL/DLs from an environmental and social perspective</li> <li>spot verification</li> </ul>	Informal small group meetings, local planning visits and site visits
2. Environmental & social screening & scoping for SS	<ul> <li>Screen &amp;scope SS from an environmental and social perspective</li> <li>spot verification</li> </ul>	Informal small group meetings, Local planning visits and site visits
3. EAMP	<ul> <li>TL/DLs &amp; SS</li> <li>undertake environmental review and formulate appropriate management measures</li> </ul>	Public meetings, Press release inviting comments
4. CPTD	<ul> <li>TL</li> <li>negotiate compensation packages with revenue authorities and Affected person (APs)</li> <li>finalise and document compensation and other management measures</li> </ul>	Informal small group meetings, local planning visits and site visits, Response to public enquiries
5. Execution of Environmental management works	<ul> <li>Execute environmental management works</li> <li>Appropriate clearance for Transmission line ROW, etc.</li> <li>compensatory afforestation</li> </ul>	Information brochures and pamphlets, Operating field offices, Response to public enquiries

Milestones	Process	Techniques
6. Execution of Social management works	<ul> <li>TL</li> <li>pay compensation as agreed and documented in CPTD and execute other measures</li> </ul>	Information brochures and pamphlets, Operating field offices, Response to public enquiries
	<ul> <li>SS</li> <li>deposit compensation and take possession of land</li> </ul>	Information brochures and pamphlets, Operating field offices, Response to public enquiries
7. Environmental and Social monitoring	<ul> <li>Monitor EAMP measures</li> <li>maintenance of ROW</li> <li>progress on compensatory afforestation</li> </ul>	Information brochures and pamphlets, Operating field offices, Response to public enquiries
	<ul> <li>Monitor CPTD measures</li> <li>appropriate compensation and other measures during maintenance of towers and lines</li> </ul>	Informal small group meetings